NPS Form 20-900 (Oct. 1990)

United States Department of the Interior National Park Service

National Register of Historic Places Registration Form

this form is for use in nominating or requesting determinations for individual properties and districts. See Instructions in How to Complete the Nationa Register of Historic Places Registration Form (National Register Bulletin 16A). Complete each item by marking "x" in the appropriate box or by entering the information requested. If an item does not apply to the property being nominated, enter "N/A" for "not applicable". For functions, architectural classification, materials, and areas of significance, enter only categories and subcategories from the Instructions. Place additional entries and narrative items on continuation sheetins (NPS Form 10-900a). Use a typewriter, word processor, or computer, to complete all items.

outh, Campbell to west	☐ Not for Publication
	vicinity
Pima Code	19 Zip Code 85716 & 85719
	ot meet the National Register criteria. I
•	Date
See continuation sheet for additional co	omments).
	Date
Signature of the Keeper	Date of Action
	Code Code

Property Name			County, State
Blenman-Elm Historic District		•	Pima Arizona
5. Classification			
Ownership of Property (check as many boxes as apply)	Category of Property (check only one box)	Number of Resources with (Do not include previously listed res	
 ✓ private ✓ public-local □ public-state □ public-Federal Name of related multiple p	□ building(s) ☑ district □ site □ structure □ object	Contributing Non-co	ontributing 395 buildings 22 sites 0 structures 0 objects 417 total
(Enter "N/A" if property is not part of	,	listing in the National Regi	
N/A		N/A	The second secon
6. Function or Use			
Historic Functions (Enter categories from instructions)		Current Functions (Enter categories from instructions)	
Residence, Commercial Sto	re, School, Church	Residence, office, Not in use Store, School, Church	e/Vacant, Commercial
7. Description			
Architectural Classificatio Nat'l. Folk, Sonoran, Territo Colonial, Bungalow, Tudor, Revival, Transitional Ranch Transitional Ranch, Art Mod Contemporary	rial, Hipped Box, Spanish Pueblo Revival, Colonial , Early Ranch, Ranch,	Materials (Enter categories from instructions) Foundation: Concrete Walls: Brick, wood frame Roof: Wood shingles, asp	
		Other-materials sheathing wood sidir	of stucco, exposed brick,

Narrative Description
(Describe the historic and current condition of the property on one or more continuation sheets)

	ty Name an-Elm Historic District	
8. Sta	tement of Significance	
(Mark "	cable National Register Criteria x" in one or more boxes for the criteria qualifying the y for National Register listing)	Areas of Significance (Enter categories from instructions)
⊘ A	Property is associated with events that have made a significant contribution to the broad patterns of our history.	Community Planning and Development, Architectural styles
□В	Property is associated with the lives of persons significant in our past.	Period of Significance 1903 - 1952
⊘ C	Property embodies the distinctive characteristics of a type, period, or method of construction or represents the work of a master, or possesses high artistic values, or represents a significant and distinguishable entity whose components lack individual distinction.	Significant Dates 1903 - Olsen's Addition Platted, 1926 - Blenman-Elm Platted, 1934 - New Deal Acres Platted
□ D	Property has yielded, or is likely to yield, information important to prehistory or history.	Signifcant Person (Complete if CriterionB is marked above) N/A
	ria Considerations 'x" in all the boxes that apply)	
□ A	owned by a religious institution or used for religiious purposes.	Cultural Affiliation
□ B □ C □ D	removed from its original location. a birthplace or a grave. a cemetery.	N/A Architect/Builder
□ E □ F □ G	a reconstructed building, object, or structure. a commemorative property. less than 50 years of age or achieved	J.T. Joesler (many homes)
(Explai	significance within the past 50 years. ative Statement of Significance in the significance of the property on one or more continuation shee	
9. Ma	ajor Bibliographical References	
	ography he books, articles, and other sources used in preparing this form on one	e or more continuation she
Previ	ious documentation on file (NPS):	Primary location of Additional Data:
pre	eliminary determination of individual listing	State Historic Preservation office
_ `	6 CFR 67) has been requested	Other State Agency
	eviously listed in the National Register	Federal Agency
	eviously determined eligible by the National Register	Local Government
de	signated a National Historic Landmark	☐ University
red	corded by Historic American Buildings Survey	Other
HA	BS #:	Name of Repository:
	corded by Historic American Engineering Record	
LIA	CD #.	

Property Name Blenman-Elm Histor	ic District	:				County, State Pima Ariz	ona
10. Geographic					•	James Police	
Acreage of Prop				-			473
Acreage of Prop	erty.						4/3
UTM Reference		antinuation about					
(Place additional UI	M References on a co Easting	Northing	-	<u>Zone</u>	Easting	Northing	
							-
A 12		3568160	C	12	506900	3566590	<u>):</u> -
B 12	506900	3568160	D	12	505320	3566590	1
Verbal Bounda		on a continuation sheet)					
(Describe the bound	anes of the property c	on a continuation sheety					
Verbal Bounda (Explain why the bo		d on a continuation sheet)					
11. Form Prepa	ared By						
Name/title: Do	n W. Ryden, AIA,	Debora M. Parmiter, RA	, Doug Kup	el, Ph.D.			
Organization:	Ryden Architects				Date Prepared	7/2	25/2002
Street and Num		Dowell Rd.			Date Prepared Telephone (60)		25/2002
		Dowell Rd.			-		25/2002
Street and Num	ber: 902 W. Mo Phoenix, AZ 850	Dowell Rd.			-		25/2002
Street and Num City or Town: Additional Doo	ber: 902 W. Mo Phoenix, AZ 850	Dowell Rd.			-		25/2002
Street and Num City or Town: Additional Doo	Phoenix, AZ 850 cumentation g items with the complete	Dowell Rd.			-		25/2002
Street and Num City or Town: Additional Doo Submit the following Continuation S Maps A USGS map (7	Phoenix, AZ 850 cumentation g items with the completion Sheets	Dowell Rd.		s resources.	-		25/2002
Street and Num City or Town: Additional Doo Submit the following Continuation S Maps A USGS map (7 A sketch map for	Phoenix, AZ 850 cumentation g items with the comple sheets 7.5 or 15 minute series or historic districts and	cDowell Rd. 007 leted form:		s resources.	-		25/2002
Street and Num City or Town: Additional Doo Submit the following Continuation S Maps A USGS map (7 A sketch map for Photographs Representative	Phoenix, AZ 850 cumentation g items with the comple Sheets 7.5 or 15 minute series or historic districts and	eted form: indicating the property's local properties having large acreas	ge or numerous		-		25/2002
Street and Num City or Town: Additional Doo Submit the following Continuation S Maps A USGS map (7 A sketch map for Photographs Representative	Phoenix, AZ 850 Cumentation g items with the complete Sheets 7.5 or 15 minute series or historic districts and black and white photo ns (Check with the	eted form: indicating the property's local properties having large acreas	ge or numerous		-		25/2002
Street and Num City or Town: Additional Doo Submit the following Continuation S Maps A USGS map (7 A sketch map for Photographs Representative Additional item	Phoenix, AZ 850 Cumentation g items with the complete Sheets 7.5 or 15 minute series or historic districts and black and white photo ns (Check with the	eted form: indicating the property's local properties having large acreas graphs of the property. see SHPO or FHPO for ar	ge or numerous		-		25/2002
Street and Num City or Town: Additional Doo Submit the following Continuation S Maps A USGS map (7 A sketch map for Photographs Representative Additional item	Phoenix, AZ 850 Cumentation g items with the complete Sheets 7.5 or 15 minute series or historic districts and black and white photo ons (Check with the	eted form: indicating the property's local properties having large acreas graphs of the property. see SHPO or FHPO for ar	ge or numerous		-		25/2002
Street and Num City or Town: Additional Doo Submit the following Continuation S Maps A USGS map (7 A sketch map for Photographs Representative Additional item Property Owner (Complete this item	Phoenix, AZ 850 Cumentation g items with the complete Sheets 7.5 or 15 minute series or historic districts and black and white photoms (Check with the complete of the comple	eted form: indicating the property's local properties having large acreas graphs of the property. see SHPO or FHPO for ar	ge or numerous		-		25/2002

United States Department of the Interior

National Park Service

National Register of Historic Places Continuation Sheet

Section Number 7 Page 1

BLENMAN-ELM HISTORIC DISTRICT Tucson, Pima, AZ

SUMMARY

The proposed Blenman-Elm Historic District is significant architecturally as Tucson's vanguard neighborhood for Ranch Style houses.

Although land speculators conceived and replatted the subdivision layout in the first half of the twentieth century with a vision of bungalows and revival style cottages, its actual housing development from the late-1930s through mid-1950s made it one of Tucson's earliest Ranch Style residential neighborhoods.

Survey Research Statistics

The area surveyed to date (November 2000) includes 1309 properties; 913 of which are determined as contributing (70%) and 396 of which are non-contributing (30%). There are still about 154 properties yet to be surveyed. Thus the total count of properties within the full survey area will likely be 1463.

Architectural Styles

Although the Blenman-Elm Neighborhood contains examples of 17 different popular twentieth century styles and sub-styles, it is the Ranch Style era houses with Spanish eclectic influences which characterize its architecture. 616 contributing houses (64%) comprise the Ranch Style-era dwellings which include the following sub-styles: Early Ranch, Ranch, Spanish Colonial Ranch, Territorial, and Contemporary. Other earlier period revival styles are well represented in the neighborhood and are closely related to the region's Hispanic origins. There are the Pueblo Revival style with 92 examples and Spanish Colonial Revival with 37. And yet another early twentieth century style, second in popularity here only to the Ranch Style, are the 133 Southwest Style houses which are amalgamations of many Spanish eclectic features. All together the 848 Ranch Style and Spanish Eclectic houses represent over 88% of the survey area's inventory and characterize its architectural image.

Development Chronology

Lying far outside the original townsite and slowed by the Great Depression, the development of the Blenman-Elm Neighborhood got off to a slow start in the first thirty-five years of the twentieth century with only a total of 104 buildings having been completed on the approximately 1309 parcels ultimately available. Home construction began in earnest with FHA financing of inexpensive Ranch houses between 1936 and 1940 with 245 housing starts, continued at about the same rate between 1940 and 1955, reaching a peak of activity in 1955 with 1055 starts, and declined abruptly thereafter when the subdivision approached in-fill with about 203 parcels left to develop.

Period	Project starts	Total buildings to date
1900-1910	3	3
1920-1925	16	19
1926-1930	64	83
1931-1935	21	104
1936-1940	245	349

DI ENIMANI EL MALUOTODIO DIOTOJOT

United States Department of the Interior

National Park Service

National Register of Historic Places Continuation Sheet

Section Number7 Page 2		Tucson, Pima, AZ		
1941-1945	225	574		
1946-1950	283	857		
1951-1955	198	1055		
post-1955	203	1258		
	28 circa 23 vacant			

Development Patterns

The general sweep of construction in the Blenman-Elm neighborhood through the era of development from 1903 to 1955 began in the southwest portion (1903 Olsen's Addition) and moved eastward (1926 Blenman Addition) and then northward (1934 New Deal Acres and 1939 Blenman Annex). The pattern of development generally follows the successive opening of subdivisions and the sale of residential parcels.

Olsen's Addition developed at a very slow rate. Only a handful of houses were constructed in Olsen's Addition between 1903 and 1919. Today this portion of the neighborhood contains a scattering of buildings from every decade of development. The ages of the houses in Olsen's Addition imply that lots and blocks may have been held by speculators until purchased and developed by individual homeowners.

Construction in the Blenman Addition appears to have begun in about 1936 and remained very active through 1945. Homebuilding evidently in this 1926 subdivision appears to have been deferred until affordable home loans became available from the Federal Housing Administration. The remaining scattered vacant parcels were then developed between 1946 and 1950 (about 44 lots) and between 1950 and 1955 (about 26 lots).

New Deal Acres was subdivided in 1934, probably in response to FHA home loans. However, it appears that little housing was built here until the decade after World War II. The majority of the houses was constructed between 1946 and 1955.

It is interesting to note that Blenman Annex, subdivided in 1939, contains nearly an equal number of houses from the late depression recovery and war years (1939 to 1945) as from after the war (1946 to 1955).

DESCRIPTION

Location

The Blenman-Elm residential neighborhood (circa 1936-1954) is located in Tucson, Arizona, sixty-five miles north of the Mexican border, in the broad Santa Cruz River Valley of southern Arizona's Sonoran desert. At 2,400 feet above sea level, the city is surrounded by four mountain ranges. The Blenman-Elm neighborhood is located in central Tucson, immediately northeast from the University of Arizona campus. Along with the Catalina Vista neighborhood of large custom homes (circa 1940-1960), Blenman-Elm lies within a section

National Register of Historic Places Continuation Sheet

Section Number 7 Page 3

BLENMAN-ELM HISTORIC DISTRICT Tucson, Pima, AZ

bounded by Grant Road on the north, Speedway Boulevard on the south, Campbell Avenue on the west and Country Club Road on the east. East-west-running Elm Street and north-south-running Tucson Boulevard divide the section into four quarter-sections. Catalina Vista occupies the northwest quarter-section of this section with Blenman-Elm filling the other three quarter-sections. Within the Blenman-Elm neighborhood stands prestigious Arizona Inn, an individually-listed National Register property. This significant period revival style resort hotel from the 1920s predates most of the development of the Blenman-Elm and Catalina Vista neighborhoods whose sites were still virgin desert at the time of the hotel's opening.

Streetscape

The L-shaped Blenman-Elm neighborhood is currently composed of four subdivisions: Olsen's Addition (1903); Blenman Addition (1926); New Deal Acres (1934); and Blenman Annex (1939). The streets and blocks were laid out in a rectangular grid with most parcel frontages facing north or south. Thus, traveling east and west one experiences a series of short blocks comprised of six to ten parcels. Traveling north and south one passes along the sides of the corner houses. Very few houses face east or west.

Eleven east-west streets crossing the interior of the neighborhood are intersected by eleven north-south streets. The Blenman-Elm neighborhood was laid out with alleys primarily in the southwest and southeast quadrants. A few alleys exist in the northeast quadrant. Where alleys exist, they are primarily chip sealed. Overhead power lines on wooden poles pass through utility easements at the common rear property lines of parcels where alleys usually are found. The public rights-of-way are fully improved with asphalt-paved streets, concrete curbs and some sidewalks.

Residential Properties

Most of the residences are single-story, box-like houses set at the front and center of their narrow, rectangular lots with a single carport at the side or a detached garage in the backyard. Each house presents its primary facade parallel to the narrow street frontage whether on a corner or interior lot. A shallow front yard of desert landscaping with no grass provides the setting and separation between the street and house. Occasionally the Southwestern Style houses will have original low walls tightly surrounding the front porch and terrace. Since about 1990 numerous homeowners along the busy arterial streets have erected six-foot-high walls as a privacy and noise buffer. (Unlike in other cities, the Tucson zoning ordinance allows such walls.) These visually intrusive walls have drastically altered the open space shared by adjacent front yards and obscured the facades of the historic houses. Although the original house facades may be intact behind them, the high front yard walls make those properties ineligible for listing as properties contributing to the historic district because of the architectural interruption of the streetscape.

Other Properties

While the vast majority of the historic structures in the Blenman-Elm neighborhood are single-family residences and a few small garden apartments, there exist several other non-residential building types which supported the local residents and the community as a whole. Notable as the educational and social center of the neighborhood

United States Department of the Interior

National Park Service

National Register of Historic Places Continuation Sheet

Section Number ___7_ Page 4

BLENMAN-ELM HISTORIC DISTRICT Tucson, Pima, AZ

is the Blenman Elementary School (BE39-01). A spiritual and parochial educational center is the Saints Peter and Paul Roman Catholic Church (BE48-1) and Elementary School (BE49-1). Of particular architectural interest as an innovative post-war building type are the Ranch Style garden medical suites (BE33-1a through -1h) built between 1950 and 1953. Of great importance to Tucson's role as a world-famous tourist destination was (and still is) The Arizona Inn, a previously listed National Register property. Along Grant Road are several post-WWII commercial buildings.

Architectural Styles

Vernacular Building Traditions

National Folk (1869-1955 nationally)

- Anglo folk culture; style-less houses of simple massing and pitched roofs

Sonoran (1790-1848) [not found within Blenman-Elm]

- Mexican folk culture; flat-roofed adobe with brick coping at parapets, based on an urban row house of Sonora, Mexico; examples found in the Tucson barrio

Transformed Sonoran (1848-1880) [not found within Blenman-Elm]

- Influence of Anglo culture on Mexican folk culture; same as the Sonoran but with a light-weight Anglo hipped roof added to an originally flat-roofed adobe; examples found in the Tucson barrio

Anglo Territorial (1848-1880) [not found within Blenman-Elm]

- Influence of Mexican folk culture on Anglo culture; same plan and light-weight roof as Eastern architecture but constructed with adobe walls; examples found in the Tucson barrio and at Fort Lowell

The Victorian Era (1885-1905)

Hipped Box

The Bungalow Era (1905-1925)

Classical Bungalow

The Period Revival Era (1915-1940)

Tudor Revival American Colonial Revival Spanish Colonial Revival Pueblo Revival Southwest Style NPS Form 10-900-a (8-86)

OMB Approval No. 1024-0018

United States Department of the Interior National Park Service

National Register of Historic Places Continuation Sheet

Section Number ___7_ Page 5

BLENMAN-ELM HISTORIC DISTRICT Tucson, Pima, AZ

The Modern Era (1910-1945)
Art Moderne
Pueblo Deco

The Ranch Era (1935-1960)

Transitional Ranch

Early Ranch

Spanish Colonial Ranch

Territorial Ranch - 1936 through 1950

flat-roofed, exposed brick coping or cornice, stepped-in parapet, no detail

Exposed or painted or mortar-washed red brick or exposed or mortar-washed burnt adobe Steel casement windows, vertical or square openings, sometimes corner windows

Contemporary

Commercial Buildings

Commercial Box

The Territorial Ranch Sub-Style

Whereas numerous architectural styles are represented within the Blenman-Elm neighborhood which reflect its 55-year historic period of development, it is the Ranch Style house and several of its sub-styles which characterizes the district. In fact, the Blenman-Elm district is Tucson's vanguard neighborhood for the local popularization of the Ranch Style house. It was here in the late 1930s that the earliest concentration of Ranch Style homes were built in Tucson signaling a departure from the generally popular Spanish Eclectic period revival styles of the 1920s. But with such a strong Hispanic cultural influence equaled in only a few other Arizona towns, Tucson's architects and builders continued to weave unique local vernacular building characteristics into the nationally popular Ranch Style house.

Unlike Phoenix and Yuma, Tucson and Florence have retained a good representation of the Sonoran tradition of vernacular adobe houses. Being originally constructed by people continuing in their uninterrupted cultural tradition of adobe construction, the Hispanic buildings of Tucson and Florence could be considered as "Sonoran Survival" rather than Sonoran Revival. It is the imitation of the original architecture by twentieth-century architects that gives rise to the term of period revival.

The Spanish Colonial and Sonoran Revival styles are eclectic reinterpretations of the historic architecture of Spain and Mexico. Both styles are recognized for their smooth stucco walls, arches, and elaborate wrought-iron ornamentation. They differ greatly in the shape of the roof. Spanish Colonial roofs typically are low-pitched with clay tiles and shallow overhangs. By contrast, the Sonoran Revival style roofs are flat with parapets capped with a brick coping or decorative cornice. Rain spouts called *canales* pierce the parapet walls to allow

National Register of Historic Places Continuation Sheet

Section Number ____7__ Page 6

BLENMAN-ELM HISTORIC DISTRICT Tucson, Pima, AZ

rain water to leave the roof. The Sonoran Revival style is based upon the simple urban row house facades of colonial towns in Sonora, Mexico, while the Spanish Colonial Revival style relates to free-standing haciendas and churches.

The Hispanic-built Sonoran Style adobe row houses in Tucson's barrio and the American army-built structures of Fort Lowell (1866-1890) served as the inspiration for a unique local variation of the nationally popular Ranch Style house. The local sub-style, which we call **Territorial Ranch**, differs from the Early Ranch Style houses primarily because the roofs are flat with parapets rather than pitched with shingles. Furthermore, where Early Ranch house exterior walls typically were of painted common brick, the Territorial Ranch houses tended to use exposed or mortar-washed common brick, exposed or mortar-washed burnt adobe, or stuccoed brick or adobe. It appears that in Tucson, more than in Phoenix, designers and homeowners preferred the richer textures and earthy colors afforded by the exposed natural masonry than by the painted common bricks. An additional benefit of exposed natural masonry over paint is that maintenance time and cost is considerably less.

Few, if any, examples of the Territorial Ranch style house have been identified in the contemporaneous residential historic districts of Phoenix, leading to the conclusion that the Territorial Ranch sub-style is a unique Tucson variant of the nationally popular Ranch Style. The blending of the typical Ranch Style characteristics of plan layout, massing, painted brick walls, and steel casement windows with the special Sonoran Revival Style flat roofs and wall treatments define the "Tucson twist" to the Ranch Style. The use of the Sonoran flat roof with parapets is what primarily distinguishes the Territorial Ranch house from the pitched-roofed Early Ranch house.

It is in the Blenman-Elm neighborhood where this Territorial Ranch sub-style of residential architecture may have first appeared in 1936 with the Bernice Kagan House (BE73-15) at 1202 North Norris Avenue. It is significant in national style chronology to note that the Kagan House was built only one year after the generally accepted date of the national publication of the Ranch Style house by California architect Cliff May. In Tucson, the Kagan House quickly bridged the time gap between Spanish Eclectic period revival houses and the subsequent Ranch Style houses.

The integration of local vernacular characteristics into high style architectural designs can be seen in the work of Tucson's many architects and builders. Tucson's premier architect between 1928 and 1956, Josias Thomas Joesler, designed many of the houses in the Blenman-Elm neighborhood. His architectural ideas influenced many other architects, house designers and builders. As a world traveler and master of nationally popular eclectic styles, Joesler was attuned to both the high style and vernacular architecture of Spain and of the Latin American countries. He understood the context in which Tucson's barrio row houses were created. He borrowed from the architectural heritage of the Hispanic culture to develop a local flavor to nationally popular high styles. This cultural inspiration can be readily seen in the Broadway Village Shopping Center where, in 1939, Joesler blended Spanish Colonial architectural forms with rustic mortar-washed bricks to give the walls a feeling of antiquity. These same characteristics of natural materials, color, and texture are found in many of the

NPS Form 10-900-a (8-86)

United States Department of the Interior National Park Service

National Register of Historic Places Continuation Sheet

		_			
Section	Number	7	P	age	7
	I TUITIDO	•		490	,

BLENMAN-ELM HISTORIC DISTRICT Tucson, Pima, AZ

Territorial Ranch houses of the Blenman-Elm neighborhood. Smooth stucco with natural brick copings are also quite common allusions to the Sonoran Revival precedent.

Josias Joesler was born in Zurich, Switzerland and educated throughout Europe. He traveled extensively through Europe, North Africa, and South and Central America. In 1926 he and his wife, Natividad Lorenzo Joesler of Spain, moved to Los Angeles. While in California the Joeslers were introduced to Helen and John Murphey, an ambitious developer/contractor from Tucson. Murphey found in Joesler the talents needed for developing innovative, eclectic architectural designs. From 1928 to 1932, and from 1936 to 1941, the Murpheys and Joeslers collaborated on a broad range of building types including residences, commercial buildings, university buildings, and churches. Many of Joesler's earliest residential designs have been identified in the Blenman-Elm neighborhood. This collection of houses may be the largest cluster of Joesler-designed homes in mid-town Tucson. These modest homes foreshadowed the larger, up-scale houses he designed as custom homes in the adjacent Catalina Vista neighborhood and in the suburban Catalina Foothills Estates and the eastside Country Club Estates.

Joesler-designed Houses in the Blenman-Elm Neighborhod

BE30-01	1640 N. Campbell Ave.	1937 - 1926
BE30-02	1916 E. Elm St.	1935 - 1934
BE30-10	1903 E. Lee St.	1933
BE47-08	2045 E. Adams St.	1937 . 1951
BE47-09	2041 E. Adams St.	19?? - 1935
BE70-04	2040 E. Drachman St.	1937
BE72-09	1222 N. Campbell Ave.	1950
BE90-02	2416 E. Helen St.	1928 ·
BE90-03	2422 E. Helen St.	1928
BE90-04	2428 E. Helen St.	1928
BE90-06	1137 N. Tucson Blvd.	1928
BE90-13	1130 N. Norton Ave.	1928∙
BE90-14	1136 N. Norton Ave.	1928
BE91-04*	2322 E. Helen St.	1927
BE91-05*	2328 E. Helen St.	1927 - 1924
BE91-06*0	2334 E. Helen St.	1927
BE91-16#	1134 N. Wilson Ave.	1928. Mar
BE92-09	2231 E. Speedway Blvd.	1933. ique
BE92-10	2223 E. Speedway Blvd.	1933.1920
BE95-05	1946 E. Helen St.	1943
BE95-06	1948 E. Helen St.	1951

^{*} These homes were the first to be designed by Joesler in Tucson.

National Register of Historic Places Continuation Sheet

Section Number ___7_ Page 8

BLENMAN-ELM HISTORIC DISTRICT Tucson, Pima, AZ

INTEGRITY

The Blenman-Elm neighborhood is a visually cohesive residential area, densely and almost completely developed, with a historic streetscape appearance with few altered or modern buildings. The pattern of house placement on lots is very consistent with the building setbacks regulating the rhythm of the structures within each block. The mature landscape of the neighborhood is fairly typical of Tucson residential neighborhoods as a mixture of native desert plants and trees with imported low-water-using plants and palm trees.

Through a process of *reconnaissance* level evaluation, 913 buildings (approximately 70 percent) of all 1309 structures in the full survey area have been preliminarily identified as contributors to the potential historic district. This number could change slightly upon completion of the *comprehensive* survey of the area.

Association/Age

The contributing properties in the Blenman-Elm neighborhood are associated with two important local contexts:

- 1. Community Growth and Development of Tucson, 1900-1955, and
- 2. Residential Architecture in Tucson, 1903-1955

The neighborhood's era of significance spans from 1900 to 1955. It begins in 1900 with the construction of the house at 1208 N. Plummer (BE75-14) in what would become Olsen's Addition in 1903, the earliest existing subdivision in the survey area. The era ends in 1955 which reflects the customary 50-year cut-off date for defining the start of the modern era. As of 1955 only about 15 percent of the neighborhood (203 parcels) remained vacant and undeveloped.

Location

District remains intact except around the edges and a few holes in the middle. This large neighborhood of nearly 1,500 single-family houses has suffered encroachment of modern commercial redevelopment along Speedway Boulevard and Grant Road. Houses along these busy street frontages have either been remodeled for commercial uses or have been demolished and replaced by modern buildings. Within the survey area a scattering of modern-era buildings have in-filled vacant lots or replaced demolished historic structures. The scale and visual character of most of the in-fill buildings does not seem visually intrusive to the surrounding historic houses.

Setting

The gently rolling topography, straight roadways, curbs and sidewalks and gravel desert-landscaped front yards have sustained little alteration as the setting for the rows of historic houses. Mountain range vistas are unchanged and, for the most part, remain uninterrupted by high-rise buildings.

Integrity of the residential setting along busy arterial streets (Grant, Speedway, Country Club, and Campbell) as

NPS Form 10-900-a (8-86)

United States Department of the Interior National Park Service

National Register of Historic Places Continuation Sheet

Contina	Number	7	Page	٥
Section	Number	1	Page	9

BLENMAN-ELM HISTORIC DISTRICT Tucson, Pima, AZ

well as neighborhood collector streets (Elm St. and Tucson Blvd.) have been adversely impacted by the introduction of six-foot-high masonry walls surrounding entire front yards in an effort by homeowners to buffer noise and screen for privacy. Also, where the original zoning along arterial streets has been changed to allow professional offices or commercial businesses, the front yards often have been paved and signs erected.

Rolling hills within the district create a vertical modulation of space as one travels the straight streets. Where other neighborhoods on flat land achieve a picturesque experience of wandering through winding streets, in the Blenman-Elm historic district the gently changing elevations alternately hide and reveal the properties along the straight streets.

The scarcity of water in Tucson, as compared to Phoenix, influenced the approach to landscaping in the Blenman-Elm neighborhood. The similar Phoenix neighborhoods, built upon former agricultural fields, were served by a pre-existing, inexpensive flood irrigation system fed by the Roosevelt Dam. By contrast, in Tucson the neighborhoods were built upon rolling, dry desert lands which were served only by the City's domestic water system delivering expensive, pumped well water. The character of Tucson's residential desert landscaping was driven by the expense and scarcity of water, the rolling topography, and development directly upon desert lands rather than on farm lands. Of necessity, Tucson was using modern xeriscaping techniques in residential settings a century before it became popular in Phoenix during the 1980s.

Feeling

The historic character and spirit of the neighborhood is retained through the adequate maintenance of the properties. The feeling evoked by the general condition of the neighborhood is close to that experienced there at the height of development in the mid-1950s. The general integrity of regional architectural styles, unique local masonry work, and spare desert landscaping give the district a feeling of being in Tucson during the 1950s.

Design

Architectural styles of the district are decidedly of a Western flavor (national use of Ranch Style) with a Southwestern touch (regional use of flat-roofed Southwest Style, Territorial and Pueblo Revival) and a Tucson twist (local use of mortar-washed red brick). Most of these custom-designed houses have retained the individual historic character of their original facades. Some historic wood windows have been changed to modern aluminum. Some masonry exterior walls have been sheathed with modern-era textured stucco. Few front porches were even large enough to consider in-filling. Few additions to fronts or sides of houses can be found.

Materials

The utilization of a limited palette of materials in a wide variety of ways gives the neighborhood a pleasing character manifested through unity and diversity. Painted brick and subtly textured stuccoed walls are very typical of the Ranch Style and Southwestern buildings of Arizona, but it is the mortar-washed red brick and red burnt adobe which gives Tucson buildings a unique character. These materials are still very much intact and

National Register of Historic Places Continuation Sheet

Section Nun	nber 7	7 Page 10	

BLENMAN-ELM HISTORIC DISTRICT Tucson, Pima, AZ

evident as character-defining features of the district.

Workmanship

The quality of historic masonry work in the houses has been retained and contributes significantly to the character of the district. The variety of masonry details in parapet silhouettes and cornice profiles, in arched openings, in stepped site walls, and in bonding patterns is still in evidence throughout the district. Also, the skillful application of the subtle historic stucco textures also is notable and distinctive from modern, heavy-handed Spanish lace textures which are used on exterior walls today to hide poor workmanship of modern masons and carpenters. A local tradition of skilled masons and plasterers is evident in the workmanship of Tucson buildings.

National Register of Historic Places Continuation Sheet

Section Number ____7__ Page 11

BLENMAN-ELM HISTORIC DISTRIC Tucson, Pima, Az

Inventory List

			•				
Site	Address	CONST. N	_	-	Reason	Dov	Arch'l, Style
	2 2304 N. Forgeus Avenue	1976		X A			AICH I. SILVIE
BE93-11	-	1970	x	Λ /	nge		Southwest
	2 1122 N. Olsen Avenue	1942	X				Bungalow
				v			Bungalow
BE85-1		1957		X .			
	9 1124 N. Tucson Blvd.	1978		Χ.	Age		
BE94-0	**	1930	X				Pueblo
BE93-0		1925	X				Bungalow
	3 1130 N. Norton Avenue	1932	X				Southwest
	7 1131 N. Bentley Avenue	1979		Χ.	Age		
	4 1131 N. Country Club Road	1951	X				Ranch
BE94-1	1 1132 N. Norris Avenue	1950		X	Wall	X	Ranch
BE92-1	3 1132 N. Plumer Avenue	1930	X				Southwest
BE91-1	6 1134 N. Wilson Avenue	1929	X				Southwest
BE95-0	7 1135 N. Norris Avenue	1941	X				Ranch
BE91-0	9 1135 N. Norton Avenue	1926	X				Vernacular
BE93-0	7 1135 N. Plumer Avenue	1929		X	Wood fence	X	Southwest
BE90-1	4 1136 N. Norton Avenue	1929	X				Southwest
BE93-0	6 1137 N. Plumer Avenue	1929	X				Southwest
BE90-0	6 1137 N. Tucson Blvd.	1928		X	Wall	X	Tudor
BE92-1	4 1138 N. Plumer Avenue	1927		X	Wall	X	Southwest
BE92-1	5 1140 N. Plumer Avenue	1947	x				Southwest
BE91-0	8 1141 N. Norton Avenue	1925		X	Wall	X	Bungalow
BE92-1	6 1146 N. Plumer Avenue	1927	X				Southwest
BE91-0	7 1149 N. Norton Avenue	1926	X				Southwest
BE89-0	1 1150 N. Tucson Blvd.	1936	X				Spanish Colonial
BE73-1	0 1201 N. Olsen Avenue	1975		Χ	Age	X	
BE73-1	5 1202 N. Norris Avenue	1936	v				

National Register of Historic Places Continuation Sheet

Section Number ___7_ Page 12

			CONST.		Eligibility	_	
Site	Address	DATE	_IE_C_!	NE_	Reason	Rev	Arch'l. Style
	1202 N. Tucson Blvd.	1940	X				Ranch
BE76-11	1203 N. Norton Avenue	1951	X				Ranch
BE81-07	1205 N. Stewart Avenue	1948	X				Ranch
BE75-14	1208 N. Plumer Avenue	1900	X				Hip Box
BE81-06	1209 N. Stewart Avenue	1937		X	Wall	X	
BE78-08	1211 N. Forgeus Avenue	1942	X				Contemporary
BE80-13	1212 N. Sawtelle	1945	X				Pueblo
BE79-18	1214 N. Forgeus	1944	X				Ranch
BE78-07	1215 N. Forgeus Avenue	1940	X	p.			Ranch
BE74-09	1215 N. Plumer Avenue	1927	X	,	,		Southwest
BE79-09	1215 N. Sawtelle Street	1941	X				Early Ranch
BE77-08	1215 N. Tucson Blvd.	1936	X				Art Moderne
BE75-15	1216 N. Plumer Avenue	1930		X	Wall	X	Southwest
BE81-14	1216 N. Treat Avenue	1950	X				Contemporary
BE76-18	1216 N. Wilson Avenue	1974		X	Age	X	
BE77-16	1218 N. Norton Avenue	1952	X				Ranch
BE74-17	1218 N. Olsen Avenue	1930		X	Remodel		Southwest
BE78-14	1218 N. Tucson Blvd.	1945		X	Wall	X	Contemporary
BE76-10	1219 N. Norton Avenue	1939	x				Southwest/Pueblo
BE79-08	1219 N. Sawtelle Street	1941	X				Early Ranch
BE79-17	1220 N. Forgeus	1941	X				Ranch
BE73-16	1220 N. Norris Avenue	1960		X	Age	X	
BE82-12	1220 N. Stewart Avenue	1956		X	Age	X	
BE78-15	1220 N. Tucson Blvd.	1946		X	Wall	X	Contemporary
BE76-19	1220 N. Wilson Avenue	1958		X	Age	X	
BE74-18	1220-22 N. Olsen Avenue	1931	х				Southwest
BE72-07	1221 N. Norris Avenue	1951	X				Contemporary
BE76-09	1221 N. Norton Avenue	1937	X				Spanish Colonial
BE73-09	1221 N. Olsen Avenue	c. 1935	X				Southwest

NPS Form 10-900-a (8-86)

United States Department of the Interior National Park Service

National Register of Historic Places Continuation Sheet

Section Number ___7_ Page 13

Site	Address	DATE IE			Eligibility Reason	Rev	Arch'l. Style
BE74-08	1221 N. Plumer Avenue	1986		X	Age	X	
BE80-06	1221 N. Treat Avenue	1964		x	Age	X	
BE77-07	1221 N. Tucson Blvd.	1936	X				Spanish Colonial
BE75-09	1221 N. Wilson Avenue	1931	X				Southwest
BE72-09	1222 N. Campbell Avenue	1950	X				Southwest/Prairie
BE79-19	1222 N. Forgeus	1953		X	Wall	X	
BE76-08	1223 N. Norton Avenue	1931	X				Unknown
BE77-17	1224 N. Norton Avenue	. 1928	X				Vict. Cott/Hip Box
BE81-15	1224 N. Treat Avenue	1948	X				Contemporary
BE75-08	1225 N. Wilson Avenue	1931	X				Southwest
BE74-19	1226 N. Olsen Avenue	1937	X				Southwest/Mission
BE73-08	1227 N. Olsen Avenue	1929	X				Southwest
BE77-06	1227 N. Tucson Blvd.	1951	X				Ranch
BE77-18	1228 N. Norton Avenue	1962		X	Age	X	
BE72-06	1231 N. Norris Avenue	1956		X	Age	X	
BE76-07	1233 N. Norton Avenue	1989		X	Age	X	
BE72-10	1234 N. Campbell Avenue	post-1955		X	Age	X	
BE72-05	1241 N. Norris Avenue	1950	X				Southwest
BE77-19	1248 N. Norton Avenue	1926	X				Bungalow
BE76-06	1249 N. Norton Avenue	1936	X				Southwest
BE82-13	1254 N. Stewart Avenue	1994		X	Age	X	
BE65-07	1301 N. Forgeus Avenue	1939	X				Territorial
BE71-05	1321 N. Norris Avenue	1964		X	Age	X	
BE66-08	1321 N. Tucson Blvd.	1941	X				Pueblo
BE71-13	1324 N. Campbell Avenue	1940	X				Ranch
BE66-16	1324 N. Norton Avenue	1966		X	Age	X	
BE67-15	1324 N. Wilson Avenue	1940	X				Ranch
BE70-05	1325 N. Olsen Avenue	1993		X	Age	X	
BE67-16	1330 N. Wilson Avenue	1938	X				Pueblo

National Register of Historic Places Continuation Sheet

Section Number ___7_ Page 14

Sita	Address	DATE	CONST.		R Eligibility Reason	Rev	Arch'l. Style
Site				NE.	Reason	Rey	
	1334 N. Campbell Avenue	1934	X				Southwest
	1342 N. Wilson Avenue	1951	X				Ranch
	1344 N. Campbell Avenue	1951	X				Ranch
	1347 N. Plumer Avenue	1953	X	37		37	Southwest
	1410 N. Plumer Avenue	1956			Age	X	
	1415 N. Plumer Avenue	1957		Х	Age	X	
	1436 N. Campbell Ave.	1935	Х				Spanish Colonial
	1441 N. Country Club Road	1956			Age	X	
	1502 N. Tucson Blvd,	1986		, X	Age	X	
	1506 N. Tucson Blvd.	1972		Х	Age	X	
	1508 N. Treat Avenue	1939	Х				Pueblo
	1510 N. Tucson Blvd.	1946	X				Territorial
	1513 N. Treat Avenue	1945	X				Ranch
BE42-01	1530 N. Sawtelle Street	1951	X				Ranch
BE30-05	1601 N. Norris Avenue	1939		X	Wall	X	Southwest
BE33-01	1601 N. Tucson Blvd. #01,02,03,04	1951	X				Ranch
BE33-01	1601 N. Tucson Blvd.	1953	Х				Ranch
BE33-01	1601 N. Tucson Blvd.	1951	X				Ranch
BE33-01	1601 N. Tucson Blvd.	1953	X				Ranch
BE33-01	1601 N. Tucson Blvd. #33,34,35,36	1952	X				Ranch
BE33-01	1601 N. Tucson Blvd. #37,38,39,40	1951	х				Ranch
BE33-01	1601 N. Tucson Blvd. #5,7,8	1953	х				Ranch
BE33-01	1601 N. Tucson Blvd. #9,10,12,13	1951	X				Ranch
BE36-12	1602-06 N. Sawtelle Street	1948	X				Southwest
BE35-12	1602-08 N. Forgeus Avenue	1947/60	x				Contemporary
BE34-07	1603-05 N. Forgeus Avenue	1950	x		1		Contemporary
BE37-16	1608 N. Treat Avenue	1940	x				Vernacular
BE38-11	1609 N. Bentley Avenue	1977		X	Age	X	

NPS Form 10-900-a (8-86)

United States Department of the Interior

National Park Service

National Register of Historic Places Continuation Sheet

Section Number ___7_ Page 15

Site	Address	DATE		NR Eligibility E Reason	Rev	Arch'l. Style
	1609-11 N. Forgeus Avenue	1950	х			Contemporary
	1610 N. Sawtelle Street	1948	х			Southwest
BE38-17	1610 N. Stewart Avenue	1990		X Age	х	
BE37-17	1610 N. Treat Avenue	1950	X			Pueblo
BE34-12	1610 N. Tucson Blvd.	1949	X			Commercial
BE37-18	1612 N. Treat Avenue	1940	X			Pueblo
BE38-18	1614 N. Stewart Avenue			X Age	х	
BE32-05	1615 N. Norton Avenue	1955	. X			Contemporary
BE35-06	1615 N. Sawtelle Street	1944	X			Pueblo
BE37-19	1616 N. Treat Avenue	1940	X			Pueblo
BE38-10	1617 N. Bentley Avenue	1977		X Age	X	
BE35-05	1617 N. Sawtelle Street	1941	X			Spanish Colonial
BE38-19	1618-20 N. Stewart Avenue	1948	X			Ranch
BE37-09	1619 N. Stewart Avenue	1965		X Age	X	
BE36-08	1619 N. Treat Avenue	1947	X			Ranch
BE36-14	1622-26 N. Sawtelle Street	1941	X			Ranch
BE38-09	1625 N. Bentley Avenue	1977		X Age	X	
BE37-08	1625 N. Stewart Avenue	1949	X			Southwest
BE36-07	1625 N. Treat Avenue	1946	X			Ranch
BE38-20	1626 N. Stewart Avenue	1941	X			Territorial
BE38-21	1630 N. Stewart Avenue	1958		X Age	X	
BE37-07	1631 N. Stewart Avenue	1948	X			Contemporary
BE36-06	1631 N. Treat Avenue	1948	X			Southwest
BE38-08	1633 N. Bentley Avenue	1977		X Age	X	
BE36-05	1637 N. Treat Avenue	1955	X			Ranch
BE36-15	1638 N. Sawtelle Street	1948	X			Ranch
BE30-01	1640 N. Campbell Avenue	1937	X			Southwest
BE38-07	1641 N. Bentley Avenue	1977		X Age	X	
BE36-16	1648 N. Sawtelle Street	1952		X Wall	X	

National Register of Historic Places Continuation Sheet

Section Number ___7_ Page 16

			NR Eligibili				
Site	Address	DATE	IE C NI				Arch'l. Style
BE35-01	1650-70 N. Forgeus Street	1984	Х	(Ag	ge	X	
BE36-17	1658 N. Sawtelle St/2702 E. Elm St	1952	>	Wa	all	X	
BE39-01	1695 N. Country Club Road	1942	X				Spanish Colonial
BE29-12	1701 N. Forgeus Avenue	1948	X				Ranch
BE25-07	1701-7 N. Country Club Road	1952	X				Commercial
BE28-09	1702 N. Forgeus Avenue	1944	>	Re	model		Vernacular
BE29-11	1707 N. Forgeus Avenue	1943	X				Ranch
BE28-04	1707 N. Treat Avenue	1957	2	K Ag	ge	X	
BE28-10	1708 N. Forgeus Avenue	1942	X				Vernacular
BE28-03	1713-21 N. Treat Avenue	1947	X				Ranch
BE28-11	1714 N. Forgeus Avenue	1946	X				Vernacular
BE29-10	1719 N. Forgeus Avenue	1945	X				Span. Col. Ranch
BE28-12	1720 N. Forgeus Avenue	1943	X				Vernacular
BE28-13	1726 N. Forgeus Avenue	1944	2	K Re	emodel;		Pueblo
BE29-20	1728-30 N. Tucson Blvd.	1948	X				Territorial
BE29-09	1731 N. Forgeus Avenue	1940	X				Ranch
BE29-01	1732 N. Tucson Blvd. (faces Lester)	1938	2	x w	all	X	Southwest
BE20-13	1801 N. Forgeus Avenue	1955	X				Ranch
BE20-21	1802/04/14 N. Tucson Blvd.	1948	X				Ranch
BE21-15	1802-20 N. Forgeous Avenue	1952	X			,	Ranch
BE21-11	1807 N. Treat Avenue	1957	2	X Ag	ge	X	
BE20-12	1807 N. Forgeus Avenue	1961		X Ag	ge	X	
BE20-11	1815 N. Forgeus Avenue	1960	1	X A	ge	X	
BE20-10	1823 N. Forgeus Ave.	1956		X Ag	ge	X	
BE71-12	1901 E. Mabel Street	1916	X				Hip Box
BE10-16	1902-06 N. Tucson Blvd.	1976	1	X A	ge	X	Ranch
BE30-10	1903 E. Lee Street	1933	1	x w	all	X	Spanish Colonial
BE95-09	1903 E. Speedway Blvd.	1994	1	X A	ge	X	
BE11-10	1905-07 N. Forgeus Avenue	1952	X				Contemporary

NPS Form 10-900-a (8-86)

United States Department of the Interior National Park Service

National Register of Historic Places Continuation Sheet

Section Number ____7__ Page 17

Site	Address	CONST.	NR Eligibili	ty E Reason	Rev	_Arch'l. Style
	1908 N. Tucker Drive	1953	х			Ranch
BE11-09	1909 N. Forgeus Avenue	1946	X			Ranch
BE71-11	1911 E. Mabel Street	1958	2	K Age	х	
BE10-11	1911 N. Tucker Drive	1952	x			Ranch
BE71-01	1914 E. Drachman Street	1953	X			Early Ranch
BE11-13	1914 N. Tucker Drive	1952	X			Ranch
BE11-08	1915 N. Forgeus Avenue	1946	2	K Remodeled	X	Contemporary
BE30-02	1916 E. Elm Street	1935	X			Major Remodel
BE10-10	1917 N. Tucker Drive	1955	X			Ranch
BE10-17	1918 N. Tucson Blvd.	1952	X			Ranch
BE30-09	1919 E. Lee Street	1936	X			Spanish Colonial
BE71-10	1919 E. Mabel Street	1958	2	K Age	X	
BE11-14	1920 N. Tucker Drive	1952	X			Ranch
BE71-02	1922 E. Drachman Street	1946	X			Ranch
BE11-07	1923 N. Forgeus Avenue	1946	X			Contemporary
BE10-09	1923 N. Tucker Drive	1952	Х			Ranch
BE30-08	1925 E. Lee Street	1937 -	Х			Southwest
BE11-15	1926 N. Tucker Drive	1946	Х			Ranch
BE10-18	1926-44 N. Tucson Blvd.	1941	X			Territorial
BE71-09	1927 E. Mabel Street	1948	Х			Contemporary
BE95-08	1927 E. Speedway Blvd.	1992	:	X Age	X	
BE11-06	1929 N. Forgeus Avenue	1946	X			Ranch
BE72-03	1930 E. Mabel Street	1941	X			Pueblo Deco
BE30-07	1931 E. Lee Street	1937	X			Southwest
BE10-08	1931 N. Tucker Drive	1952	X			Ranch
BE11-16	1932 N. Tucker Drive	1954	X			Ranch
BE71-08	1933 E. Mabel Street	1956		X Age	X	
BE71-03	1934 E. Drachman Street	1950	X			Ranch
BE72-04	1934 E. Mabel Street	1952	X			Southwest

National Register of Historic Places Continuation Sheet

Section Number ___7__ Page 18

		CONST.	NR El	igibi	ility			
Site	Address	DATE	IE	C	NE_	Reason	Rev	Arch'l. Style
BE71-07	1939 E. Mabel Street	1941		X				Southwest
BE71-04	1940 E. Drachman Street	1941		X				Southwest
BE30-03	1940 E. Elm Street	1952		X				Southwest
BE30-06	1941 E. Lee Street	1937		X				Southwest
BE71-06	1945 E. Mabel Street	1945		X				Early Ranch
BE30-04	1946 E. Elm Street	1929		X				Early Ranch
BE95-05	1946 E. Helen Street	1943		X				Ranch
BE48-01	1946 E. Lee Street	1949		X				Spanish Colonial
BE95-06	1948 E. Helen Street	1951		X				Ranch
BE72-08	1949 E. Helen Street	post-195	55		X	Age	X	
BE70-01	2000 E. Drachman Street	1939		X				Spanish Colonial
BE31-01	2000 E. Elm Street	1937		X				Southwest
BE73-01	2000 E. Mabel Street	1936		X				Spanish Colonial
BE11-17	2000 N. Tucker Drive	1952			X	Fence	X	Ranch
BE47-14	2001 E. Adams Street	1950		X				Ranch/Bung.
BE31-11	2001 E. Lee Street	1937		X				Early Ranch
BE70-12	2001 E. Mabel Street	1954		Х				Ranch
BE94-10	2001 E. Speedway Blvd.	1981			х	Age	X	
BE11-05	2001 N. Forgeus Avenue	1953			X	Walls; paint	X	Territorial
BE94-01	2002 E. Helen Street	1947		X				Ranch
BE47-01	2002 E. Lee Street	1936	-	х				Pueblo
BE10-19	2002-08 N. Tucson Blvd.	1952		Х				Ranch
BE10-07	2003 N. Tucker Drive	1955		$\cdot X$				Ranch
BE47-02	2006 E. Lee Street	1953			X	Wall	X	Unknown
BE11-18	2006 N. Tucker Drive	1953		X				Ranch
BE47-13	2007 E. Adams Street	1992			X	Age	X	
BE31-10	2007 E. Lee Street	1954		X				Ranch
BE11-04	2007 N. Forgéus Avenue	1961			X	Age	X	

National Register of Historic Places Continuation Sheet

Section Number ____7__ Page 19

Site	Address	DATE	CONST.		Eligibility Reason	Rev	Arch'l. Style
BE70-02		1938	Х				Southwest/Pueblo
BE73-02	2008 E. Mabel Street	1939	х				Spanish Colonial
BE70-11	2009 E. Mabel Street	1950	х				Early Ranch
BE10-20	2010 N. Tucson Blvd.	1960		X	Age	х	
BE11-19	2012 N. Tucker Drive	1952	X				Ranch
BE10-21	2012-16 N. Tucson Blvd.	1947/52	х				Vernacular
BE11-03	2013 N. Forgeus Avenue	1948	X				Vernacular
BE94-02	2014 E. Helen Street	1947	X		*		Ranch
BE47-12	2015 E. Adams Street	1940		Х	Wall	X	Pueblo
BE73-14	2015 E. Helen Street	1933	х				Pueblo
BE70-10	2015 E. Mabel Street	1951	x				Early Ranch
BE10-06	2015 N. Tucker Drive	1975		X	Age	X	
BE70-03	2016 E. Drachman Street	1936	X				Southwest
BE47-03	2016 E. Lee Street	1941	x				Pueblo
BE31-09	2017 E. Lee Street	1939	x				Pueblo
BE11-02	2017 N. Forgeus Avenue	1947	x				Vernacular
BE11-20	2018 N. Tucker Drive	1951	X				Contemporary
BE31-02	2020 E. Elm Street	1940	X				Southwest
BE70-09	2021 E. Mabel Street	1981		X	Age	X	
BE94-03	2022 E. Helen Street	1948	X				Ranch w/Bung.
BE47-04	2022 E. Lee Street	1937	X				Early Ranch
BE73-03	2022 E. Mabel Street	1936	X				SW/Sp. Col/Miss
BE47-11	2023 E. Adams Street	1947		X	Porch infill		Unknown
BE10-05	2023 N. Tucker Drive	1975		X	Age	X	
BE11-1b	2025 Forgeus						
BE94-04	2026 E. Helen Street	1932	X				Spanish Colonial
BE47-10	2027 E. Adams Street	1954	X				Contemporary
BE73-13	2027 E. Helen Street	1932	X				Southwest
BE47-05	2028 E. Lee Street	1939		X	Wall	X	Span. Col. Ranch

National Register of Historic Places Continuation Sheet

Section Number ____7__ Page 20

Cit	A.J.J	DATE	CONST.		R Eligibility	D	Arabii Stala
Site	Address	DATE	IE_C_		Reason		Arch'l. Style
BE73-04	2028 E. Mabel Street	1971			Age	X	
	2029 E. Mabel Street	1988	v		Age	Х	Condense
BE31-03	2030 E. Elm Street	. 1939	Х		W-11	v	Southwest
	2033 E. Helen Street	1926			Wall	Х	Southwest
BE31-08	2033 E. Lee Street	1938	X		1		Contemporary
	2033 E. Speedway Blvd.	1980			Age	X	0 1101 11
	2034 E. Helen Street	1929	X			*,	Spanish Colonial
	2034 E. Lee Street	1941			Wall	Х	Southwest
BE73-05	2034 E. Mabel Street	1941	, X				Ranch
BE73-11	2039 E. Helen Street	1933	Х		W		Southwest
	2039 E. Mabel Street	1991			Age	Х	
	2040 E. Drachman Street	1937	Х				Territorial
	2040 E. Helen Street	1930	Х				Spanish Colonial
	2041 E. Adams Street	c. 1995			Age	X	
	2042 E. Mabel Street	1949	Х				Cont/Territorial
BE47-08	2045 E. Adams Street	1937			Wall	X	Unknown
BE94-07	2046 E. Helen Street	1929	X				Spanish Colonial
BE73-07	2048 E. Mabel Street	1938	X				Southwest
BE47-07	2050 E. Lee Street	1965		X	Age	X	
BE50-01	2100 E. Adams Street	1953	Х				Ranch
BE50-09	2101 E. Drachman Street	1937	х				Pueblo
BE05-11	2101 N. Country Club Road	1985		X	Age	X	
BE06-19	2101 N. Margaret Avenue	1947	X				Contemporary
BE07-13	2101 N. Treat Avenue	1945	Х				Pueblo
BE93-01	2102 E. Helen Street	1948	X				Early Ranch
BE74-16	2103 E. Helen Street	1926	X				Southwest
BE69-14	2103 E. Mabel Street	1929	X				Spanish Colonial
BE69-01	2104 E. Drachman Street	1936	х				Spanish Colonial
BE74-01	2104 E. Mabel Street	1929	X				Southwest

National Register of Historic Places Continuation Sheet

Section Number ___7_ Page 21

BE06-18	8 2107 N. Margaret Avenue	1948	х				Ranch
			CONST.		REligibility		
Site	Address	DATE	IE_C_	NE	Reason	Rev	Arch'l. Style
BE74-1:	5 2109 E. Helen Street	1926	X				Southwest/Med.
BE69-13	3 2109 E. Mabel Street	1929		X	Wall	X	Southwest
BE74-0	2 2110 E. Mabel Street	1928	X				Southwest
BE46-0	1 2111 E. Adams Street	1936	X				Art Moderne
BE69-0	2 2112 E. Drachman Street	1940	X				Ranch
BE06-2	7 2112 N. Treat Avenue	1965		X	Age	X	
BE07-1	2 2113 N. Treat Avenue	1953	X				Ranch
BE07-2	2 2114-22 N. Forgeus Avenue	1948	X				Contemporary
BE74-1	4 2115 E. Helen Street	1927	X				Southwest
BE69-1	2 2115 E. Mabel Street	1929	X				Southwest
BE93-0	2 2116 E. Helen Street	1930	X				Southwest
BE74-0	3 2116 E. Mabel Street	1955	X				Ranch
BE06-2	8 2116 N. Treat Avenue	1965		X	Age	X	
BE06-1	7 2119 N. Margaret Avenue	1944	Х				Ranch
BE07-1	1 2119 N. Treat Avenue	1948	x				Contemporary
BE05-1	9 2120 N. Margaret Avenue	1939	. X				Southwest
BE06-2	9 2120 N. Treat Avenue	1960		X	Age	X	
BE50-0	8 2121 E. Drachman Street	1960	v	X	Age	X	
BE74-1	3 2121 E. Helen Street	1958		X	Age	X	
BE69-1	1 2121 E. Mabel Street	1929		Х	Wall	x	Southwest
BE05-1	0 2121 N. Country Club Road	1960		X	Age	X	
BÉ50-0	2 2122 E. Adams Street	1954	x				Territorial
BE69-0	3 2122 E. Drachman Street	1951	x				Ranch
BE05-2	0 2122 N. Margaret Avenue	1959		X	Age	x	
BE93-0	3 2124 E. Helen Street	1924		х	Porch infill		Bungalow
BE07-2	3 2124-32 N. Forgeus Avenue	1948	X				Contemporary
BE06-1	6 2125 N. Margaret Avenue	1939	х				Ranch
BE07-1	0 2125 N. Treat Avenue	1947		X	Windows/Fro		Pueblo

National Register of Historic Places Continuation Sheet

Section Number ____7__ Page 22

BE74-04	2126 E. Mabel Street	1924	X				Pueblo
Site	Address	DATE	CONST.		R Eligibility Reason	Rev	Arch'l. Style
	2127 E. Helen Street	1932	х				Southwest
BE69-10	2127 E. Mabel Street	1930	х				Spanish Colonial
BE93-09	2127 E. Speedway Blvd.	1985		х	Age	Х	•
BE06-15	2129 N. Margaret Avenue	1979		X	Age	х	
BE69-04	2130 E. Drachman Street	1945	x				Pueblo
BE93-04	2130 E. Helen Street	1956		X	Age	X	
BE50-07	2131 E. Drachman Street	1982		X	Age	X	
BE06-14	2131 N. Margaret Avenue	1979		X	Age	X	
BE07-09	2131 N. Treat Avenue	1949		X	Wndws replace	ed	Pueblo
BE74-05	2132 E. Mabel Street	1941		X	Wall	X	Pueblo
BE06-30	2132 N. Treat Avenue	1945		X	Wall	X	Vernacular
BE69-09	2133 E. Mabel Street	1952	X				Ranch
BE74-11	2133-35 E. Helen Street	1937	X				Southwest
BE50-03	2134 E. Adams Street	1941	X				Southwest
BE07-08	2135 N. Treat Avenue	1937-73		X	Major Addn.		Unknown
BE93-05	2136 E. Helen Street	1952		X	Porch infill		Southwest
BE74-06	2136 E. Mabel Street	1941	X				Territorial
BE06-31	2136 N. Treat Avenue	1941		X	Remodel		Vernacular
BE46-02	2137 E. Adams Street	1948	х				Ranch
BE06-13	2137 N. Margaret Avenue	1945		X	Porch infill		Territorial
BE07-24	2138-40 N. Forgeus Avenue	1948	X				Ranch
BE69-08	2139 E. Mabel Street	1948	. x				Ranch
BE69-05	2140 E. Drachman Street	1954	X				Contemporary
BE74-10	2141 E. Helen Street	1948	X				Contemporary
BE05-21	2142 N. Margaret Avenue	1958		X	Age	X	
BE07-25	2142-44 N. Forgeus Avenue	1952	X				Ranch
BE05-09	2143 N. Country Club Road	1952	x				Southwest
BE06-12	2143 N. Margaret Avenue	1941	X				Ranch

National Register of Historic Places Continuation Sheet

Section Number ____7__ Page 23

Site	Address	DATE	CONST.		R Eligibility Reason	Rev	Arch'l. Style
	2144 N. Treat Avenue	1943		х	Remodel		Pueblo
BE05-08	2145 N. Country Club Road	1945	х				Southwest
3E05-22	2146 N. Margaret Avenue	1958		х	Age	X	
3E05-23	2148 N. Margaret Avenue	1961		X	Age	X	
E46-03	2149 E. Adams Street	1947	х				Southwest
E69-07	2149 E. Mabel Street	1941	х				Southwest
E06-11	2149 N. Margaret Avenue	1943	х				Territorial
E07-07	2149 N. Treat Avenue	1948		X	Fence	Х	Unknown
50-04	2150 E. Adams Street	1939	· x	. "			Southwest
74-07	2150 E. Mabel Street	1941		x	Greenhouses		Ranch
50-06	2151 E. Drachman Street	1958		x	Age	x	
05-01	2154 N. Margaret Avenue	1948	x				Contemporary
)7-26	2154-56 N. Forgeus Avenue	1948	х				Ranch
05-07	2155 N. Country Club Road	1942		X	Remodel	X	Vernacular
06-10	2155 N. Margaret Avenue	1941	х				Ranch
07-06	2155 N. Treat Avenue	1941	х				Pueblo
08-08	2167 N. Forgeus Avenue	1952	х				Ranch
1-01	2200 E. Adams Street	1938	х				Early Ranch
02-19	2200 N. Forgeus Avenue	1953	х				Southwest
68-16	· 2201 E. Mabel Street	1977		X	Age	X	
04-14	2201 N. Country Club Road	1945	х				Contemporary
03-13	2201 N. Margaret Avenue	1936	X				Pueblo
68-01	2202 E. Drachman Street	1977		X	Age	X	
75-01	2202 E. Mabel Street	1949	x				Early Ranch
04-21	2202 N. Margaret Avenue	1944	X				Early Ranch
45-01	2203 E. Adams Street	c. 1935	х				Ranch
92-12	2205 E. Speedway Blvd.	1927		X	remodel		
.03-21	2206-12 N. Treat Avenue	1952	х				Ranch
03-12	2207 N. Margaret Avenue	1941	X				Pueblo/Southw

National Register of Historic Places Continuation Sheet

Section Number ___7_ Page 24

BLENMAN-ELM HISTORIC DISTRICT Tucson, Pima, AZ

	·						
Site	Address	CONST.	NR Eligib		Reason	Rev	Arch'l. Style
BE75-02	2210 E. Mabel Street	1952	x				Early Ranch
BE51-11	2211 E. Drachman Street	1938	X				Early Ranch
BE68-15	2211 E. Mabel Street	1977		X	Age	X	
BE92-11	2211 E. Speedway Blvd.	1924	X				Spanish Colonial
BE51-02	2212 E. Adams Street	1940	X				Spanish Colonial
BE68-02	2212 E. Drachman Street	1977		X	Age	X	
BE51-10	2215 E. Drachman Street	1939	X				Early Ranch
BE75-13	2215 E. Helen Street	N/A		X	Travel trailer		
BE92-01	2216 E. Helen Street	1931	X				Southwest
BE75-03	2216 E. Mabel Street	1925	X				Southwest
BE03-22	2216-42 N. Treat Avenue	1959		X	Age	X	
BE04-22	2218 N. Margaret Avenue	1944		X	Porch infill	X	Southwest
BE51-09	2219 E. Drachman Street	1938	X				Early Ranch
BE03-11	2219 N. Margaret Avenue	1947	X				Contemporary
BE02-11	2219 N. Treat Avenue	1952		X	Fence	X	Ranch
BE68-14	2221 E. Mabel Street	1977		X	Age	X	
BE04-13	2221 N. Country Club Road	1938		X	Redeveloped		Commercial Box
BE68-03	2222 E. Drachman Street	1977		X	Age	X	
BE92-02	2222 E. Helen Street	1927	X				Southwest
BE75-04	2222 E. Mabel Street	1950	X				Amer. Col. Ranch
BE75-12	2223 E. Helen Street	1934		X	T1-11 siding		Bungalow
BE92-10	2223 E. Speedway Blvd.	C. 1933	X				Spanish Colonial
BE03-11	b 2221 N. MargaretAvenue	c. 1945	X				Contemporary
BE01-08	2223 N. Forgeus Avenue	1982		X	Age	X	
BE51-03	2224 E. Adams Street	1945	X				Southwest
BE45-02	2225 E. Adams Street	1970		X	Age	X	,
BE03-10	2225 N. Margaret Avenue	1945	X				Ranch
BE51-08	2227 E. Drachman Street	1941	X				Early Ranch

CONST. NR Eligibility

National Register of Historic Places Continuation Sheet

Section Number ____7__ Page 25

	A.3.3	DATE T		NIX.	Decree		4-19-6-1
Site	Address		_C		Reason	Rev	Section to the Control of Control
	2228 E. Helen Street	1927	.,	Х	Wall;;remodel	X	Southwest
	2229 N. Country Club Road	1937	X				Commercial Box
	2230 N. Margaret Avenue	1936	X				Territorial
	2231 E. Helen Street	1937			Porch infill	X	Bungalow
	2231 E. Mabel Street	1977			Age	X	
	2231 E. Speedway Blvd.	1933			major remodel		
	2231 N. Margaret Avenue	1936			Wall	X	Pueblo
BE02-09	2231 N. Treat Avenue	post-1955		Х	Age	X	
BE02-10	2231 N. Treat Avenue	1946	X				International style
BE01-07	2231-37 & 2301-7N. Forgeus Ave	1955	X				Ranch
BE51-04	2232 E. Adams Street	1949		X	Remodeled		Unknown
BE68-04	2232 E. Drachman Street	1977		X	Age	X	
BE02-21	2232 N. Forgeus Avenue	1952	X				Pueblo
BE51-07	2233 E. Drachman Street	1937	X				Southwest
BE92-07	2233 E. Speedway Blvd.	1975		X	Age	X	
BE92-04	2234 E. Helen Street	1951	X				Ranch
BE75-05	2234 E. Mabel Street	1949		X	Wall	х	Ranch
BE92-05	2240 E. Helen Street	1961		X	Age	\mathbf{X}_{\cdot}	
BE68-12	2241 E. Mabel Street	1977		X	Age	X	
BE68-05	2242 E. Drachman Street	1977		X	Age	X	
BE75-06	2242 E. Mabel Street	1939	x				Pueblo
BE92-06	2246 E. Helen Street	1927	X				Southwest
BE75-07	2246 E. Mabel Street	1929	X				Southwest
BE75-10	2247 E. Helen Street	1923		X	Remodel		Bungalow
BE51-05	2248 E. Adams Street	1942	x				Pueblo/Southwest
BE45-03	2249 E. Adams Street	1946	x				Southwest
BE51-06	2249 E. Drachman Street	1938	x				Southwest
BE68-11	2251 E. Mabel Street	1977		x	Age	x	
BE68-06	2252 E. Drachman Street	1977		X	Age	x	

National Register of Historic Places Continuation Sheet

Section Number ___7_ Page 26

Site	Address	CONST. DATE	NR Eligibility IE C NE		Rev	Arch'l. Style
BE68-10	2261 E. Mabel Street	1977		Age	х	
	2262 E. Drachman Street	1977		Age	Х	*
BE68-09		1977		Age	X	
BE68-08	2272 E. Drachman Street	1977		Age	X	
BE52-01	2300 E. Adams Street	1938				
BE01-15	2300 N. Tucson Blvd.	1940	x	Wall	X	Southwest
BE52-12	2301 E. Drachman Street	1954	X			Ranch
BE76-17	2301 E. Helen Street	1970	X	Age	X	
BE91-15	2301 E. Speedway Blvd.	1927	X			Tudor
BE04-10	2301 N. Country Club Road	1941	X			Territorial
BE03-08	2301 N. Margaret Avenue	1938	X			Pueblo
BE02-08	2301-03 N. Treat Avenue	1949	X			Ranch
BE32-09	2303 E. Adams Street	1990	x	Age	X	
BE91-01	2304 E. Helen Street	1926	X			Southwest
BE76-16	2305 E. Helen Street	1972	X	Age	X	
BE03-07	2305-7 N. Margaret Avenue	1952	X	Wall in front	X	
BE02-07	2307-09 N. Treat Avenue	1948	X	Wall	·x	Ranch
BE67-02	2308 E. Drachman Street	1971	X	Age	X	
BE76-01	2308 E. Mabel Street	1952	x			Ranch
BE02-23	2308 N. Forgeus Avenue	1938	X	Porch infill	x	Pueblo
BE91-02	2310 E. Helen Street	1929	X			Southwest
BE01-16	2310 N. Tucson Blvd.	1975	X	Age	X	
BE67-14	2311 E. Mabel Street	1971	X	Age	X	
BE04-09	2313-15 N. Country Club Road	1948	X			Commercial Box
BE52-11	2315 E. Drachman Street	1949	X			Ranch
BE91-14	2315 E. Speedway Blvd.	1926	X			Pueblo
BE91-03	2316 E. Helen Street	1927	X			Tudor
BE76-02	2316 E. Mabel Street	1952	X			Ranch
BE67-03	2318 E. Drachman Street	1970	X	Age	X	

National Register of Historic Places Continuation Sheet

Section Number ____7__ Page 27

Sita	Address	CONST.		Eligibili C N	-	Descon	Rev	Arch'l. Style
Site 3F32-02	2318 E. Elm Street	1938	II.	X	<u> </u>	Reason	KEY	Prairie
	2319 E. Helen Street	1991			X	Age	х	114410
	2320 E. Adams Street	1951				Wall	x	Ranch
	2321 E. Drachman Street	1954		х				Ranch
67-13	2321 E. Mabel Street	1938		X				Pueblo
	2321 E. Speedway Blvd.	1926		Х				Amer. Colonial
	2322 E. Helen Street	1929		X				Spanish Colonia
76-03	2322 E. Mabel Street	1953		X				Ranch
76-14	2323 E. Helen Street	1947		. ;	X	Porch infill		Ranch
67-04	2324 E. Drachman Street	1963		,	X	Age	x	
)3-24	2324 N. Treat Avenue	1940		х				Pueblo
52-09	2327 E. Drachman Street	1941		х				Ranch
76-13	2327 E. Helen Street	1947		X				Ranch
67-12	2327 E. Mabel Street	1953		X				Contemporary
91-12	2327 E. Speedway Blvd.	1932		х				Southwest
67-05	2328 E. Drachman Street	1947		X				Pueblo
91-05	2328 E. Helen Street	1928 `		X				Spanish Colonia
76-04	2328 E. Mabel Street	1949		X				Ranch
1-17	2330&40 N. Tucson Blvd.	1989			X	Age	X	
32-08	2331 E. Adams Street	post-195	5	:	X	Age	X	
76-12	2331 E. Helen Street	1918		:	X	Fence	X	Hip Box
52-03	2332 E. Adams Street	1979		:	X	Age	X	
32-03	2332 E. Elm Street	1949		. :	X	Wall	X	
2-08	2333 E. Drachman Street	1944		X				Ranch
57-11	2333 E. Mabel Streert	1948		x				Contemporary
57-06	2334 E. Drachman Street	1941			X	Garage Infill	X	Ranch
91-06	2334 E. Helen Street	1924		X				Southwest
6-05	2334 E. Mabel Street	1959			X	Age	X	
7	2339 E. Drachman Street	1941		X				Ranch

National Register of Historic Places Continuation Sheet

Section Number ___7_ Page 28

BE67-10 2339 E. Mabel Street 1958	Site	Address	DATE	CONST.		R Eligibility Reason	Rev	Arch'l. Style
BE91-11 2339 E. Speedway Blvd. 1939 X George Countries George Countries 1948 X Ranch BE52-04 2340 E. Drachman Street 1951 X Ranch Ranch BE52-04 2342 E. Adams Street 1951 X Wall X Boothwest BE52-05 2346 E. Adams Street 1952 X Wall X Ranch BE67-09 2347 E. Mabel Street 1958 X Age X BE67-08 2348 E. Drachman Street 1945 X Wall X Southwest BE52-06 2349 E. Drachman Street 1949 X Wall X Southwest BE52-01 2409 E. Drachman Street 1946 X Wall X Southwest BE53-01 2400 E. Adams Street 1937 X Red brick infill X Southwest BE53-10 2401 E. Speedway Blvd. 1926 X Red brick infill X Southwest BE53-12 2401 E. Speedway Blvd. <t< td=""><td></td><td></td><td></td><td></td><td></td><td></td><td></td><td>_AISILIL SILVIE</td></t<>								_AISILIL SILVIE
BE 67-07 2340 E. Drachman Street 1948 X Ranch BE 52-04 2342 E. Adams Street 1951 X Ranch BE 91-10 2345 E. Speedway Blvd. 1926 X Wall X Ranch BE 52-05 2346 E. Adams Street 1952 X Wall X Ranch BE 67-09 2347 E. Mabel Street 1958 X Age X BE 67-08 2348 E. Drachman Street 1945 X Wall X Southwest BE 52-06 2349 E. Drachman Street 1949 X Wall X Southwest BE 52-01 2350 E. Elm Street 1946 X Wall X Southwest BE 52-01 2400 E. Adams Street 1937 X Red brick infill X Southwest BE 66-15 2401 E. Mabel Street 1925 X Red brick infill X Spanish Colonial BE 53-12 2401 E. Speedway Blvd. 1926 X Age X Southwest				х		8-		Southwest
BES2-04 2342 E. Adams Street 1951 X Ranch BE91-10 2345 E. Speedway Blvd. 1926 X Wall X Ranch BE52-05 2346 E. Adams Street 1952 X Wall X Ranch BE67-09 2347 E. Mabel Street 1958 X Age X BE67-08 2348 E. Drachman Street 1945 X Wall X Southwest BE52-06 2349 E. Drachman Street 1949 X Wall X Southwest BE52-04 2350 E. Elm Street 1946 X Wall X Southwest BE53-01 2400 E. Adams Street 1937 X Wall X Southwest BE90-12 2401 E. Mabel Street 1925 X Red brick infill Southwest BE90-12 2401 E. Speedway Blvd. 1926 X Porch infill Ranch BE66-13 2403 E. Helen Street 1994 X Age X Southwest BE90-01								
BE91-10 2345 E. Speedway Blvd. 1926 X Wall X Ranch BE52-05 2346 E. Adams Street 1952 X Wall X Ranch BE67-09 2347 E. Mabel Street 1958 X Age X BE67-08 2348 E. Drachman Street 1945 X Wall X Southwest BE52-06 2349 E. Drachman Street 1949 X Wall X Southwest BE52-04 2350 E. Elm Street 1946 X Wall X Tudor BE53-01 2400 E. Adams Street 1937 X Red brick infill X Southwest BE90-12 2401 E. Speedway Blvd. 1926 X Porch infill Ranch BE53-12 2403 E. Drachman Street 1938 X Porch infill Ranch BE66-10 2404 E. Drachman Street 1994 X Age X BE53-11 2409 E. Drachman Street 1994 X Age X BE66-12			1951	х				
BE67-09 2347 E. Mabel Street 1958 X Age X BE67-08 2348 E. Drachman Sreet 1945 X Wall X Southwest BE52-06 2349 E. Drachman Street 1949 X Wall X Southwest BE32-04 2350 E. Elm Street 1946 X Wall X Tudor BE53-01 2400 E. Adams Street 1937 X Red brick infill Southwest BE66-15 2401 E. Speedway Blvd. 1926 X Red brick infill Southwest BE90-12 2401 E. Speedway Blvd. 1926 X Porch infill Ranch BE53-12 2403 E. Drachman Street 1938 X Porch infill Ranch BE77-15 2403 E. Drachman Street 1994 X Age X Southwest BE66-01 2404 E. Drachman Street 1995 X Age X Early Ranch BE53-11 2409 E. Drachman Street 1996 X Age X Southwest	BE91-10	2345 E. Speedway Blvd.	1926	х				Southwest
BE67-08 2348 E. Drachman Sreet 1945 X Wall X Southwest BE52-06 2349 E. Drachman Street 1949 X Wall X Southwest BE32-04 2350 E. Elm Street 1946 X Wall X BE53-01 2400 E. Adams Street 1937 X Tudor BE66-15 2401 E. Mabel Street 1925 X Red brick infill Southwest BE90-12 2401 E. Speedway Blvd. 1926 X Porch infill Ranch BE53-12 2403 E. Drachman Street 1938 X Porch infill Ranch BE66-01 2404 E. Drachman Street 1994 X Age X BE66-02 2404 E. Helen Street 1996 X Age X BE53-11 2409 E. Drachman Street 1941 X Age X BE77-14 2409 E. Helen Street 1993 X Age X BE66-12 2409 E. Mabel Street 1926 X Southwest	BE52-05	2346 E. Adams Street	1952		х	Wall	X	Ranch
BE52-06 2349 E. Drachman Street 1949 X Wall X Southwest BE32-04 2350 E. Elm Street 1946 X Wall X BE53-01 2400 E. Adams Street 1937 X Tudor BE66-15 2401 E. Mabel Street 1925 X Red brick infill Southwest BE90-12 2401 E. Speedway Blvd. 1926 X Porch infill Ranch BE53-12 2403 E. Drachman Street 1938 X Porch infill Ranch BE77-15 2403 E. Helen Street 1994 X Age X BE66-01 2404 E. Drachman Street 1995 X Age X BE90-11 2409 E. Drachman Street 1996 X Age X BE77-14 2409 E. Helen Street 1993 X Age X BE66-14 2409 E. Mabel Street 1926 X Age X BE53-02 2410 E. Adams Street 1937 X Southwest BE66-03 </td <td>BE67-09</td> <td>2347 E. Mabel Street</td> <td>1958</td> <td></td> <td>x</td> <td>Age</td> <td>X</td> <td></td>	BE67-09	2347 E. Mabel Street	1958		x	Age	X	
BE32-04 2350 E. Elm Street 1946 X Wall X BE53-01 2400 E. Adams Street 1937 X Tudor BE66-15 2401 E. Mabel Street 1925 X Red brick infill Southwest BE90-12 2401 E. Speedway Blvd. 1926 X Spanish Colonial BE53-12 2403 E. Drachman Street 1938 X Porch infill Ranch BE77-15 2403 E. Helen Street 1994 X Age X BE66-01 2404 E. Drachman Street 1995 X Age X BE90-01 2404 E. Helen Street 1996 X Age X BE53-11 2409 E. Drachman Street 1991 X Age X BE77-14 2409 E. Helen Street 1993 X Age X BE66-14 2409 E. Mabel Street 1926 X Southwest BE53-02 2410 E. Adams Street 1937 X Spanish Colonial BE66-02 2410 E. Drachman Street 1926 X Southwest BE7-13 2415 E. Helen Street	BE67-08	2348 E. Drachman Sreet	1945	х				Ranch
BE53-01 2400 E. Adams Street 1937 X Tudor BE66-15 2401 E. Mabel Street 1925 X Red brick infill Southwest BE90-12 2401 E. Speedway Blvd. 1926 X Spanish Colonial BE53-12 2403 E. Drachman Street 1938 X Porch infill Ranch BE77-15 2403 E. Helen Street 1994 X Age X BE66-01 2404 E. Drachman Street 1925 X Age X BE90-01 2404 E. Helen Street 1996 X Age X BE53-11 2409 E. Drachman Street 1941 X Age X BE77-14 2409 E. Helen Street 1993 X Age X BE66-12 2409 E. Mabel Street 1926 X Southwest BE53-02 2410 E. Adams Street 1937 X Spanish Colonial BE66-02 2410 E. Drachman Street 1926 X Southwest BE53-03 2416 E. Helen Street 1937	BE52-06	2349 E. Drachman Street	1949		Х	Wall	X	Southwest
BE66-15 2401 E. Mabel Street 1925 X Red brick infill Southwest BE90-12 2401 E. Speedway Blvd. 1926 X Spanish Colonial BE53-12 2403 E. Drachman Street 1938 X Porch infill Ranch BE77-15 2403 E. Helen Street 1994 X Age X BE66-01 2404 E. Drachman Street 1925 X Southwest BE90-01 2404 E. Helen Street 1996 X Age X BE53-11 2409 E. Drachman Street 1941 X Early Ranch BE77-14 2409 E. Helen Street 1993 X Age X BE66-14 2409 E. Mabel Street 1926 X Southwest Southwest BE53-02 2410 E. Adams Street 1937 X Southwest Southwest BE66-02 2410 E. Drachman Street 1939 X Southwest BE53-03 2416 E. Adams Street 1937 X Southwest BE53-03 2416 E. Adams Street </td <td>BE32-04</td> <td>2350 E. Elm Street</td> <td>1946</td> <td></td> <td>Х</td> <td>Wall</td> <td>X</td> <td></td>	BE32-04	2350 E. Elm Street	1946		Х	Wall	X	
BE90-12 2401 E. Speedway Blvd. 1926 X Spanish Colonial BE53-12 2403 E. Drachman Street 1938 X Porch infill Ranch BE77-15 2403 E. Helen Street 1994 X Age X BE66-01 2404 E. Drachman Street 1925 X Age X BE90-01 2404 E. Helen Street 1996 X Age X BE53-11 2409 E. Drachman Street 1941 X Early Ranch BE77-14 2409 E. Helen Street 1993 X Age X BE66-14 2409 E. Mabel Street 1926 X Southwest BE53-02 2410 E. Adams Street 1937 X Spanish Colonial BE66-02 2410 E. Drachman Street 1926 X Southwest BE66-13 2415 E. Helen Street 1939 X Southwest BE53-03 2416 E. Adams Street 1928 X Southwest BE66-03 2416 E. Drachman Street 1929 X Southwes	BE53-01	2400 E. Adams Street	1937	x				Tudor
BE53-12 2403 E. Drachman Street 1938 X Porch infill Ranch BE77-15 2403 E. Helen Street 1994 X Age X BE66-01 2404 E. Drachman Street 1925 X Southwest BE90-01 2404 E. Helen Street 1996 X Age X BE53-11 2409 E. Drachman Street 1941 X Early Ranch BE77-14 2409 E. Helen Street 1993 X Age X BE66-14 2409 E. Mabel Street 1926 X Southwest BE90-11 2409 E. Speedway Blvd. 1926 X Southwest BE53-02 2410 E. Adams Street 1937 X Spanish Colonial BE66-02 2410 E. Drachman Street 1926 X Southwest BE77-13 2415 E. Helen Street 1939 X Southwest BE53-03 2416 E. Adams Street 1937 X Spanish Colonial BE66-03 2416 E. Drachman Street 1929 X Southwest BE90-02 2416 E. Helen Street 1929 X Southwest	BE66-15	2401 E. Mabel Street	1925		х	Red brick infill		Southwest
BE77-15 2403 E. Helen Street 1994 X Age X BE66-01 2404 E. Drachman Street 1925 X Age X BE90-01 2404 E. Helen Street 1996 X Age X BE53-11 2409 E. Drachman Street 1941 X Early Ranch BE77-14 2409 E. Helen Street 1993 X Age X BE66-14 2409 E. Mabel Street 1926 X Southwest BE90-11 2409 E. Speedway Blvd. 1926 X Southwest BE53-02 2410 E. Adams Street 1937 X Spanish Colonial BE66-02 2410 E. Drachman Street 1926 X Southwest BE77-13 2415 E. Helen Street 1939 X Southwest BE66-03 2416 E. Adams Street 1928 X Southwest BE53-03 2416 E. Adams Street 1937 X Spanish Colonial BE66-03 2416 E. Drachman Street 1929 X Southwest BE90-02 2416 E. Helen Street 1928 X Southwest	BE90-12	2401 E. Speedway Blvd.	1926	x				Spanish Colonial
BE66-01 2404 E. Drachman Street 1925 X Southwest BE90-01 2404 E. Helen Street 1996 X Age X BE53-11 2409 E. Drachman Street 1941 X Early Ranch BE77-14 2409 E. Helen Street 1993 X Age X BE66-14 2409 E. Helen Street 1926 X Southwest BE90-11 2409 E. Speedway Blvd. 1926 X Southwest BE53-02 2410 E. Adams Street 1937 X Spanish Colonial BE66-02 2410 E. Drachman Street 1926 X Southwest BE77-13 2415 E. Helen Street 1939 X Southwest BE66-13 2415 E. Mabel Street 1928 X Southwest BE53-03 2416 E. Adams Street 1937 X Spanish Colonial BE66-03 2416 E. Drachman Street 1929 X Southwest BE90-02 2416 E. Helen Street 1928 X Southwest	BE53-12	2403 E. Drachman Street	1938		X	Porch infill		Ranch
BE90-01 2404 E. Helen Street 1996 X Age X BE53-11 2409 E. Drachman Street 1941 X Early Ranch BE77-14 2409 E. Helen Street 1993 X Age X BE66-14 2409 E. Mabel Street 1926 X Southwest BE90-11 2409 E. Speedway Blvd. 1926 X Southwest BE53-02 2410 E. Adams Street 1937 X Spanish Colonial BE66-02 2410 E. Drachman Street 1926 X Southwest BE77-13 2415 E. Helen Street 1939 X Southwest BE66-13 2415 E. Mabel Street 1928 X Southwest BE53-03 2416 E. Adams Street 1937 X Spanish Colonial BE66-03 2416 E. Drachman Street 1929 X Southwest BE90-02 2416 E. Helen Street 1928 X Southwest	BE77-15	2403 E. Helen Street	1994		X	Age	X	
BE53-11 2409 E. Drachman Street 1941 X Early Ranch BE77-14 2409 E. Helen Street 1993 X Age X BE66-14 2409 E. Mabel Street 1926 X Southwest BE90-11 2409 E. Speedway Blvd. 1926 X Southwest BE53-02 2410 E. Adams Street 1937 X Spanish Colonial BE66-02 2410 E. Drachman Street 1939 X Southwest BE77-13 2415 E. Helen Street 1928 X Southwest BE53-03 2416 E. Adams Street 1937 X Spanish Colonial BE66-03 2416 E. Drachman Street 1929 X Southwest BE90-02 2416 E. Helen Street 1928 X Southwest	BE66-01	2404 E. Drachman Ştreet	1925	х				Southwest
BE77-14 2409 E. Helen Street 1993 X Age X BE66-14 2409 E. Mabel Street 1926 X Southwest BE90-11 2409 E. Speedway Blvd. 1926 X Southwest BE53-02 2410 E. Adams Street 1937 X Spanish Colonial BE66-02 2410 E. Drachman Street 1926 X Southwest BE77-13 2415 E. Helen Street 1939 X Southwest BE66-13 2415 E. Mabel Street 1928 X Southwest BE53-03 2416 E. Adams Street 1937 X Spanish Colonial BE66-03 2416 E. Drachman Street 1929 X Southwest BE90-02 2416 E. Helen Street 1928 X Southwest	BE90-01	2404 E. Helen Street	1996		X	Age	X	
BE66-14 2409 E. Mabel Street 1926 X Southwest BE90-11 2409 E. Speedway Blvd. 1926 X Southwest BE53-02 2410 E. Adams Street 1937 X Spanish Colonial BE66-02 2410 E. Drachman Street 1926 X Southwest BE77-13 2415 E. Helen Street 1939 X Southwest BE66-13 2415 E. Mabel Street 1928 X Southwest BE53-03 2416 E. Adams Street 1937 X Spanish Colonial BE66-03 2416 E. Drachman Street 1929 X Southwest BE90-02 2416 E. Helen Street 1928 X Southwest	BE53-11	2409 E. Drachman Street	1941	X				Early Ranch
BE90-11 2409 E. Speedway Blvd. 1926 X Southwest BE53-02 2410 E. Adams Street 1937 X Spanish Colonial BE66-02 2410 E. Drachman Street 1926 X Southwest BE77-13 2415 E. Helen Street 1939 X Southwest BE66-13 2415 E. Mabel Street 1928 X Southwest BE53-03 2416 E. Adams Street 1937 X Spanish Colonial BE66-03 2416 E. Drachman Street 1929 X Southwest BE90-02 2416 E. Helen Street 1928 X Southwest	BE77-14	2409 E. Helen Street	1993		X	Age	x	,
BE53-02 2410 E. Adams Street 1937 X Spanish Colonial BE66-02 2410 E. Drachman Street 1926 X Southwest BE77-13 2415 E. Helen Street 1939 X Southwest BE66-13 2415 E. Mabel Street 1928 X Southwest BE53-03 2416 E. Adams Street 1937 X Spanish Colonial BE66-03 2416 E. Drachman Street 1929 X Southwest BE90-02 2416 E. Helen Street 1928 X Southwest	BE66-14	2409 E. Mabel Street	1926	X				Southwest
BE66-02 2410 E. Drachman Street 1926 X Southwest BE77-13 2415 E. Helen Street 1939 X Southwest BE66-13 2415 E. Mabel Street 1928 X Southwest BE53-03 2416 E. Adams Street 1937 X Spanish Colonial BE66-03 2416 E. Drachman Street 1929 X Southwest BE90-02 2416 E. Helen Street 1928 X Southwest	BE90-11	2409 E. Speedway Blvd.	1926	X				Southwest
BE77-13 2415 E. Helen Street 1939 X Southwest BE66-13 2415 E. Mabel Street 1928 X Southwest BE53-03 2416 E. Adams Street 1937 X Spanish Colonial BE66-03 2416 E. Drachman Street 1929 X Southwest BE90-02 2416 E. Helen Street 1928 X Southwest	BE53-02	2410 E. Adams Street	1937	X				Spanish Colonial
BE66-13 2415 E. Mabel Street 1928 X Southwest BE53-03 2416 E. Adams Street 1937 X Spanish Colonial BE66-03 2416 E. Drachman Street 1929 X Southwest BE90-02 2416 E. Helen Street 1928 X Southwest	BE66-02	2410 E. Drachman Street	1926	X				Southwest
BE53-03 2416 E. Adams Street 1937 X Spanish Colonial BE66-03 2416 E. Drachman Street 1929 X Southwest BE90-02 2416 E. Helen Street 1928 X Southwest	BE77-13	2415 E. Helen Street	1939	X				Southwest
BE66-03 2416 E. Drachman Street 1929 X Southwest BE90-02 2416 E. Helen Street 1928 X Southwest	BE66-13	2415 E. Mabel Street	1928	X				Southwest
BE90-02 2416 E. Helen Street 1928 X Southwest	BE53-03	2416 E. Adams Street	1937	X				Spanish Colonial
,	BE66-03	2416 E. Drachman Street	1929	х				Southwest
BE77-01 2416 E. Mabel Street 1939 X Bungalow	BE90-02	2416 E. Helen Street	1928	Х				Southwest
	BE77-01	2416 E. Mabel Street	1939	X				Bungalow

National Register of Historic Places Continuation Sheet

Section Number ___7_ Page 29

2421 E. Drachman Street 1941 X Early Ranch 2421 E. Helen Street 1929 X Southwest 2421 E. Speedway Blvd. 1927 X Southwest 2422 E. Drachman Street 1941 X Early Ranch 2422 E. Helen Street 1928 X Southwest 2422 E. Mabel Street 1947 X Ranch 2423 E. Mabel Street 1927 X Southwest 2424 E. Adams Street 1939 X Early Ranch 2427 E. Drachman Street 1939 X Early Ranch 2427 E. Helen Street 1927 X Southwest 2427 E. Helen Street 1924 X Southwest 2427 E. Mabel Street 1924 X Southwest 2428 E. Helen Street 1928 X Tudor 2428 E. Helen Street 1928 X Tudor 2428 E. Mabel Street 1932 X Ranch 2430 E. Adams Street 1944 X Ranch 2432 E. Drachman Street 1925 X Southwest 2432 E. Mabel Street <th>ite</th> <th>Address</th> <th>DATE</th> <th>CONST.</th> <th>NR Eligibility NE Reason</th> <th>Rev</th> <th>Arch'l. Style</th>	ite	Address	DATE	CONST.	NR Eligibility NE Reason	Rev	Arch'l. Style
2421 E. Speedway Blvd. 1927 X Southwest 2422 E. Drachman Street 1941 X Early Ranch 2422 E. Helen Street 1928 X Southwest 2422 E. Mabel Street 1947 X Ranch 2423 E. Mabel Street 1927 X Southwest 2424 E. Adams Street 1939 X Early Ranch 2427 E. Drachman Street 1944 X Early Ranch 2427 E. Helen Street 1927 X Southwest 2427 E. Mabel Street 1924 X Southwest 2428 E. Drachman Street 1925 X Southwest 2428 E. Helen Street 1928 X Tudor 2428 E. Mabel Street 1932 X Ranch 2430 E. Adams Street 1944 X Ranch 2432 E. Drachman Street 1925 X Southwest 2432 E. Mabel Street 1924 X Bungalow 2433 E. Helen Street 1947 X Contemporary 2433 E. Helen Street 1942 X Ranch 2434 E. Helen Street <td>E53-10</td> <td>2421 E. Drachman Street</td> <td>1941</td> <td>х</td> <td></td> <td></td> <td>Early Ranch</td>	E53-10	2421 E. Drachman Street	1941	х			Early Ranch
2422 E. Drachman Street 1941 X Early Ranch 2422 E. Helen Street 1928 X Southwest 2422 E. Mabel Street 1947 X Ranch 2423 E. Mabel Street 1927 X Southwest 2424 E. Adams Street 1939 X Early Ranch 2427 E. Drachman Street 1944 X Early Ranch 2427 E. Helen Street 1927 X Southwest 2428 E. Helen Street 1924 X Southwest 2428 E. Drachman Street 1925 X Southwest 2428 E. Helen Street 1928 X Tudor 2428 E. Mabel Street 1932 X Ranch 2430 E. Adams Street 1944 X Ranch 2432 E. Drachman Street 1925 X Southwest 2432 E. Mabel Street 1924 X Bungalow 2433 E. Helen Street 1947 X Contemporary 2434 E. Helen Street 1942 X Ranch 2435 E. Mabel Street <td>277-12</td> <td>2421 E. Helen Street</td> <td>1929</td> <td>x</td> <td></td> <td></td> <td>Southwest</td>	277-12	2421 E. Helen Street	1929	x			Southwest
2422 E. Helen Street 1928 X Southwest 2422 E. Mabel Street 1947 X Ranch 2423 E. Mabel Street 1927 X Southwest 2424 E. Adams Street 1939 X Early Ranch 2427 E. Drachman Street 1944 X Early Ranch 2427 E. Helen Street 1927 X Southwest 2428 E. Helen Street 1924 X Southwest 2428 E. Drachman Street 1925 X Southwest 2428 E. Helen Street 1928 X Tudor 2428 E. Mabel Street 1932 X Ranch 2430 E. Adams Street 1932 X Ranch 2432 E. Drachman Street 1925 X Southwest 2432 E. Mabel Street 1924 X Bungalow 2433 E. Drachman Street 1947 X Contemporary 2434 E. Helen Street 1942 X Ranch 2434 E. Helen Street 1942 X Age X 2435 E. Mabel Street 1966 X Southwest 2441 E. Helen Str	90-09	2421 E. Speedway Blvd.	1927	X			Southwest
2422 E. Mabel Street 1947 X Ranch 2423 E. Mabel Street 1927 X Southwest 2424 E. Adams Street 1939 X Early Ranch 2427 E. Drachman Street 1944 X Early Ranch 2427 E. Helen Street 1927 X Southwest 2427 E. Mabel Street 1924 X Southwest 2428 E. Drachman Street 1925 X Southwest 2428 E. Helen Street 1928 X Tudor 2428 E. Mabel Street 1932 X Ranch 2430 E. Adams Street 1944 X Ranch 2432 E. Drachman Street 1925 X Southwest 2432 E. Mabel Street 1924 X Bungalow 2433 E. Drachman Street 1947 X Contemporary 2433 E. Helen Street 1942 X Ranch 2434 E. Helen Street 1942 X Age X 2435 E. Mabel Street 1942 X Age X 2441 E. Helen Street 1942 X Ranch 2442 E. Ma	E66-04	2422 E. Drachman Street	1941	x			Early Ranch
2423 E. Mabel Street 1927 X Southwest 2424 E. Adams Street 1939 X Early Ranch 2427 E. Drachman Street 1944 X Early Ranch 2427 E. Helen Street 1927 X Southwest 2427 E. Mabel Street 1924 X Southwest 2428 E. Drachman Street 1925 X Southwest 2428 E. Helen Street 1932 X Tudor 2428 E. Mabel Street 1932 X Ranch 2430 E. Adams Street 1944 X Ranch 2432 E. Drachman Street 1925 X Southwest 2432 E. Mabel Street 1924 X Bungalow 2433 E. Drachman Street 1947 X Contemporary 2433 E. Helen Street 1942 X Ranch 2434 E. Helen Street 1942 X Age X 2435 E. Mabel Street 1926 X Age X 2444 E. Drachman Street 1926 X Age X 2444 E. Drachman Street 1926 X Southwest	E90-03	2422 E. Helen Street	1928	X			Southwest
2424 E. Adams Street 1939 X Early Ranch 2427 E. Drachman Street 1944 X Early Ranch 2427 E. Helen Street 1927 X Southwest 2427 E. Mabel Street 1924 X Southwest 2428 E. Drachman Street 1925 X Southwest 2428 E. Helen Street 1928 X Tudor 2428 E. Mabel Street 1932 X Ranch 2430 E. Adams Street 1944 X Ranch 2432 E. Drachman Street 1925 X Southwest 2432 E. Mabel Street 1924 X Bungalow 2433 E. Drachman Street 1947 X Contemporary 2433 E. Helen Street 1947 X Ranch 2434 E. Helen Street 1942 X Ranch 2435 E. Mabel Street 1926 X Southwest 2441 E. Helen Street 1942 X Ranch 2442 E. Mabel Street 196 X Age X 2444 E. Drachman Street 1950 X Ranch 2445 E. Drachman Street	E77-02	2422 E. Mabel Street	1947	X			Ranch
2427 E. Drachman Street 1944 X Early Ranch 2427 E. Helen Street 1927 X Southwest 2427 E. Mabel Street 1924 X Southwest 2428 E. Drachman Street 1925 X Southwest 2428 E. Helen Street 1928 X Tudor 2428 E. Mabel Street 1932 X Ranch 2430 E. Adams Street 1944 X Ranch 2432 E. Drachman Street 1925 X Southwest 2432 E. Mabel Street 1924 X Bungalow 2433 E. Drachman Street 1947 X Contemporary 2433 E. Helen Street 1942 X Ranch 2434 E. Helen Street 1972 X Age X 2435 E. Mabel Street 1926 X Southwest 2441 E. Helen Street 1942 X Ranch 2442 E. Mabel Street 1942 X Age X 2444 E. Drachman Street 1950 X Age X 2445 E. Drachman Street 1950 X Southwest	E66-12	2423 E. Mabel Street	1927	X			Southwest
2427 E. Helen Street 1924 X Southwest 2427 E. Mabel Street 1924 X Southwest 2428 E. Drachman Street 1925 X Southwest 2428 E. Helen Street 1928 X Tudor 2428 E. Mabel Street 1932 X 2430 E. Adams Street 1944 X Ranch 2432 E. Drachman Street 1925 X Southwest 2432 E. Mabel Street 1924 X Bungalow 2433 E. Helen Street 1947 X Contemporary 2433 E. Helen Street 1942 X Ranch 2434 E. Helen Street 1972 X Age X 2435 E. Mabel Street 1926 X Southwest 2441 E. Helen Street 1942 X Ranch 2442 E. Mabel Street 1973 X Age X 2444 E. Drachman Street 1926 X Southwest 2445 E. Drachman Street 1950 X Ranch 2447 E. Mabel Street 1926 X Southwest 2450 E. Adams Street 1938 X	53-04	2424 E. Adams Street	1939	x			Early Ranch
2427 E. Mabel Street 1924 X Southwest 2428 E. Drachman Street 1925 X Southwest 2428 E. Helen Street 1928 X Tudor 2428 E. Mabel Street 1932 X 2430 E. Adams Street 1944 X Ranch 2432 E. Drachman Street 1925 X Southwest 2432 E. Mabel Street 1924 X Bungalow 2433 E. Drachman Street 1947 X Contemporary 2433 E. Helen Street 1942 X Ranch 2434 E. Helen Street 1972 X Age X 2435 E. Mabel Street 1926 X Southwest 2441 E. Helen Street 1942 X Ranch 2442 E. Mabel Street 1973 X Age X 2444 E. Drachman Street 1926 X Southwest 2445 E. Drachman Street 1950 X Ranch 2447 E. Mabel Street 1926 X Southwest 2450 E. Adams Street 1938 X Age X 2455 E. Speedway Blvd. 1981	E53-09	2427 E. Drachman Street	1944	х			Early Ranch
2428 E. Drachman Street 1925 X Southwest 2428 E. Helen Street 1928 X Tudor 2428 E. Mabel Street 1932 X 2430 E. Adams Street 1944 X Ranch 2432 E. Drachman Street 1925 X Southwest 2432 E. Mabel Street 1924 X Bungalow 2433 E. Drachman Street 1947 X Contemporary 2433 E. Helen Street 1942 X Ranch 2434 E. Helen Street 1972 X Age X 2435 E. Mabel Street 1926 X Southwest 2441 E. Helen Street 1942 X Ranch 2442 E. Mabel Street 1973 X Age X 2444 E. Drachman Street 1926 X Southwest 2445 E. Drachman Street 1950 X Ranch 2447 E. Mabel Street 1926 X Southwest 2447 E. Mabel Street 1938 X Southwest 2450 E. Adams Street 1938 X Age X	E77-11	2427 E. Helen Street	1927	х			Southwest
2428 E. Helen Street 1928 X Tudor 2428 E. Mabel Street 1932 X 2430 E. Adams Street 1944 X Ranch 2432 E. Drachman Street 1925 X Southwest 2432 E. Mabel Street 1924 X Bungalow 2433 E. Drachman Street 1947 X Contemporary 2433 E. Helen Street 1942 X Ranch 2434 E. Helen Street 1972 X Age X 2435 E. Mabel Street 1926 X Southwest 2441 E. Helen Street 1942 X Ranch 2442 E. Mabel Street 1973 X Age X 2444 E. Drachman Street 1926 X Southwest 2445 E. Drachman Street 1950 X Ranch 2447 E. Mabel Street 1926 X Southwest 2450 E. Adams Street 1938 X Age X 2455 E. Speedway Blvd. 1981 X Age X	E66-11	2427 E. Mabel Street	1924	X			Southwest
2428 E. Mabel Street 1932 X 2430 E. Adams Street 1944 X Ranch 2432 E. Drachman Street 1925 X Southwest 2432 E. Mabel Street 1924 X Bungalow 2433 E. Drachman Street 1947 X Contemporary 2433 E. Helen Street 1942 X Ranch 2434 E. Helen Street 1972 X Age X 2435 E. Mabel Street 1926 X Southwest 2441 E. Helen Street 1942 X Ranch 2442 E. Mabel Street 1973 X Age X 2444 E. Drachman Street 1926 X Southwest 2445 E. Drachman Street 1950 X Ranch 2447 E. Mabel Street 1926 X Southwest 2447 E. Mabel Street 1938 X Spanish Colonion 2450 E. Adams Street 1938 X Spanish Colonion 2455 E. Speedway Blvd. 1981 X Age X	E66-05	2428 E. Drachman Street	1925	х			Southwest
2430 E. Adams Street 1944 X Ranch 2432 E. Drachman Street 1925 X Southwest 2432 E. Mabel Street 1924 X Bungalow 2433 E. Drachman Street 1947 X Contemporary 2433 E. Helen Street 1942 X Ranch 2434 E. Helen Street 1972 X Age X 2435 E. Mabel Street 1926 X Southwest 2441 E. Helen Street 1942 X Ranch 2442 E. Mabel Street 1973 X Age X 2444 E. Drachman Street 1926 X Southwest 2445 E. Drachman Street 1950 X Ranch 2447 E. Mabel Street 1926 X Southwest 2450 E. Adams Street 1938 X Spanish Colonic 2455 E. Speedway Blvd. 1981 X Age X	E90-04	2428 E. Helen Street	1928	x			Tudor
2432 E. Drachman Street 1925 X Southwest 2432 E. Mabel Street 1924 X Bungalow 2433 E. Drachman Street 1947 X Contemporary 2433 E. Helen Street 1942 X Ranch 2434 E. Helen Street 1972 X Age X 2435 E. Mabel Street 1926 X Southwest 2441 E. Helen Street 1942 X Ranch 2442 E. Mabel Street 1973 X Age X 2444 E. Drachman Street 1926 X Southwest 2445 E. Drachman Street 1950 X Ranch 2447 E. Mabel Street 1926 X Southwest 2450 E. Adams Street 1938 X Spanish Colonic 2455 E. Speedway Blvd. 1981 X Age X	E77-03	2428 E. Mabel Street	1932	x			
2432 E. Mabel Street 1924 X Bungalow 2433 E. Drachman Street 1947 X Contemporary 2433 E. Helen Street 1942 X Ranch 2434 E. Helen Street 1972 X Age X 2435 E. Mabel Street 1926 X Southwest 2441 E. Helen Street 1942 X Ranch 2442 E. Mabel Street 1973 X Age X 2444 E. Drachman Street 1926 X Southwest 2445 E. Drachman Street 1950 X Ranch 2447 E. Mabel Street 1926 X Southwest 2450 E. Adams Street 1938 X Spanish Colonion 2455 E. Speedway Blvd. 1981 X Age X	53-05	2430 E. Adams Street	1944	X			Ranch
2433 E. Drachman Street 1947 X Contemporary 2433 E. Helen Street 1942 X Ranch 2434 E. Helen Street 1972 X Age X 2435 E. Mabel Street 1926 X Southwest 2441 E. Helen Street 1942 X Ranch 2442 E. Mabel Street 1973 X Age X 2444 E. Drachman Street 1926 X Southwest 2445 E. Drachman Street 1950 X Ranch 2447 E. Mabel Street 1926 X Southwest 2450 E. Adams Street 1938 X Spanish Colonion 2455 E. Speedway Blvd. 1981 X Age X	E66-06	2432 E. Drachman Street	1925	x			Southwest
2433 E. Helen Street 1942 X Ranch 2434 E. Helen Street 1972 X Age X 2435 E. Mabel Street 1926 X Southwest 2441 E. Helen Street 1942 X Ranch 2442 E. Mabel Street 1973 X Age X 2444 E. Drachman Street 1926 X Southwest 2445 E. Drachman Street 1950 X Ranch 2447 E. Mabel Street 1926 X Southwest 2450 E. Adams Street 1938 X Spanish Coloni 2455 E. Speedway Blvd. 1981 X Age X	E77-04	2432 E. Mabel Street	1924 -	x			Bungalow
2434 E. Helen Street 1972 X Age X 2435 E. Mabel Street 1926 X Southwest 2441 E. Helen Street 1942 X Ranch 2442 E. Mabel Street 1973 X Age X 2444 E. Drachman Street 1926 X Southwest 2445 E. Drachman Street 1950 X Ranch 2447 E. Mabel Street 1926 X Southwest 2450 E. Adams Street 1938 X Spanish Coloni 2455 E. Speedway Blvd. 1981 X Age X	E53-08	2433 E. Drachman Street	1947	X			Contemporary
2435 E. Mabel Street 1926 X Southwest 2441 E. Helen Street 1942 X Ranch 2442 E. Mabel Street 1973 X Age X 2444 E. Drachman Street 1926 X Southwest 2445 E. Drachman Street 1950 X Ranch 2447 E. Mabel Street 1926 X Southwest 2450 E. Adams Street 1938 X Spanish Coloni 2455 E. Speedway Blvd. 1981 X Age X	E77-10	2433 E. Helen Street	1942	x			Ranch
2441 E. Helen Street 1942 X Ranch 2442 E. Mabel Street 1973 X Age X 2444 E. Drachman Street 1926 X Southwest 2445 E. Drachman Street 1950 X Ranch 2447 E. Mabel Street 1926 X Southwest 2450 E. Adams Street 1938 X Spanish Coloni 2455 E. Speedway Blvd. 1981 X Age X	E90-05	2434 E. Helen Street	1972		X Age	X	v
2442 E. Mabel Street 1973 X Age X 2444 E. Drachman Street 1926 X Southwest 2445 E. Drachman Street 1950 X Ranch 2447 E. Mabel Street 1926 X Southwest 2450 E. Adams Street 1938 X Spanish Colonic 2455 E. Speedway Blvd. 1981 X Age X	66-10	2435 E. Mabel Street	1926	X			Southwest
2444 E. Drachman Street 1926 X Southwest 2445 E. Drachman Street 1950 X Ranch 2447 E. Mabel Street 1926 X Southwest 2450 E. Adams Street 1938 X Spanish Coloni 2455 E. Speedway Blvd. 1981 X Age X	E77-09	2441 E. Helen Street	1942	x			Ranch
2445 E. Drachman Street 1950 X Ranch 2447 E. Mabel Street 1926 X Southwest 2450 E. Adams Street 1938 X Spanish Coloni 2455 E. Speedway Blvd. 1981 X Age X	E77-05	2442 E. Mabel Street	1973		X Age	X	
2447 E. Mabel Street 1926 X Southwest 2450 E. Adams Street 1938 X Spanish Colonic 2455 E. Speedway Blvd. 1981 X Age X	E66-07	2444 E. Drachman Street	1926	X			Southwest
2450 E. Adams Street 1938 X Spanish Colonic 2455 E. Speedway Blvd. 1981 X Age X	E53-07	2445 E. Drachman Street	1950	х			Ranch
2455 E. Speedway Blvd. 1981 X Age X	E66-09	2447 E. Mabel Street	1926	х			Southwest
	E53-06	2450 E. Adams Street	1938	X			Spanish Coloni
2500 E. Adams Street 1941 X Pueblo	E90-08	2455 E. Speedway Blvd.	1981		X Age	X	
	54-01	2500 E. Adams Street	1941	X			Pueblo

National Register of Historic Places Continuation Sheet

Section Number ___7_ Page 30

Site	Address	DATE	CONST.		R Eligibility Reason	Rev	Arch'l. Style
	2500 E. Seneca Street	1942/54			Wall	х	Ranch
BE54-14	2501 E. Drachman Street	1941	х				Ranch
BE29-17	2501 E. Elm Street	1964		X	Age	X	
BE34-10	2501 E. Lee Street	1968		X	Age	X	
BE08-16	2501 E. Hampton Street	1948	X				Ranch
BE65-10	2501 E. Mabel Street	1949	X				Ranch
BE09-16	2501 E. Seneca Street	1948	X				Contemporary
BE65-01	2502 E. Drachman Street	1952	X				Amer. Col. Ranch
BE08-01	2502 E. Edison Street	1948	, x				Contemporary
BE01-01	2502 E. Grant Road	1991		X	Age	X	Commercial Box
BE09-01	2502 E. Hampton Street	1952	x				Ranch
BE78-01	2502 E. Mabel Street	1941	X				Territorial
BE20-01	2502-06 E. Linden Street	1977		X	Age	X	
BE54-02	2504 E. Adams Street	1948		Х	Wall	X	Pueblo
BE34-01	2504 E. Elm Street	1976		X	Age	X	
BE44-09	2504 E. Lee Street	1952	x				Ranch
BE65-02	2506 E. Drachman Street	1941	, x				Early Ranch
BE54-13	2507 E. Drachman Street	1946	х				Ranch
BE10-15	2507 E. Linden Street	1952	x	:			Ranch
BE10-02	2508 E. Seneca Street	1955	Х	:			Ranch
BE08-15	2509 E. Hampton Street	1959		X	Age	X	
BE09-15	2509 E. Seneca Street	1952	Х	:			Southwest
BE54-03	2510 E. Adams Street	1943	Х				Pueblo
BE08-02	2510 E. Edison Street	1948	Х	1			Ranch
BE01-02	2510 E. Grant Road	1988		X	Age	X	
BE09-02	2510 E. Hampton Street	1948	Х				Ranch
BE78-02	2510 E. Mabel Street	1941	Х				Ranch
BE10-03	2510-22 E. Señeca Street	1941	Х				Territorial

National Register of Historic Places Continuation Sheet

Section Number ____7__ Page 31

Site	Address	CONST. DATE			Reason	Rev	Arch'l, Style
	2511 E. Speedway Blvd.	1956	 		Age	X	Attil i. Style
	2512 E. Drachman Street	1944	х		6-		Early Ranch
E20-02	2512 E. Linden Street	1945	X				Ranch
E10-14	2513-15 E. Linden Street	1952	Х				Ranch
E65-04	2514 E. Drachman Street	1940	Х				Early Ranch
44-01	2514 E. Lee Street	1946	Х				Southwest
54-12	2515 E. Drachman Street	1944	X				Ranch
78-12	2515 E. Helen Street	1945	Х				Contemporary
20-03	2516 E. Linden Street	1945	X				Ranch
78-03	2516 E. Mabel Street	1948	X				Ranch
)8-14	2517 E. Hampton Street	1948	X				Ranch
20-20	2517 E. Lester Street	1943	X				Pueblo
)9-14	2517 E. Seneca Street	1948	X				Contemporary
0-13	2517-19 E. Linden Street	1952		X	Wall	X	Ranch
5-05	2518 E. Drachman Street	1941	Х				Territorial
)8-03	2518 E. Edison Street	1950	Х				Ranch
)9-03	2518 E. Hampton Street	1948		x	Major remodel		Ranch
9-02	2518 E. Lester Street	1937	X				Territorial
64-11	2519 E. Drachman Street	1944	Х				Ranch
65-09	2519 E. Mabel Street	1939	Х				Ranch
54-04	2520 E. Adams Street	1941	X				Early Ranch
34-02	2 2520 E. Elm Street	1929	Х				Southwest/Ran
89-02	2 2520 E. Helen Street	1946	х				Contemporary
29-03	3 2520 E. Lester Street	1945	Х				Southwest
78-04	2520 E. Mabel Street	1941	X				Territorial
29-16	5a 2521 E. Elm Street, 9 cottage	1939	X				Ranch
29-16	5b 2521 E. Elm Street, 9 cottage	1939	X				Ranch
-16	oc 2521 E. Elm Street, 9 cottage	1939	X				Ranch

National Register of Historic Places Continuation Sheet

Section Number ___7_ Page 32

G!	4.33	CONST.				D	ъ.	A. I.B. Co.I.
	Address	DATE	1E		NE_	Reason	Rev_	Arch'l. Style
	2521 E. Elm Street, 9 cottage	1939		Х				Ranch
	2521 E. Elm Street, 9 cottage	1939		X				Ranch
BE29-16f	2521 E. Elm Street, 9 cottage	1939		X				Ranch
BE29-16	2521 E. Elm Street, 9 cottage	1939		X				Ranch
BE29-16	2521 E. Elm Street, 9 cottage	1939		X				Ranch
BE29-16	2521 E. Elm Street, 9 cottage	1939		X				Ranch
BE78-11	2521 E. Helen Street	1943		X				Ranch
BE44-02	2522 E. Lee Street	1940		X				Southwest
BE01-14	2523-39 E. Edison Street	1952		. X				Contemporary
BE34-03	2524 E. Elm Street	1977			X	Age	x	
BE78-05	2524 E. Mabel Street	1952		X				Ranch
BE54-10	2525 E. Drachman Street	1944		X				Ranch
BE08-13	2525 E. Hampton Street	1947		X				Ranch
BE78-10	2525 E. Helen Street	1941		X				Ranch
BE65-08	2525 E. Mabel Street	1942		X				Ranch
BE09-13	2525 E. Seneca Street	1952			X	Wall	X	Contemporary
BE20-19	2525-27 E. Lester Street	1952		X				Ranch
BE08-04	2526 E. Edison Street	1948		X				Ranch
BE01-03	2526 E. Grant Road	1964			X	Age	x	
BE09-04	2526 E. Hampton Street	1954		х				Contemporary
BE89-03	2526 E. Helen Street	1946		X				Contemporary
BE44-03	2526 E. Lee Street	1942		х				Contemporary
BE34-09	2527 E. Lee Street	1948		.X				Contemporary
BE54-05	2528 E. Adams Street	1941		x				Early Ranch
BE29-04	2528-34 E. Lester Street	1983			X	Age	X	
BE54-06	2530 E. Adams Street	1946		X				Early Ranch
BE34-04	2530 E. Elm Street	1961			Х	Age	X	
BE78-06	2530 E. Mabel Street	1951		Х				Ranch

National Register of Historic Places Continuation Sheet

Section Number ___7_ Page 33

Site	Address	CONST.	NR Eligibili IE C N	_	Reason	Rev	Arch'l. Style
BE54-09	2531 E. Drachman Street	1944	х				Ranch
BE34-08	2531 E. Lee Street	1948	x				Contemporary
BE20-18	2531-33 E. Lester Street	1952		X	Wall	X	Ranch/Bungalow
BE65-06	2532 E. Drachman Street	1948	X				Early Ranch
BE89-04	2532 E. Helen Street	1946	X				Contemporary
BE20-04	2532 E. Linden Street w/ 2536	1952	X				Ranch
BE08-12	2533 E. Hampton Street	1948	x				Ranch
BE78-09	2533 E. Helen Street	1940	1	X	Wall	X	Ranch
BE09-12	2533 E. Seneca Street	1951	X				Ranch
BE29-15	2533-41 E. Elm Street	1956		X	Age	X	
BE08-05	2534 E. Edison Street	1949	X				Ranch
BE09-05	2536 E. Hampton Street	1948	х				Ranch
BE20-05	2536 E. Linden Street w/2532 Linden	1952	X				Ranch
BE54-08	2537 E. Drachman Street	1946	X				Ranch
BE01-12	2537 E. Edison Street	1954	X				Ranch
BE20-17	2537 E. Lester Street	1953	X				Ranch
BE34-05	2538 E. Elm Street	1942	X				Southwest
BE01-13	2539 E. Edison Street	1982		X	Age	\mathbf{X}^{\cdot}	
BE10-12	2539 E. Linden Street	1955	x				Ranch
BE54-07	2540 E. Adams Street	1941	X				Early Ranch
BE08-06	2540 E. Edison Street	1950	X				Ranch
BE01-04	2540 E. Grant Road	1973		X	Age	X	
BE20-06	2540 E. Linden Street	1952	X				Ranch
BE08-11	2541 E. Hampton Street	1947	х				Contemporary
BE09-11	2541 E. Seneca Street	1954	X				Ranch
BE09-06	2542 E. Hampton Street	1947	X				Contemporary
BE10-04	2542-44 E. Seneca Street	1947	X				Contemporary
BE20-16	2543 E. Lester Street	1964		X	Age		X
BE20-07	2544 E. Linden Street	1952		x	Major remodel		Ranch

National Register of Historic Places Continuation Sheet

Section Number ___7_ Page 34

Site	Address	CONST. DATE		Reason	Rev	Arch'l, Style
BE01-11	2545 E. Edison Street	1950	x			Ranch
BE89-06	2545 E. Speedway Blvd.	1997	х	Age	X	
BE89-05	2548 E. Helen Street	1949	X			Ranch
BE08-10	2549 E. Hampton Street	1947	X			Ranch
BE20-15	2549 E. Lester Street	1939	X			Territorial
BE11-11	2549 E. Linden Street	1954	X			Ranch
BE09-10	2549 E. Seneca Street	1948	X			Ranch
BE08-07	2550 E. Edison Street	1957	X	Age	X	
BE01-05	2550 E. Grant Road	1940	$^{\prime}$ X			Commercial Box
BE09-07	2550 E. Hampton Street	1947	X			Contemporary
BE44-04	2550 E. Lee Street	1953	X			Ranch
BE29-05	2550 E. Lester Street	1940	X			Southwest
BE20-08	2550 E. Linden Street	1944	X			Territorial
BE29-06	2554-56 E. Lester Street	1985	X	Age	X	
BE44-05	2555 E. Adams Street	1970	X	Age	X	
BE01-10	2555 E. Edison Street	1952	X			Ranch
BE20-14	2555 E. Lester Street	1938	Х	Wall	X	Territorial
BE20-09	2556 E. Linden Street	1943	X			Spanish Colonial
BE11-21	2556 E. Seneca Street	1941	X			Southwest
BE08-09	2557 E. Hampton Street	1948	X			Ranch
BE09-09	2557 E. Seneca Street	1948	X			Ranch
BE09-08	2558 E. Hampton Street	1956	X	Age	X	
BE29-07	2560-64 E. Lester Street	1985	Х	Age	X	
BE11-01	2560-68 E. Seneca Street	1941-48	X			Transitional
BE29-14	2561 E. Elm Street	1947	X			Ranch
BE01-06	2564 E. Grant Road	1961	· X	Age	X	
BE29-13	2565 E. Elm Street	1940	Х	Wall	X	Ranch
BE01-09	2567 E. Edison Street	1952	X			Ranch
BE29-08	2570 E. Lester Street	1940	X	Wall	X	Ranch

National Register of Historic Places Continuation Sheet

Section Number ____7__ Page 35

C:40	Address	CONST. DATE	NR Eligibility		Dave	Anahii Stula
Site	Address			Reason	Rev	Arch'l. Style
BE43-01	2600 E. Lee Street	1940	X			Pueblo
BE12-01		1946	X			Territorial
BE43-12		1936	X			Southwest
	2601 E. Drachman Street	1939	X			Territorial
	2601 E. Helen Street	1944	X			Ranch
	2601 E. Linden Street	1947	X			Ranch
BE64-13		1941	X			Ranch
BE07-21		1946	X			Ranch
BE88-09	•	1970		Age	Х	
	2601 E. Waverly Street	1951	Х			Ranch
	2602 E. Adams Street	1953	X			Ranch
	2602 E. Drachman Street	1947	X			Southwest
	2602 E. Helen Street	1946	X			Spanish Colonial
BE43-02	2602 E. Lee Street	1940	X			Pueblo
BE79-01	2602 E. Mabel Street	1940	X	Wall	X	Ranch
BE19-01	2602 E. Waverly Street	1947	X			Spanish Colonial
BE02-01	2602-4 E. Grant Road	1938	X			Southwest
BE21-01	2602-4 E. Linden Street	1952	X			Ranch/Bungalow
BE55-13	2603 E. Drachman Street	1989	X	Age	X	
BE35-11	2603 E. Lee Street	1963	X	Age	X	
BE64-02	2604 E. Drachman Street	1942	X	Wall	X	Pueblo
BE43-03	2604 E. Lee Street	1939	X			Southwest
BE55-12	2605 E. Drachman Street	1941	X			Pueblo
BE35-10	2605 E. Lee Street	1963	X	Age	X	
BE88-08	2605-07 E. Speedway Blvd.	1993	X	Age	X	
BE64-03	2606 E. Drachman Street	1938	X			Pueblo
BE02-02	2606 E. Grant Road	1952	X	Major remod	el	
BE43-04	2606 E. Lee Street	1942	X			Pueblo
BE21-02	2606 E. Linden Street	1948	X			Contemporary

National Register of Historic Places Continuation Sheet

Section Number ___7_ Page 36

C!4c	Address		NR Eligibii		Danas-	D	Anabil State
Site	Address	DATE	IE C N	LL	Keason	_KeV	Arch'l. Style
	2606 E. Mabel Street	1940	Х			37	Early Ranch
	2607 E. Adams Street	1992		Х	Age	X	_
	2607 E. Edison Street	1952	X				Contemporary
	2607 E. Helen Street	1941	X				Early Ranch
	2607 E. Lee Street	1939	Х				Vernacular
	2607 E. Seneca Street	1954	Х				Ranch
	2608 E. Adams Street	1955	X				Ranch
	2608 E. Drachman Street	1938		X	Wall	X	Pueblo
	2608 E. Elm Street	1939	X				Ranch
	2609 E. Mabel Street	1941	X				Terr./Art
BE12-15	2609 E. Waverly Street	1950	X				Contemporary
BE64-05	2610 E. Drachman Street	1970		X	Age	X	
BE35-03	2610 E. Elm Street	1955	X				Ranch
BE02-03	2610 E. Grant Road	1942		X	Major remodel		
BE88-02	2610 E. Helen Street	1947	X				Ranch
BE79-03	2610 E. Mabel Street	1941	X				Early Ranch
BE12-02	2610 E. Seneca Street	1951	X				Ranch
BE19-02	2610 E. Waverly Street	1972		X	Age	X	
BE43-10	2611 E. Adams Street	1944	X				National Folk
BE79-14	2611 E. Helen Street	1944	X				Early Ranch
BE19-15	2611 E. Linden Street	1947	X				Contemporary
BE64-06	2612 E. Drachman Street	1938	X				Pueblo
BE35-04	2612 E. Elm Street	1939	X				Southwest
BE28-08	2613 E. Elm Street	1951	X				Territorial
BE79-13	2613 E. Helen Street	1940	X				Ranch
BE64-11	2613 E. Mabel Street	1942	x				Ranch
BE55-03	2614 E. Adams Street	1944	x				Pueblo
BE79-04	2614 E. Mabel Street	1941	x				Early Ranch
BE21-03	2614-16 E. Linden Street	1952		x	Wood fence	X	Ranch/Bungalo

National Register of Historic Places Continuation Sheet

Section Number ___7_ Page 37

Site	Address	CONST.	NR Eligil IE C			Rev	Arch'l. Style
	2615 E. Elm Street	1961			Age	x	
BE43-09	2615 E. Adams Street	1941	x				Pueblo
BE55-11	2615 E. Drachman Street	1939	X				Ranch
BE28-01	2615 E. Elm Street	1982		X	Age	x	
BE35-08	2615 E. Lee Street	1942	X				Contemporary
BE88-03	2616 E. Helen Street	1952	X				Contemporary
BE19-14	2617 E. Linden Street	1946	X				Ranch
BE12-14	2617 E. Waverly Street	1953	X				Contemporary
BE79-05	2618 E. Mabel Street	1940	X				Early Ranch
BE12-03	2618 E. Seneca Street	1947	X				Contemporary
BE19-03	2618 E. Waverly Street	1947	X				Ranch
BE43-08	2619 E. Adams Street	1940	X				Pueblo
BE79-12	2619 E. Helen Street	1942		X	Wall	X	Ranch
BE64-10	2619 E. Mabel Street	1941	X				Territorial
BE07-19	2619 E. Seneca Street	1945	X				Ranch
BE55-04	2620 E. Adams Street	1944	X				Pueblo
BE43-05	2620 E. Lee Street	1941	x				Pueblo
BE43-07	2621 E. Adams Street	1940	X				National Folk
BE28-02	2621 E. Elm Street	1955	X				
BE07-01	2622 E. Edison Street	1990		X	Age	X	
BE28-07	2623 E. Elm Street	1952	X				Ranch
BE55-10	2625 E. Drachman Street	1944	X				Ranch
BE02-17	2625 E. Edison Street	1939		X	Major remodel		
BE79-11	2625 E. Helen Street	1946	x				Ranch
BE19-13	2625 E. Linden Street	1947	X				Ranch
BE64-09	2625 E. Mabel Street	1946	X				Ranch
BE07-18	2625 E. Seneca Street	1947	X				Ranch
BE12-13	2625 E. Waverly Street	1948	X				Ranch
BE88-04	2626 E. Helen Street	1949	X				Ranch

National Register of Historic Places Continuation Sheet

Section Number ___7_ Page 38

Site	Address	CONST. DATE	NR Eligibilit		Rev	Arch'l. Style
	2626 E. Lee Street	1954		Major remo	del	·
BE79-06	2626 E. Mabel Street	1941	х			Ranch
BE12-04	2626 E. Seneca Street	1947	X			Contemporary
BE19-04	2626 E. Waverly Street	1947	x			Ranch
BE21-04	2626-28 E. Linden Street	1952	X			Ranch/Bungalow
BE55-05	2628 E. Adams Street	1954	X			Ranch
BE07-02	2628 E. Edison Street	1965	>	(Age	X	
BE02-16	2631 E. Edison Street	1962	>	K Age	X	
BE79-10	2631 E. Helen Street	1944	X			Ranch
BE64-08	2631 E. Mabel Street	1941	X			Southwest
BE07-17	2631 E. Seneca Street	1941	X			Southwest/Pueblo
BE07-03	2632 E. Edison Street	1953	X			Pueblo
BE79-07	2632 E. Mabel Street	1944	X			Ranch
BE55-06	2636 E. Adams Street	1955	X			Ranch
BE88-05	2636 E. Helen Street	1947	X			Ranch
BE55-07	2640 E. Adams Street	1954	X			Ranch
BE21-05	2640-44 E. Linden Street w/	1948	X			Contemporary
BE88-06	2644 E. Helen Street	1948	X			Contemporary
BE55-09	2645 E. Drachman Street	1944	X			Territorial
BE88-07	2645 E. Speedway Blvd.	1977	2	X Age	X	
BE64-07	2648 E. Drachman Street	1941	X			Southwest
BE55-08	2649 E. Drachman Street	1939	X			Ranch
BE35-07	2649 E. Lee Street	1961	. 2	X Age	X	
BE56-12	2701 E. Drachman Street	1939	X			Ranch
BE02-15	2701 E. Edison Street	1950	X			Territorial
BE28-06	2701 E. Elm Street	1948	X			Contemporary
BE80-12	2701 E. Helen Street	1937	X			Pueblo
BE19-12	2701 E. Linden Street	1947	X			Ranch
BE63-12	2701 E. Mabel Street	1940	X			Ranch

National Register of Historic Places Continuation Sheet

Section Number ____7_ Page 39

614-	A 3 3		NR Eligibil		D	D	Amahili Chala
Site	Address	DATE	IE C N	NE_	Reason	_Rev_	Arch'l. Style
	2701 E. Seneca Street	1942	Х				Unknown
	2701 E. Speedway Blvd.	1986		X	Age	X	
	2701 E. Waverly Street	1948	X				Ranch
	2702 E. Drachman Street	1939	X				Pueblo
	2702 E. Adams Street	1948	X				Early Ranch
BE07-04	2702 E. Edison Street	1977		Χ.	Age	X	Southwest
BE87-01	2702 E. Helen Street	1940	X				Ranch
BE80-01	2702 E. Mabel Street	1947	X				Contemporary
BE12-05	2702 E. Seneca Street	1951	X				Ranch
BE19-05	2702 E. Waverly Street	1947	X				Ranch
BE21-06	2702-06 E. Linden Street w/ 2640-44	1948	X				Contemporary
BE02-04	2702-8 E. Grant Road	1941/63		X	Major remodel		
BE28-06	2703 E. Elm Street	1948	X				Ranch
BE63-11	2703 E. Mabel Street	1940		X	Wall	X	Ranch
BE02-14	2703-7 E. Edison Street	1953		X	Major remodel		Pueblo
BE63-02	2704 E. Drachman Street	1940	X				Pueblo
BE36-01	2704 E. Elm Street	1939	X				Ranch
BE80-11	2705 E. Helen Street	1937	X				Ranch w/Bung.
BE36-11	2705 E. Lee Street	1969		Χ.	Age	X	
BE21-14	2705 E. Lester Street	1940		X '	Wall	X	Unknown
BE63-10	2705 E. Mabel Street	1941	X				Territorial
BE36-02	2706 E. Elm Street	1944	X				Span. Col. Ranch
BE80-02	2706 E. Mabel Street	1939	X				Ranch
BE42-09	2707 E. Adams Street	1953	x				Ranch
BE28-06	2707 E. Elm Street	1948	X				Territorial
BE07-05	2708 E. Edison Street	1974		X .	Age	X	Southwest
BE36-03	2708 E. Elm Street	1947		x '	Wall	X	Contemporary
BE87-02	2708 E. Helen Street	1944	X				Early Ranch
BE80-03	2708 E. Mabel Street	1938	X				Ranch

National Register of Historic Places Continuation Sheet

Section Number ___7_ Page 40

BE56-11	2709 E. Drachman Street	1939		X				Ranch
		CONST.	NR	Eligit	-			
Site	Address	DATE	IE_	_C	NE	Reason	Rev	Arch'l. Style
BE28-06	2709 E. Elm Street	1948		X				Contemporary
BE63-08	2709 E. Mabel Street	1940		X				Ranch
BE12-11	2709 E. Waverly Street	1950		X				Contemporary
BE56-02	2710 E. Adams Street	1938		X				Pueblo
BE80-04	2710 E. Mabel Street	1942		X				Ranch
BE12-06	2710 E. Seneca Street	1951			X	Carport addn.		Ranch
BE19-06	2710 E. Waverly Street	1951		X				Contemporary
BE28-06	2711 E. Elm Street	1948		X				Contemporary
BE80-10	2711 E. Helen Street	1937		X				Territorial
BE36-10	2711 E. Lee Street	1958			X	Age	X	
BE19-11	2711 E. Linden Street	1948		X				Ranch
BE63-03	2712 E. Drachman Street	1937		X				Pueblo
BE63-04	2714 E. Drachman Street	1939		X				Span. Col. Ranch
BE36-04	2714 E. Elm Street	1940		X				Vernacular
BE02-05	2714-18 E.Grant Road	1934/39		X				Southwest
BE42-08	2715 E. Adams Street	1956			X	Age	Х	
BE28-06	2715 E. Elm St. (west half of 28-06b)							
BE80-09	2715 E. Helen Street	1959			X	Age	X	
BE07-15	2715 E. Seneca Street	1938		X				Vernacular
BE56-03	2716 E. Adams Street	1939		X				Early Ranch
BE87-03	2716 E. Helen Street	1939		X				Early Ranch
BE42-1b	2716 E. Lee Street	1956			X	Age	X	
BE28-06	2717 E. Elm Street	1948		X				Contemporary
BE12-10	2717 E. Waverly Street	1947		X				Ranch
BE19-07	2718 E. Waverly Street	1947			X	Wall	X	Ranch
BE21-07	2718-20 E. Linden Street	1947		X				Contemporary
BE42-07	2719 E. Adams Street	1959			X	Age	X	
BE28-06	2719 E. Elm Street	1948		X				Contemporary

United States Department of the Interior

National Park Service

National Register of Historic Places Continuation Sheet

Section Number ___7_ Page 41

BE21-13	2719 E. Lester Street	1957		X	Age	x	
Site	Address	CONST. DATE	NR Eligit IE C		Reason	Rev	Arch'l. Style
BE19-10	2719 E. Linden Street	1947	x				Ranch
BE63-09	2719 E. Mabel Street	1941	x				Ranch
BE07-14	2719 E. Seneca Street	1950	x				Contemporary
BE02-13	2719-21 E. Edison Street	1952	X				Ranch
BE87-04	2720 E. Helen Street	1944	x				Early Ranch
BE42-02	2720 E. Lee Street	1947	x				Territorial
BE12-07	2720 E. Seneca Street	1946	X				Ranch
BE56-10	2721 E. Drachman Street	1940	X				Territorial
BE87-09	2721 E. Speedway Blvd.	1964		X	Age	X	
BE56-09	2723 E. Drachman Street	1939	X				Ranch
BE28-06	2723 E. Elm Street, attached to 2715	1949	X				Contemporary
BE19-09	2723 E. Linden Street	1951		X	Porch infill;		Ranch
BE21-08	2724-26 E. Linden Street	1947	X				Ranch
BE42-06	2725 E. Adams Street	1947	X				Ranch
BE02-12	2725 E. Edison Street	1941/69		X	Wall	X	
BE28-06	2725 E. Elm Street	1948	X				Contemporary
BE80-08	2725 E. Helen Street	1947	X				Ranch
BE36-09	2725 E. Lee Street	1948	X				Ranch
BE21-12	2725 E. Lester Street	1947	X				Ranch
BE87-08	2725 E. Speedway Blvd.	1989		X	Age	X	
BE12-09	2725 E. Waverly Street	1969		X	Age	X	
BE42-03	2726 E. Lee Street	1948	X				Ranch
BE12-08	2726 E. Seneca Street	1947	X				Ranch/Contempor
BE19-08	2726 E. Waverly Street	1953		X	Wail	X	Ranch
BE02-06	2726-34 E. Grant Road	1949	X				Commercial Box
BE56-08	2727 E. Drachman Street	1939	X				Territorial
BE28-06	2727 E. Elm Street	1948	X				Ranch
BE87-05	2728 E. Helen Street	1939	X				Early Ranch

United States Department of the Interior

National Park Service

National Register of Historic Places Continuation Sheet

Section Number 7 Page 42

BE21-09	2730-32 E. Linden Street	1947		X				Ranch
o.		CONST.					n	A
Site	Address	DATE	IE_C		NE_	Reason	Rev	Arch'l. Style
	2731 E. Elm Street	1950		X				Ranch
	2732 E. Helen Street	1939		X				Early Ranch
	2732 E. Lee Street	1957				Age	X	
	2733 E. Elm Street	1959			X	Age	X	
	2733 E. Mabel Street	1948		X				Spanish Colonial
	2736-38 E. Linden Street	1947		X				Contemporary
	2737 E. Drachman Street	1944		X				Ranch
	2737 E. Helen St/1215 N. TreatAve	1941		X				Early Ranch
	2737 E. Speedway Blvd.	1961			X	Age	X	
BE56-04	2738 E. Adams Street	1938		X				Southwest
BE80-05	2742 E. Mabel Street	1938		X				Spanish Colonial
BE56-05	2744 E. Adams Street	1940		X				Early Ranch
BE56-06	2748 E. Adams Street	1937		X				Pueblo
BE63-05	2748 E. Drachman Street	1944		X				Territorial
BE63-06	2754 E. Drachman Street	1953		X				Ranch
BE57-01	2800 E. Adams Street	1938		X				Early Ranch
BE86-01	2800 E. Helen Street	1946		X				Early Ranch
BE57-13	2801 E. Drachman Street	1941		X				Ranch
BE27-12	2801 E. Elm Street	1942			X	Wall	X	Ranch
BE81-13	2801 E. Helen Street	1939		X				Ranch
BE22-12	2801 E. Lester Street	1940		X				Ranch
BE18-12	2801 E. Linden Street	1948			X	Porch infill		Ranch
BE62-12	2801 E. Mabel Street	1942		X				Ranch
BE06-26	2801 E. Seneca Street	1966			X	Age	X	
BE86-12	2801 E. Speedway Blvd.	1980			X	Age	X	
BE37-15	2801-03 E. Lee Street	1941		X				Contemporary
BE62-01	2802 E. Drachman Street	1947			X	Wall	X	Ranch
BE06-01	2802 E. Edison Street	1943			X	Major remodel		

National Register of Historic Places Continuation Sheet

Section Number ___7__ Page 43

BE37-01	2802 E. Elm Street	1941		X				Pueblo
Site	Address	CONST. DATE	NR IE	Eligil C_	_	Reason	Rev	Arch'l. Style
BE03-02	2802 E. Grant Road	1960			X	Age	X	
BE41-01	2802 E. Lee Street	1956			X	Age	X	
BE27-01	2802 E. Lester Street	1948			X	Porch infill		Ranch
BE22-01	2802 E. Linden Street	1949		X				Early Ranch
BE81-01	2802 E. Mabel Street	1945		X				Ranch
BE13-01	2802 E. Seneca Street	1967			X	Age	X	
BE18-01	2802 E. Waverly Street	1947		X				Ranch
BE57-12	2803 E. Drachman Street	1940		X				Early Ranch
BE62-11	2803 E. Mabel Street	1955		X				Ranch
BE57-02	2804 E. Adams Street	1940		X				Territorial
BE62-02	2804 E. Drachman Street	1940		X				Early Ranch
BE37-02	2804 E. Elm Street	1943			X	Wall	X	Pueblo
BE57-11	2805 E. Drachman Street	1938		X				Early Ranch
BE03-20	2805 E. Edison Street	1944			X	Major remode	l	
BE27-11	2805 E. Elm Street	1947		X				Ranch
BE37-14	2805 E. Lee Street	1947		X				Pueblo
BE22-11	2805 E. Lester Street	1951		X				Ranch
BE18-11	2805 E. Linden Street	1946		X				Ranch
BE62-03	2806 E. Drachman Street	1938		Х				Early Ranch
BE37-03	2806 E. Elm Street	1939		X				Southwest
BE41-03	2806 E. Lee Street	1941		X				Southwest
BE27-02	2806 E. Lester Street	1940		X				Ranch
BE22-02	2806 E. Linden Street	1950		X				Ranch
BE13-02	2806 E. Seneca Street	1955			X	Major Addn.		
BE18-02	2806 E. Waverly Street	1947		X				Ranch
BE57-10	2807 E. Drachman Street	1939		X				Early Ranch
BE37-13	2807 E. Lee Street	1938		X				Pueblo
BE06-25	2807 E. Seneca Street	1965			X	Age	X	

National Register of Historic Places Continuation Sheet

Section Number ___7_ Page 44

CONST. NR Eligibility Site Address DATE IE C NE Reason Rev Arch'l.	Style
	Style
BE13-11 2807 E. Waverly Street 1952 X Ranch	
BE57-03 2808 E. Adams Street 1939 X Early Ra	anch
BE62-04 2808 E. Drachman Street 1937 X Territori	al
BE06-02 2808 E. Edison Street 1940 X Modern addn. Pueblo	
BE86-02 2808 E. Helen Street 1984 X Age X	
BE41-02 2808 E. Lee Street 1953 X Ranch	
BE81-02 2808 E. Mabel Street 1944 X Ranch	
BE27-10 2809 E. Elm Street 1950 X Wall X Ranch	
BE81-12 2809 E. Helen Street 1948 X Ranch	
BE22-10 2809 E. Lester Street 1946 X Stucco Vernacu	lar
BE18-10 2809 E. Linden Street 1946 X Ranch	
BE06-24 2809 E. Seneca Street 1975 X Age X	
BE13-10 2809 E. Waverly Street 1947 X Ranch	
BE41-04 2810 E. Lee Street 1940 X windows;stucco Pueblo	
BE27-03 2810 E. Lester Street 1951 X Ranch	
BE22-03 2810 E. Linden Street 1946 X Ranch	
BE13-03 2810 E. Seneca Street 1952 X Ranch	
BE18-03 2810 E. Waverly Street 1947 X Ranch	
BE41-10 2811 E. Adams Street 1941 X Territori	al
BE57-09 2811 E. Drachman Street 1941 X Early Ra	anch
BE06-23 2811 E. Seneca Street 1938 X Vernacu	lar
BE41-05 2812 E. Lee Street 1941 X Pueblo	
BE41-09 2813 E. Adams Street 1944 X Pueblo	
BE27-09 2813 E. Elm Street 1942 X Vernacu	lar
BE37-12 2813 E. Lee Street 1943 X Pueblo	
BE22-09 2813 E. Lester Street 1947 X Ranch	
BE18-09 2813 E. Linden Street 1940 X Ranch	
BE13-09 2813 E. Waverly Street 1947 X Ranch	

:-86)

United States Department of the Interior

National Park Service

National Register of Historic Places Continuation Sheet

Section Number ____7__ Page 45

BE62-05	2814 E. Drachman Street	1941	Х		Ranch
C:4a	4.3.3		NR Eligibility		Amahil Chala
Site	Address	DATE	IE C NE	Reason Rev	Arch'l. Style
	2814 E. Edison Street	1941	X		Southwest
	2814 E. Lester Street	. 1947	Х		Contemporary
	2814 E. Linden Street	1941	X		Territorial
	2814 E. Seneca Street	1952	X		Ranch
	2814 E. Waverly Street	1946	X		Ranch
	2815 E. Mabel Street	1940	Х		Ranch
	2815 E. Seneca Street	1946	X		Ranch
	2816 E. Helen Street	1941	X		Southwest
	2817 E. Elm Street	1951	X		Ranch
	2817 E. Helen Street	1940	X		Ranch
	2817 E. Lester Street	1947	Х	Stucco; windows	Ranch
	2817 E. Linden Street	1949	X		Ranch
BE13-08	2817 E. Waverly Street	1952	X	Alum. siding	Ranch
BE62-06	2818 E. Drachman Street	1940	X		Spanish Colonial
BE27-05	2818 E. Lester Street	1940	X		Ranch
BE22-05	2818 E. Linden Street	1954	X		Ranch
BE18-05	2818 E. Waverly Street	1947	X		Ranch
BE03-19	2819 E. Edison Street	1953	X		Ranch
BE06-21	2819 E. Seneca Street	1946	X		Ranch
BE57-04	2820 E. Adams Street	1942	X		Ranch
BE06-04	2820 E. Edison Street	1948	X		Southwest
BE86-04	2820 E. Helen Street	1938	X		Early Ranch
BE13-05	2820 E. Seneca Street	1952	X		Ranch
BE57-08	2821 E. Drachman Street	1938	X		Ranch
BE27-07	2821 E. Elm Street	1954	X		Territorial
BE81-10	2821 E. Helen Street	1953	X		Ranch
BE22-07	2821 E. Lester Street	1940	X		Pueblo
- 07	2821 F. Linden Street	1942	X		Ranch

National Register of Historic Places Continuation Sheet

Section Number ____7__ Page 46

CONST. NR Eligibility DATE IE C NE Reason Rev Arch'l. Style
8E22-06 2822 E. Linden Street 1948 X Territorial 8E13-06 2822 E. Seneca Street 1957 X Age X 8E18-06 2822 E. Waverly Street 1941 X Ranch 8E86-10 2823-27 E. Speedway Blvd. 1973 X Age X 8E87-05 2824 E. Adams Street 1938 X Southwest 8E86-05 2824 E. Helen Street 1938 X Early Ranch 8E81-03 2824 E. Mabel Street 1937 X Ranch 8E03-18 2825 E. Edison Street 1943 X Southwest 8E03-11 2825 E. Lee Street 1955 X Contemporary 8E06-05 2826 E. Edison Street 1941 X Southwest 8E37-11 2825 E. Lee Street 1955 X Contemporary 8E06-05 2826 E. Elm Street 1951 X Ranch 8E41-08 2827 E. Adams Street 1970 X Age X 8E41-08 2828 E. Helen Street 1938 X Early Ranch 3E57-06 2830 E. Adams Street
SE13-06 2822 E. Seneca Street 1957
8E18-06 2822 E. Waverly Street 1941 X Ranch 8E86-10 2823-27 E. Speedway Blvd. 1973 X Age X 8E57-05 2824 E. Adams Street 1938 X Southwest 8E86-05 2824 E. Helen Street 1938 X Early Ranch 8E81-03 2824 E. Mabel Street 1937 X Ranch 8E03-18 2825 E. Edison Street 1943 X Southwest 8E37-11 2825 E. Lee Street 1955 X Contemporary 8E06-05 2826 E. Edison Street 1941 X Southwest 8E37-04 2826 E. Elm Street 1951 X Ranch 8E41-08 2827 E. Adams Street 1970 X Age X E86-06 2828 E. Helen Street 1938 X Early Ranch 3E57-06 2830 E. Adams Street 1947 X Ranch 3E1-04 2830 E. Adams Street 1940 X Wall X Spanish Colonia 3E1-07 2831 E. Adams Street 1940 X Wall X Spanish Colonia
8E86-10 2823-27 E. Speedway Blvd. 1973 X Age X 8E87-05 2824 E. Adams Street 1938 X Early Ranch 8E86-05 2824 E. Helen Street 1938 X Ranch 8E81-03 2824 E. Mabel Street 1937 X Ranch 8E03-18 2825 E. Edison Street 1943 X Southwest 8E37-11 2825 E. Lee Street 1955 X Contemporary 8E06-05 2826 E. Edison Street 1941 X Southwest 8E37-04 2826 E. Elm Street 1951 X Ranch 8E41-08 2827 E. Adams Street 1970 X Age X 8E41-08 2828 E. Helen Street 1938 X Early Ranch 3E57-06 2830 E. Adams Street 1947 X Ranch 3E1-04 2830 E. Mabel Street 1940 X Wall X Spanish Colonia 41-07 2831 E. Edison Street 1949/64 X Ranch 1-09 2831
3E57-05 2824 E. Adams Street 1938 X Southwest 3E86-05 2824 E. Helen Street 1938 X Early Ranch 3E81-03 2824 E. Mabel Street 1937 X Ranch 3E03-18 2825 E. Edison Street 1943 X Southwest 3E37-11 2825 E. Lee Street 1955 X Contemporary 3E06-05 2826 E. Edison Street 1941 X Southwest 3E37-04 2826 E. Elm Street 1951 X Ranch 3E41-08 2827 E. Adams Street 1970 X Age X E86-06 2828 E. Helen Street 1938 X Early Ranch E37-06 2830 E. Adams Street 1947 X Ranch :81-04 2830 E. Mabel Street 1940 X Wall X Spanish Colonia 41-07 2831 E. Edison Street 1940 X Wall X Ranch 1-09 2831 E. Edison Street 1940 X Contemporary 3-20 2831 E. Helen Street 1941 X Carport Infill
BE86-05 2824 E. Helen Street 1938 X Early Ranch BE81-03 2824 E. Mabel Street 1937 X Ranch BE03-18 2825 E. Edison Street 1943 X Southwest BE37-11 2825 E. Lee Street 1955 X Contemporary BE06-05 2826 E. Edison Street 1941 X Southwest BE37-04 2826 E. Elm Street 1951 X Ranch BE41-08 2827 E. Adams Street 1970 X Age X E86-06 2828 E. Helen Street 1938 X Early Ranch E37-06 2830 E. Adams Street 1947 X Ranch E31-04 2830 E. Mabel Street 1940 X Wall X Spanish Colonia 41-07 2831 E. Adams Street 1952 X Contemporary 13-17 2831 E. Edison Street 1949/64 X Ranch 1-09 2831 E. Belien Street 1941 X Carport Infill Ranch -06 2832 E. Edison Street 1948 X Alum. Siding Contemp
BE81-03 2824 E. Mabel Street 1937 X Ranch BE03-18 2825 E. Edison Street 1943 X Southwest BE37-11 2825 E. Lee Street 1955 X Contemporary BE06-05 2826 E. Edison Street 1941 X Southwest BE37-04 2826 E. Elm Street 1951 X Ranch BE41-08 2827 E. Adams Street 1970 X Age X E86-06 2828 E. Helen Street 1938 X Early Ranch E37-06 2830 E. Adams Street 1947 X Ranch 181-04 2830 E. Mabel Street 1940 X Wall X Spanish Colonia 41-07 2831 E. Adams Street 1952 X Contemporary 13-17 2831 E. Edison Street 1949/64 X Ranch 1-09 2831 E. Helen Street 1941 X Carport Infill Ranch 1-20 2832 E. Edison Street 1941 X Carport Infill Ranch -05 2832 E. Elm Street 1948 X Alum. Siding
3E03-18 2825 E. Edison Street 1943 X Southwest 3E37-11 2825 E. Lee Street 1955 X Contemporary 3E06-05 2826 E. Edison Street 1941 X Southwest 3E37-04 2826 E. Elm Street 1951 X Ranch 3E41-08 2827 E. Adams Street 1970 X Age X E86-06 2828 E. Helen Street 1938 X Early Ranch 3E57-06 2830 E. Adams Street 1947 X Ranch 3E1-04 2830 E. Mabel Street 1940 X Wall X Spanish Colonia 41-07 2831 E. Adams Street 1952 X Contemporary 13-17 2831 E. Edison Street 1949/64 X Ranch 1-09 2831 E. Helen Street 1941 X Carport Infill Ranch 5-20 2832 E. Edison Street 1952 X Ranch -06 2832 E. Elim Street 1948 X Alum. Siding Contemporary
3E37-11 2825 E. Lee Street 1955 X Contemporary 3E06-05 2826 E. Edison Street 1941 X Southwest 3E37-04 2826 E. Elm Street 1951 X Ranch 3E41-08 2827 E. Adams Street 1970 X Age X E86-06 2828 E. Helen Street 1938 X Early Ranch E57-06 2830 E. Adams Street 1947 X Ranch 381-04 2830 E. Mabel Street 1940 X Wall X Spanish Colonia 41-07 2831 E. Adams Street 1952 X Contemporary 13-17 2831 E. Edison Street 1949/64 X Ranch 1-09 2831 E. Helen Street 1941 X Carport Infill Ranch 5-20 2831 E. Seneca Street 1941 X Carport Infill Ranch -06 2832 E. Edison Street 1952 X Alum. Siding Contemporary
3E06-05 2826 E. Edison Street 1941 X Southwest 3E37-04 2826 E. Elm Street 1951 X Ranch 3E41-08 2827 E. Adams Street 1970 X Age X E86-06 2828 E. Helen Street 1938 X Early Ranch E37-06 2830 E. Adams Street 1947 X Ranch 181-04 2830 E. Mabel Street 1940 X Wall X Spanish Colonia 41-07 2831 E. Adams Street 1952 X Contemporary 13-17 2831 E. Edison Street 1949/64 X Ranch 1-09 2831 E. Helen Street 1941 X Carport Infill Ranch 3-20 2831 E. Seneca Street 1941 X Carport Infill Ranch -06 2832 E. Edison Street 1952 X Alum. Siding Contemporary
3E37-04 2826 E. Elm Street 1951 X Ranch 3E41-08 2827 E. Adams Street 1970 X Age X E86-06 2828 E. Helen Street 1938 X Early Ranch E57-06 2830 E. Adams Street 1947 X Ranch 381-04 2830 E. Mabel Street 1940 X Wall X Spanish Colonia 41-07 2831 E. Adams Street 1952 X Contemporary 13-17 2831 E. Edison Street 1949/64 X Ranch 1-09 2831 E. Helen Street 1941 X Carport Infill Ranch 5-20 2831 E. Seneca Street 1941 X Carport Infill Ranch -06 2832 E. Edison Street 1952 X Ranch -05 2832 E. Elm Street 1948 X Alum. Siding Contemporary
3E41-08 2827 E. Adams Street 1970 X Age X E86-06 2828 E. Helen Street 1938 X Early Ranch E57-06 2830 E. Adams Street 1947 X Ranch 381-04 2830 E. Mabel Street 1940 X Wall X Spanish Colonia 41-07 2831 E. Adams Street 1952 X Contemporary 03-17 2831 E. Edison Street 1949/64 X Ranch 1-09 2831 E. Helen Street 1941 X Carport Infill Ranch 5-20 2831 E. Seneca Street 1941 X Carport Infill Ranch -06 2832 E. Edison Street 1952 X Alum. Siding Contemporary
E86-06 2828 E. Helen Street 1938 X Early Ranch 257-06 2830 E. Adams Street 1947 X Ranch 381-04 2830 E. Mabel Street 1940 X Wall X Spanish Colonia 41-07 2831 E. Adams Street 1952 X Contemporary 03-17 2831 E. Edison Street 1949/64 X Ranch 1-09 2831 E. Helen Street 1941 X Carport Infill Ranch 5-20 2831 E. Seneca Street 1941 X Carport Infill Ranch -06 2832 E. Edison Street 1952 X Alum. Siding Contemporary
257-06 2830 E. Adams Street 1947 X Ranch 381-04 2830 E. Mabel Street 1940 X Wall X Spanish Colonia 41-07 2831 E. Adams Street 1952 X Contemporary 03-17 2831 E. Edison Street 1949/64 X Ranch 1-09 2831 E. Helen Street 1941 X Ranch 5-20 2831 E. Seneca Street 1941 X Carport Infill Ranch -06 2832 E. Edison Street 1952 X Alum. Siding Contemporary
181-04 2830 E. Mabel Street 1940 X Wall X Spanish Colonia 41-07 2831 E. Adams Street 1952 X Contemporary 03-17 2831 E. Edison Street 1949/64 X Ranch 1-09 2831 E. Helen Street 1941 X Ranch 5-20 2831 E. Seneca Street 1941 X Carport Infill Ranch -06 2832 E. Edison Street 1952 X Ranch -05 2832 E. Elm Street 1948 X Alum. Siding Contemporary
41-07 2831 E. Adams Street 1952 X Contemporary 03-17 2831 E. Edison Street 1949/64 X Ranch 1-09 2831 E. Helen Street 1941 X Carport Infill Ranch 5-20 2831 E. Seneca Street 1941 X Carport Infill Ranch -06 2832 E. Edison Street 1952 X Ranch -05 2832 E. Elm Street 1948 X Alum. Siding Contemporary
13-17 2831 E. Edison Street 1949/64 X Ranch 1-09 2831 E. Helen Street 1941 X Ranch 5-20 2831 E. Seneca Street 1941 X Carport Infill Ranch -06 2832 E. Edison Street 1952 X Ranch -05 2832 E. Elm Street 1948 X Alum. Siding Contemporary
1-09 2831 E. Helen Street 1941 X Ranch 5-20 2831 E. Seneca Street 1941 X Carport Infill Ranch -06 2832 E. Edison Street 1952 X Ranch -05 2832 E. Elm Street 1948 X Alum. Siding Contemporary
5-20 2831 E. Seneca Street 1941 X Carport Infill Ranch -06 2832 E. Edison Street 1952 X Ranch -05 2832 E. Elm Street 1948 X Alum. Siding Contemporary
-06 2832 E. Edison Street 1952 X Ranch -05 2832 E. Elm Street 1948 X Alum. Siding Contemporary
-05 2832 E. Elm Street 1948 X Alum. Siding Contemporary
,
07 2832 E. Helen Street 1938 X Early Ranch
)9 2833 E. Mabel Street 1939 X Wall X Pueblo
4 2834 E. Grant Road 1952/46 X Major remodel
7 2836 E. Adams Street 1954 X Ranch
2837 E. Edison Street 1943 X Southwest
2838 E. Edison Street 1947 X Ranch

National Register of Historic Places Continuation Sheet

Section Number ____7__ Page 47

BE37-06	2838 E. Elm Street	1948			X	Wall	X	Ranch
G*4		CONST.		-	-		D	
Site	Address	DATE	IE_	_C		Reason	Rev	
	2839 E. Mabel Street	1939				Wall	X	Territorial
	2840 E. Mabel Street	1944		X				Territorial
BE03-15	2843 E. Edison Street	1944				Major remodel		
BE06-08	2844 E. Edison Street	1950		X				Contemporary
BE81-08	2845 E. Helen Street	1951		X				Ranch
BE62-07	2845 E. Mabel Street	1959			X	Age	X	
BE86-08	2845 E. Speedway Blvd.	1963			X	Age	X	
BE03-14	2849 E. Edison Street	1955		X				Southwest
BE37-10	2849 E. Lee Street	1938		X				Southwest
BE41-06	2850 E. Lee Street	1941		X				Pueblo
BE03-05	2854 E. Grant Road	1954			X	Major remodel		
BE03-06	2874-80 E. Grant Road	1946			X	Major remodel		
BE58-01	2900 E. Adams Street	1939		X				Pueblo
BE38-01	2900 E. Elm Street	1939			X	Major remodel		Contemporary
BE26-01	2900 E. Lester Street	1940			X	Alum. Siding		Ranch
BE14-01	2900 E. Seneca Street	1949		Х				Ranch
BE40-10	2901 E. Adams Street	1938		Х				Pueblo
BE58-14	2901 E. Drachman Street	1944		X				Ranch
BE26-14	2901 E. Elm Street	1940		Х				Ranch
BE82-11	2901 E. Helen Street	1949		х				Contemporary
BE23-14	2901 E. Lester Street	1939		х				Vernacular
	2901 E. Linden Street	1950		х				Ranch
	2901 E. Mabel Street	1941		X				Territorial
	2901 E. Seneca Street	1958				Age	x	
	2901 E. Waverly Street	1950				Wrought Iron		Ranch
	2902 E. Drachman Street	1938		х		3		Southwest
	2902 E. Grant Road	1941		X				Territorial
	2902 E. Helen Street	1938		X				Early Ranch
DE03-01	2702 E. Heich Succi	1730		Λ				Larry Ranch

United States Department of the Interior

National Park Service

National Register of Historic Places Continuation Sheet

Section Number ___7_ Page 48

BE40-01	2902 E. Lee Street	1953		x				Ranch
Site	Address	CONST. DATE	NR IE	-	-	Reason	Rev	Arch'l. Style
	2902 E. Linden Street	1944		х				Amer. Col. Ranch
	2902 E. Mabel Street	c. 1995			X	Age	X	
BE17-01	2902 E. Waverly Street	1946		X				Ranch
BE14-13	2903 E. Waverly Street	1940		X				Ranch
BE58-02	2904 E. Adams Street	1939		X				Pueblo
BE38-02	2904 E. Elm Street	1941		X				Territorial
BE26-13	2905 E. Elm Street	1944		X				Ranch
BE38-16	2905 E. Lee Street	1990			X	Age	X	
BE23-13	2905 E. Lester Street	1944		X				Ranch
BE17-13	2905 E. Linden Street	1940			X	Wall; major	addn.	Santa Fe Pueblo
BE26-02	2906 E. Lester Street	1944		X				Ranch
BE23-02	2906 E. Linden Street	1950		X				Ranch
BE14-02	2906 E. Seneca Street	1949		X				Ranch/Vernacular
BE17-02	2906 E. Waverly Street	1947		X				Ranch
BE58-13	2907 E. Drachman Street	1940		X				Ranch
BE85-10	2907 E. Speedway Blvd.	1977			X	Age	X	
BE61-02	2908 E. Drachman Street	1939		X				Early Ranch
BE26-12	2909 E. Elm Street	1940		X				Vernacular
BE23-12	2909 E. Lester Street	1940		X				Vernacular
BE17-12	2909 E. Linden Street	1941		X				Early Ranch
BE05-17	2909 E. Seneca Street	1953		X				Ranch
BE85-02	2910 E. Helen Street	1956			X	Age	X	
BE40-02	2910 E. Lee Street	1953		X				Ranch
BE26-03	2910 E. Lester Street	1940		X				Territorial
BE23-03	2910 E. Linden Street	1948		X				Territorial
BE14-03	2910 E. Seneca Street	1949		X				Ranch
BE17-03	2910 E. Waverly Street	1940		X				Ranch
BE14-12	2911 E. Waverly Street	1941		X				Territorial

National Register of Historic Places Continuation Sheet

Section Number ___7_ Page 49

BE05-02	2912 E. Edison Street	1949		X				Ranch
Site	Address	CONST.	NR IE	Eligib C		Reason	Rev	Arch'l. Style
	2912 E. Mabel Street	1951		х				Ranch
	2913 E. Elm Street	1949		X				Ranch
	2913 E. Lester Street	1946		X				Ranch
	2913 E. Linden Street	1945		Х				Ranch
BE14-11	2913 E. Waverly Street	1940		X				Ranch
BE61-03	2914 E. Drachman Street	1942		Х				Early Ranch
BE85-03	2914 E. Helen Street	1950		X				Ranch
BE26-04	2914 E. Lester Street	1940			X	Porch wall		Ranch
BE23-04	2914 E. Linden Street	1939		X				Ranch
BE14-04	2914 E. Seneca Street	1951			·X	Remodeled		Ranch
BE17-04	2914 E. Waverly Street	1947		X				Ranch
BE04-19	2915 E. Edison Street	1947		X				Ranch
BE82-10	2915 E. Helen Street	1949		X				Pueblo/Art
BE38-15	2915 E. Lee Street	1939		X				Southwest
BE26-10	2917 E. Elm Street	1940			X	Wall	X	Pueblo
BE23-10	2917 E. Lester Street	1943		X				Early Ranch
BE17-10	2917 E. Linden Street	1947		X				Ranch
BE05-16	2917 E. Seneca Street	1953		X				Ranch
BE14-10	2917 E. Waverly Street	1952		X				Ranch
BE58-03	2918 E. Adams Street	1939		X				Early Ranch
BE04-02	2918 E. Grant Road	1946/53		X				Commercial Box
BE40-03	2918 E. Lee Street	1953		X				Ranch
BE26-05	2918 E. Lester Street	1945		X				Ranch
BE23-05	2918 E. Linden Street	1940		X				Ranch
BE14-05	2918 E. Seneca Street	1952			X	Wall; et. Al.		Ranch
BE17-05	2918 E. Waverly Street	1940		X				Ranch
BE61-10	2919 E. Mabel Street	1952		X				Ranch

National Register of Historic Places Continuation Sheet

Section Number ___7_ Page 50

BE38-03	2920 E. Elm Street	1946	x				Southwest
Site	Address	CONST. DATE			Reason	_Rev_	Arch'l. Style
BE82-03	2920 E. Mabel Street	1943	Х				Ranch
BE26-09	2921 E. Elm Street	1944	X				Vernacular
BE82-09	2921 E. Helen Street	1957		X	Age	X	
BE23-09	2921 E. Lester Street	1939	X				Pueblo
BE17-09	2921 E. Linden Street	1940	X				Ranch
BE14-09	2921 E. Waverly Street	1940	X				Territorial
BE58-04	2922 E. Adams Street	1937	X				Pueblo
BE85-04	2922 E. Helen Street	1954	X				Ranch
BE26-06	2922 E. Lester Street	1949	X				Ranch
BE23-06	2922 E. Linden Street	1940	X				Early Ranch
BE14-06	2922 E. Seneca Street	1950	X				Ranch
BE17-06	2922 E. Waverly Street	1952	X				Ranch
BE40-09	2923 E. Adams Street	1951	X				Southwest
BE58-12	2923 E. Drachman Street	1955	X				Ranch
BE04-18	2923 E. Edison Street	1942		X	Major remode	el	
BE05-03	2924 E. Edison Street	1953	X				Ranch
BE40-08	2925 E. Adams Street	1948	X				Ranch
BE58-11	2925 E. Drachman Street	1952	X				Contemporary
BE26-08	2925 E. Elm Street	1943	X				Ranch
BE38-14	2925 E. Lee Street	1933	X				Southwest
BE23-08	2925 E. Lester Street	1947	X				Early Ranch
BE17-08	2925 E. Linden Street	1941	X				Ranch
BE61-09	2925 E. Mabel Street	1951	X				Ranch
BE05-15	2925 E. Seneca Street	1953	X				Ranch
BE14-08	2925 E. Waverly Street	1945		X	Wall;porch in	nfill	Ranch
BE58-05	2926 E. Adams Street	1937	X				Pueblo
BE26-07	2926 E. Lester Street	1940		X	Glass infill of	porch	Ranch
BE23-07	2926 E. Linden Street	1954	X				Ranch

National Register of Historic Places Continuation Sheet

Section Number ___7_ Page 51

BE14-07	2926 E. Seneca Street	1950		X				Ranch
Site	Address	CONST. DATE	NR IE			Reason	Rev	Arch'l. Style
	2926 E. Waverly Street	1941		х				Ranch
3E58-10	2927 E. Drachman Street	1939		х				Territorial
BE38-04	2928 E. Elm Street	1977			х	Age	х	
BE85-05	2928 E. Helen Street	1954		х				Ranch
BE82-08	2929 E. Helen Street	1938		X				Pueblo
BE58-06	2930 E. Adams Street	1940		X				Pueblo
BE40-07	2931 E. Adams Street	1948		X				Span. Col. Ranch
BE04-17	2931 E. Edison Street	1951			X	Wall	x	Southwest
BE61-08	2931 E. Mabel Street	1941		X				Pueblo
BE05-14	2931 E. Seneca Street	1953		X				Ranch
BE82-07	2933 E. Helen Street	1937		Х				Spanish Colonial
BE61-05	2934 E. Drachman Street	1938		Х				Pueblo
BE58-09	2935 E. Drachman Street	1939		X				Ranch
BE38-05	2936 E. Elm Street	1977			X	Age	x	
BE82-04	2936 E. Mabel Street	1956			х	Age	x	
BE05-03	2936,40 Edison			X				
BE04-04	2936-38 E. Grant Road	1939/50		X				Commercial Box
BE05-04	2936-40 E. Edison Street	1948		X				Vernacular
BE38-13	2937 E. Lee Street	1936		X				Southwest
BE61-07	2937 E. Mabel Street	1948		X				Ranch
BE61-06	2938 E. Drachman Street	1944		X				Pueblo
BE0404	2938 Grant Rd			X				
BE58-08	2939 E. Drachman Street	1946			X	Wall	X	Ranch
BE85-06	2940 E. Helen Street	1972			X	Age	X	
BE40-04	2940 E. Lee Street	1946			X	Wall	X	Pueblo
BE82-05	2940 E. Mabel Street	1937		X				Territorial
BE40-06	2943 E. Adams Street	1946		X				Spanish Colonial
3E38-06	2944 E. Elm Street	1977			X	Age	X	

National Register of Historic Places Continuation Sheet

Section Number ___7_ Page 52

BE85-09	2945 E. Speedway Blvd.	1976			x	Age	x	
		CONST.						
Site	Address	DATE	IE_C		NE_	Reason	Rev	_Arch'l_ Style
BE58-07	2946 E. Adams Street	1951		X				Ranch
BE40-05	2946 E. Lee Street	1948			X	Wall	X	Pueblo
BE82-06	2950 E. Mabel Street	1949		X				Ranch
BE85-08	2955 E. Speedway Blvd.	1967			X	Age	X	
BE38-12	2965 E. Lee Street	1977			X	Age	X	
BE59-01	3000 E. Adams Street	1941		X				Early Ranch
BE24-01	3000 E. Linden Street	1945		X				Territorial
BE15-01	3000 E. Seneca Street	1949		X				Vernacular
BE59-12	3001 E. Drachman Street	1946		X				Ranch
BE25-12	3001 E. Elm Street	1955		X				Ranch
BE83-12	3001 E. Helen Street	1939		X				Ranch
BE24-12	3001 E. Lester Street	1940			X	Porch infill		Vernacular
BE16-12	3001 E. Linden Street	1947		X				Territorial
BE60-12	3001 E. Mabel Street	1946		X				National Folk
BE15-12	3001 E. Waverly Street	1949		X				Vernacular
BE05-13	3001 Seneca			X				
BE05-13	3001-7 E. Seneca Street	1945		X				Ranch
BE60-01	3002 E. Drachman Street	1954		X				Ranch
BE04-05	3002 E. Grant Road	1947/70		X				Ranch
BE25-01	3002 E. Lester Street	1944		X				Ranch
BE16-01	3002 E. Waverly Street	1950		X				Contemporary
BE04-16	3003-11 E. Edison Street	1946		X				Territorial,
BE04-16	3003-11 E. Edison Street			X				Y
BE04-16	3003-11 E. Edison Street			X				
BE59-02	3004 E. Adams Street	1937		X				Southwest
BE60-02	3004 E. Drachman Street	1939		X				Early Ranch
BE83-01	3004 E. Mabel Street	1951		X				Ranch
BE04-06	3004-6 E. Grant Road	1956			X	Age	Х	

National Register of Historic Places Continuation Sheet

Section Number ____7__ Page 53

BE59-11	3005 E. Drachman Street	1939		X				Ranch
		CONST.		_			_	
Site	Address	DATE	_IE_	_C	NE	Reason	Rev_	
	3005 E. Elm Street	1953		X				Ranch
	3005 E. Lester Street	1950		X				Ranch
	3005 E. Linden Street	1945			X	Wall	X	Ranch
	3005 E. Waverly Street	1964				X	Age	X
	3006 E. Adams Street	1938		X				Pueblo
BE25-02	3006 E. Lester Street	1940		X				Spanish Colonial
BE24-02	3006 E. Linden Street	1940		X				Pueblo
BE16-02	3006 E. Waverly Street	1945		X				Ranch
BE83-11	3007 E. Helen Street	1941		X				Pueblo
BE84-05	3007-25 E. Speedway Blvd.	1966			Х	Age	X	
BE59-04	3008 E. Adams Street	1938			X	Wall	X	Pueblo
BE84-02	3008 E. Helen Street	1937		X				Pueblo
BE15-02	3008 E. Seneca Street	1949		X				Ranch
BE59-10	3009 E. Drachman Street	1939		X				Ranch
BE25-10	3009 E. Elm Street	1952		X				Ranch
BE24-10	3009 E. Lester Street	1947		X				Ranch
BE15-10	3009 E. Waverly Street	1946		X				Ranch
BE15-03	3010 E. Seneca Street	1949		X				Contemporary/Ra
BE25-03	3010 E. Lester Street	1940		X				Territorial
BE24-03	3010 E. Linden Street	1947		х				Ranch
BE83-02	3010 E. Mabel Street	1951		х				Ranch
BE16-03	3010 E. Waverly Street	1949		х				Ranch
BE83-10	3011 E. Helen Street	1955		X				Ranch
BE16-10	3011 E. Linden Street	1952		Х				Early Ranch
BE60-11	3011 E. Mabel Street	1947			X	Windows;	stucco	Pueblo
	3012 Edison			х				
	3012-14 E. Edison Street	1941/50	ı	х				Territorial
	3013 E. Elm Street	1952		Х				Ranch

National Register of Historic Places Continuation Sheet

Section Number ____7__ Page 54

BE24-09	3013 E. Lester Street	1947	х				Pueblo
			NR Eligib				
Site	Address	DATE		NE	Reason	Rev	•
BE16-09	3013 E. Linden Street	1945	X				Early Ranch
BE15-09	3013 E. Waverly Street	1945	X				Ranch
BE59-05	3014 E. Adams Street	1958		X	Age	X	
BE25-04	3014 E. Lester Street	1940	X				Early Ranch
BE24-04	3014 E. Linden Street	1947	X				Ranch
BE15-04	3014 E. Seneca Street	1973		X	Age	X	
BE16-04	3014 E. Waverly Street	1945	X				Ranch
BE04-15	3015 E. Edison Street	1945	X				Ranch
BE83-09	3015 E. Helen Street	1940	X				Territorial
BE05-06	3016 E. Edison Street	1943	X				Southwest
BE24-08	3017 E. Lester Street	1945	X				Spanish Colonial
BE16-08	3017 E. Linden Street	1941	X				Early Ranch
BE15-08	3017 E. Waverly Street	1947	X				Ranch
BE60-04	3018 E. Drachman Street	1938	X				Southwest
BE25-05	3018 E. Lester Street	1941	X				Early Ranch
BE24-05	3018 E. Linden Street	1946	X				Ranch
BE83-03	3018 E. Mabel Street	1947	X				Ranch
BE15-05	3018 E. Seneca Street	1950	X				Span. Col. Ranch
BE16-05	3018 E. Waverly Street	1951	X				Ranch
BE59-09	3019 E. Drachman Street	1939	X				Ranch
BE04-07	3020-24 E. Grant Road	1946	X				Commercial Box
BE24-07	3021 E. Lester Street	1942	х				Pueblo
BE16-07	3021 E. Linden St/1905 N. Country	1941	x				Early Ranch
BE15-07	3021 E. Waverly Street	1941	x				Ranch
BE25-06	3022 E. Lester Street	1941	X				Early Ranch
BE24-06	3022 E. Linden Street	1941	X				Ranch
BE15-06	3022 E. Seneca Street	1947	X				Ranch
BE16-06	3022 E. Waverly Street	1946	X				Contemporary

United States Department of the Interior

National Park Service

National Register of Historic Places Continuation Sheet

Section Number ____7__ Page 55

BE83-04	3024 E. Mabel Street	1950	X			Ranch
Site	Address	CONST. DATE	NR Eligibility IE C NE	Reason	Rev	Arch'l. Style
BE83-08	3025 E. Helen Street	1954	x			Ranch
BE60-03	3028 E. Drachman Street	1941	X			Early Ranch
BE60-10	3029 E. Mabel Street	1940	X			Ranch
BE60-09	3033 E. Mabel Street	1938	X	Wall	x	Early Ranch
BE83-07	3035 E. Helen Street	1948	X			Southwest
BE60-08	3035 E. Mabel Street	1946	X	Wall	x	Pueblo
BE60-05	3036 E. Drachman Street	1950	X			Southwest
BE60-07	3037 E. Mabel Street	1941	X			Early Ranch
BE60-06	3038 E. Drachman Street	1940	X			Early Ranch
BE59-08	3039 E. Drachman Street	1941	X			Ranch
BE59-07	3045 E. Drachman Street	1939	X			Ranch
BE13-12	City of Tucson Well Site		X			
BE41-11	NO ADDRESS		X			
BE04-11	Not used					
BE01-18	parking		X			
3E01-19	parking		X			
BE03-01	parking		X			
3E04-03	parking		X			
BE25-08	parking		X			
BE29-18	parking		X			
BE29-19	parking		X			
BE32-07	parking		х			
BE72-02	parking		X			
BE86-09	parking		Х			
3E89-08	parking		X			
BE92-08	parking		X			
BE93-10	parking		X	•.		
E95-01	parking		X			

National Register of Historic Places Continuation Sheet

Section Number ___7_ Page 56

BE95-02	parking	X	
		CONST. NR Eligibility	
Site	Address	DATE IE C NE Reason	Rev Arch'l. Style
BE95-03	parking	X	
BE95-04	parking	X	
BE72-01	playground	x	
BE02-20	vacant	X	
BE03-23	vacant	X	
BE04-08	vacant	X	
BE06-09	vacant	X	
BE06-32	vacant	X	
BE31-04	vacant	X	
BE31-05	vacant	x	
BE31-06	vacant	X	
BE31-07	vacant	x	
BE32-01	vacant	x	
BE32-06	vacant	x	
BE34-11	vacant	x	
BE42-10	vacant	x	
BE49-02	vacant	x	
BE61-12	vacant	x	
BE70-06	vacant	x	
BE83-05	vacant	X	
BE83-06	vacant	X	
BE84-01	vacant	х .	
BE84-03	vacant	X	
BE90-07	vacant	X	
BE90-10	vacant	X	
BE32-10	vacant and parking	X	

National Register of Historic Places Continuation Sheet

Section Number ____8_ Page 57

BLENMAN-ELM HISTORIC DISTRICT Tucson, Pima, AZ

Introduction

The Blenman-Elm and Catalina Vista neighborhoods of Tucson share a common history of property ownership and development. Both areas are located in Section 5 of Township 14 South, Range 14 East, of the Gila and Salt River Base and Meridian in Arizona. Both areas were examined as part of a historic resources survey sponsored by the neighborhoods and the City of Tucson. Despite this shared heritage, the neighborhoods have matured differently. Catalina Vista takes its name from its single subdivision, while the Blenman-Elm neighborhood name is derived from one of its subdivisions and a major street. This report examines the history of the Blenman-Elm neighborhood. Because of the close relationship of the two neighborhoods within the survey area, information on Catalina Vista is also included when it bears on the overall history of the region.

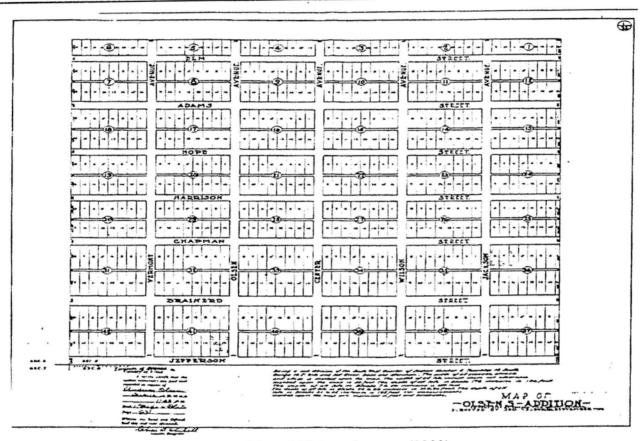
Section 5 originally consisted of four separate parcels of land granted by the US government. Calvert Wilson received the first of these grants, taking possession by cash payment of about 160 acres in the northwest corner of the section in 1891. This land would later encompass the Catalina Vista subdivision. Andrew Olsen received the second grant, by a cash payment in 1892 for 160 acres in the southwest quarter of the section. This land formed the basis of Olsen's Addition. Charles Blenman acquired the southeast quarter in 1903, by a homestead entry for 160 acres. This acreage later became the Blenman Addition. The last parcel granted in Section 5 was about 160 acres in the northeast corner, acquired by Hollie Little by cash payment in 1904. This acreage was later developed as the New Deal Acres and Blenman Annex subdivisions. Appendix One contains a summary of the land grant information.

The Blenman-Elm neighborhood consists of four major subdivisions developed over a considerable amount of time. The first was Olsen's Addition, surveyed in 1902 and platted in 1903 by Andrew Olsen. In 1926, Charles and Louise Blenman subdivided the Blenman Addition. In 1934, Mr. and Mrs. Blenman, joined by J.W. and Beulah L. Angle, platted the New Deal Acres subdivision. The last of the four subdivisions was Blenman Annex, which consisted of a portion of the original Little parcel. Marian T. Zeloske subdivided Blenman Annex in 1939. Map Two shows the location of the subdivisions. Appendix Two contains a summary of significant historical events associated with subdivision activity in the Blenman - Elm area.

Despite the early date of Olsen's Addition, most of the construction dates for buildings in the neighborhood fall during the twenties, thirties, forties, and fifties. Much of the early development of the area was speculative in nature, with buyers often purchasing entire blocks of subdivided land for later re-sale. Thus, while the neighborhood has a long history starting in 1903, most of its development took place in the decades before and after World War Two.

National Register of Historic Places Continuation Sheet

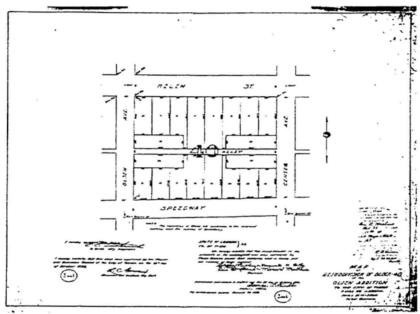
Section Number ___8__ Page 58



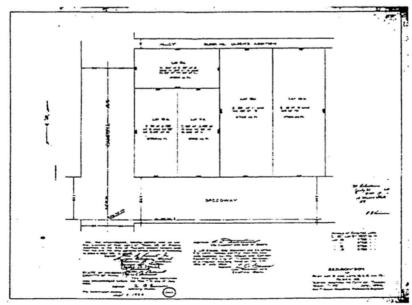
Olsen Addition plat map (1903)

National Register of Historic Places Continuation Sheet

Section Number ___8 Page 59



Resubdivision of Block 40 of Olsen Addition (1924)



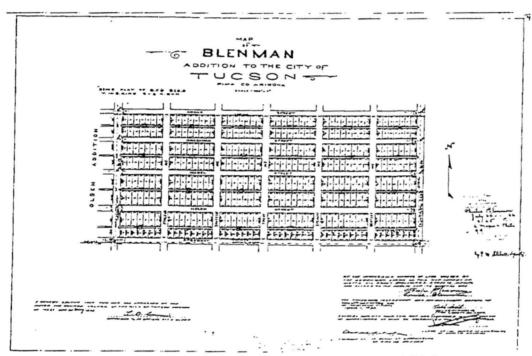
Resubdivision map of Part of Lots 9, 10, 11, 12, and 13 of Block 42, Olsen's Addition (1924)

United States Department of the Interior

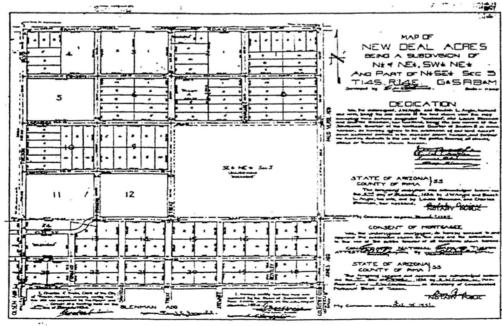
National Park Service

National Register of Historic Places Continuation Sheet

Section Number ___8_ Page 60



Blenman Addition Subdivision map (1926)

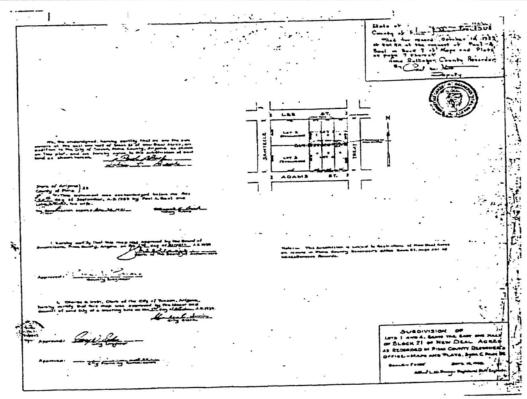


Subdivision map of New Deal Acres (1934)

National Register of Historic Places Continuation Sheet

Section Number 8 Page 62

BLENMAN-ELM HISTORIC DISTRICT Tucson, Pima, AZ



Resubdivision map of Lots 1 and 4, Block 21, New Deal Acres (1939)

Historical Background, 1775-1902


Tucson has a rich and varied history extending back to the prehistoric era when the Hohokam Indians developed a high level of civilization along the banks of the Santa Cruz River. The historic period in the region begins with the arrival of the Spanish in 1698, who started a church at a Tohono O'Odham village today called San Xavier del Bac. Under the leadership of Padre Eusebio Francisco Kino, the Spanish also established a small outlying visita (church without a resident priest) eight miles north of Bac. Called San Agustin del Tucson, this outlying mission was often referred to as the "convento." The history of Tucson proper begins in 1775 when the Spanish established a presidio - a fort and fortified settlement - on the east side of the river across from the visita.

This walled settlement of Tucson was one of the final outposts of the Spanish empire in the New World. Spain's grip on its empire began to slip in 1810 when Father Hidalgo called for a war of independence from Spain. Mexico achieved this goal in 1821, and Tucson became part of a new nation. Despite the political change, residents on Mexico's northern frontier continued their traditional village lifeway. Streets were short and narrow. Homes and buildings were constructed of adobe, and buildings sat with their backs close to the street and with their face toward interior courtyards.

National Register of Historic Places Continuation Sheet

Section Number 8 Page 61

BLENMAN-ELM HISTORIC DISTRICT Tucson, Pima, AZ



Subdivision map of Blenmen Annex (1939)

The period of significance for the Blenman-Elm neighborhood starts in 1903, when the survey of the plat of Olsen's Addition was filed with the Pima County Recorder. This event starts the first subdivision development in the neighborhood. The period of significance continues until 1955, by which time most of the residential buildings in the neighborhood had been constructed. The year 1955 also marks the encroachment of substantial business development on the outskirts of the neighborhood, and thus marks a point of departure from residential development.

After an initial review of Tucson's historical background from 1775 to 1902, the historical significance of the Blenman-Elm neighborhood is placed within the historic context of "Residential Subdivision Development in Tucson, 1903-1955." The specific history of the neighborhood itself is described within the context of "Blenman-Elm Establishment and Growth, 1903-1955." Finally, brief biographies of significant individuals associated with the neighborhood are described in the historic context "Outstanding Residents of Blenman-Elm, 1903-1955."

National Register of Historic Places Continuation Sheet

Section	Number	8	Page	63

BLENMAN-ELM HISTORIC DISTRICT Tucson, Pima, AZ

In 1846 war broke out between the United States and Mexico over the annexation of Texas. The Treaty of Guadalupe Hidalgo, signed in 1848, brought an end to the war. The treaty also brought a tremendous amount of new land into the United States. As a result of the war, the present states of Texas, New Mexico, Arizona, Nevada, California, Utah, and a portion of Colorado were taken from Mexico. These new lands were the culmination of the concept of Manifest Destiny, the idea that the United States was destined to reach from sea to shining sea - from the Atlantic Ocean to the Pacific Ocean. In Arizona, lands north of the Gila River became part of the United States for the first time. This area did not include Tucson, which remained a part of Mexico.

The inclusion of the new territory led to demands for construction of a transcontinental railroad. Several railroad surveys identified possible routes. In Arizona, one route focused on the 35th parallel, and the other followed the 32nd parallel. Because the 32nd parallel route ran through Mexico, its supporters - southerners who would benefit from a railroad terminus in their portion of the country - convinced Congress to purchase additional land to accommodate the southern railroad route. On December 30, 1853, James Gadsden executed an agreement with Mexico that called for the purchase of territory in Arizona south of the Gila River for the proposed railroad. The United States agreed to pay \$10 million for the land. Known today as the Gadsden Purchase, this exchange brought what is now the Southern Pacific route through Arizona into the United States. Tucson was now a part of the Union.

Despite the commitment of Congress exhibited by the expenditure associated with the Gadsden Purchase, sectional differences between North and South prevented agreement on where to construct the transcontinental railroad. Of course, the railroad route was not the most noteworthy difference between the two parts of the country. The issue of slavery separated North and South, leading to the outbreak of the Civil War after the election of Abraham Lincoln in 1860.

After the southerners seceded from the Union, Congress adopted two measures of importance to Tucson. The first was the Pacific Railway Act, adopted on July 1, 1862, which authorized construction of the first transcontinental railroad. The second was the creation of the Territory of Arizona separate from New Mexico in 1863.

The Pacific Railway Act provided generous incentives for construction of the first transcontinental route. These included a wide right-of-way, grants of alternating sections of land along the right-of-way, and a cash subsidy. Railroad entrepreneurs became rich, such as the "Big Four" of the Central Pacific: Collis P. Huntington, Charles Crocker, Leland Stanford, and Mark Hopkins. The ostentatious wealth these men achieved resulted in a heavy demand for additional railway concessions from the Federal government. In 1871, Congress authorized a route along the 32nd parallel and awarded a charter to the Texas and Pacific Railroad. To forestall any entry into the lucrative California market, the Big Four chartered the Southern Pacific Railroad to protect their interests in Southern California and the Central Valley. The Southern Pacific began to construct a line east from Los Angeles, reaching the Colorado River across from Yuma, Arizona, in 1877.

NPS Form 10-900-a (8-86) OMB Approval No. 1024-0018

United States Department of the Interior National Park Service

National Register of Historic Places Continuation Sheet

Section Number 8 Page 64

BLENMAN-ELM HISTORIC DISTRICT Tucson, Pima, AZ

The Southern Pacific constructed an extensive base of operations in Yuma, and surveyed the line east as far as Gila Bend. Actual construction began in October of 1878 after the heat of summer had passed. The crews moved quickly, reaching Adonde Wells thirty miles east of Yuma in December of 1878; Texas Hill sixty-four miles east of Yuma in February of 1879, Gila Bend on April 1, 1879, and Maricopa on April 29. Because of its location almost directly south of Phoenix, Maricopa became an important point as the closest spot on the mainline to the central city of the Territory (the Territorial capitol was moved to Phoenix in 1889). Railroad construction crews reached Casa Grande on May 19, 1879. Construction stopped there as the oppressive heat of the summer returned.

In addition to the summer heat, a second factor delaying a resumption in construction was the lack of steel rails. A railroad construction boom echoed all across the country in the years following the Civil War. As a result there was a shortage of needed supplies. Construction of the Southern Pacific across Arizona resumed in January of 1880. Construction crews were within twenty miles of Tucson by the end of February. The crews arrived to a grand ceremony in Tucson on March 20, 1880.

When the railroad arrived in 1880, Tucson had changed little from its days as a sleepy Mexican village. In 1871, the Town Council petitioned the US government for a townsite plat, which was granted in 1874. In the meantime, S.W. Foreman had surveyed the original townsite into blocks and lots. Despite the imposition of a more formal order of grid development patterned after eastern cities, the first town plat of Tucson still carried a heavy imprint of its Hispanic past.

The arrival of the railroad changed Tucson in many profound ways. Travelers from all over the country now poured into the town, which was released at last from its isolation in the Arizona desert. The railroad also brought a wide array of manufactured goods - items that had once been shipped to Tucson only with great difficulty and at tremendous expense. While many of these goods adorned the interior of Tucson homes - things likes sewing machines, furniture, and decorations - other items brought by the railroad changed the very look of the houses themselves. Dimensioned lumber, shingles, hardware, and barrels of nails transformed the old adobes of Tucson into "modern" houses, creating a mixture of old and new architectural styles. Entirely new houses were also constructed, of bricks and mortar and stucco, based on eastern designs and using eastern materials. The town itself also grew as new houses were constructed to accommodate an increasing number of railroad workers.

Beyond a physical transformation, the arrival of the railroad resulted in dramatic changes in Tucson's social relations. Before the railroad, Tucson was a small Mexican town with few American settlers. Hispanics dominated the business and social activities of the village. Because of Tucson's isolated location, many of its prominent businessmen were associated with the transportation industry - in this case wagon trains and stage lines. The transportation arm of firms such as Tully & Ochoa and Lord & Williams were affiliated with merchant shops where the entrepreneurs would sell the goods they had laboriously shipped across the desert.

National Register of Historic Places Continuation Sheet

Section Number 8 Page 65

BLENMAN-ELM HISTORIC DISTRICT Tucson, Pima, AZ

After the arrival of the railroad, many of these freighter-merchant firms went bankrupt.

In 1885 the Territorial Legislature selected Tucson as a location for the University of Arizona. This land grant college was constructed far from downtown, on a rise of land to the north and east of the old pueblo. At first, the University was isolated from the main portion of the city. Later, the University contributed to the development of residential subdivisions in its immediate vicinity, and on lands between it and downtown Tucson.

Residential Subdivision Development in Tucson, 1903-1955

The economic boom provided by the railroad and the university was fairly short lived. The last fifteen years of the nineteenth century saw relatively slow growth in Tucson. This started to change as the town entered the first decade of the twentieth century. In 1899 the City subdivided and sold the Military Plaza, a large rectangle of land which had been used by the US Army from 1862 to 1872. A portion of this land became the subdivision of Armory Park, developed close to the railroad tracks as an enclave for railroad workers. A number of subdivisions grew on the other side of the tracks, including Feldman's Addition, Reicher's Addition, University Heights and Rincon Heights. These subdivisions provided evidence of the strong pull the University had as subdivision development extended north and east from downtown.

The state as a whole witnessed tremendous economic development as it finally emerged from Territorial status. Large irrigation projects, increased investment, and a more stable society led to the achievement of Arizona statehood in 1912. With the start of World War One in Europe in 1914, Arizona became an important producer of the agricultural and mineral products needed for the war effort. The economy of Arizona continued to improve, particularly after the entrance of the United States into World War One in 1917.

The increased prosperity of Tucson led to an expansion of the town to the north and west. This growth out from the downtown area followed a natural pattern away from the flood plain of the Santa Cruz River on the west and toward the University of Arizona to the northeast of downtown. This growth encountered a major obstacle in its path: The Southern Pacific mainline.

In the downtown area, movement north from downtown was blocked by the large number of mainline tracks and sidings. To facilitate growing numbers of automobiles, in 1916 the railroad constructed the Fourth Avenue Underpass. The longest of what would eventually grow to three separate railroad underpasses out of downtown, the Fourth Avenue Underpass had to accommodate twelve sets of railroad tracks above.

While the University provided an anchor for a steady pull of development to the north and east of downtown, the flood plain of the Santa Cruz River provided a barrier for development to the west. A severe flood in 1916 demolished the Congress Street Bridge across the Santa Cruz, further blocking access. Although the bridge was reconstructed by 1918, the delay in construction further focused development on the east side of Tucson.

NPS Form 10-900-a (8-86) OMB Approval No. 1024-0018

United States Department of the Interior National Park Service

National Register of Historic Places Continuation Sheet

Section	Number	8	Page	66
Section	Number	0	raye	UU

BLENMAN-ELM HISTORIC DISTRICT Tucson, Pima, AZ

The following decade of the 1920s continued to be a prosperous one for Arizona, although a brief post-war slump in the price of cotton and copper curtailed growth for a time. But the Arizona economy soon rebounded. The "roaring twenties" were period of prosperity for most, as demand for consumer goods resulted in a strong economy. One portion of the economy that was particularly healthy was automobile production, which in turn spurred the mobility of many Americans. Historian C.L. Sonnichsen called the 1920s Tucson's "Gold-plated Decade."

A big change for Tucson in the twenties was the development of a tourist industry. Long popular with tubercular invalids seeking to improve their health in its salubrious climate, in the twenties Tucson became a destination location for both fun seekers and health seekers. In 1922 Tucson boosters organized the "Sunshine Climate Club" for visitors seeking relaxation in the city's warm winters. Health seekers continued to arrive as well, lured by a new Southern Pacific Hospital and a United States Veterans Hospital, both opened in Tucson in the twenties. Landmarks such as the Temple of Music and Art, the San Xavier Mission, and the University of Arizona drew their share of visitors as well.

The growth of the tourist industry is closely associated with the Blenman-Elm neighborhood. In 1924 Philadelphia businessman Leighton Kramer purchased land in Olsen's Addition and in the old Wilson homestead. He then organized the Arizona Polo Association. In 1925 Kramer and other Tucson businessmen organized a rodeo and parade, called *La Fiesta de los Vaqueros*. The rodeo and parade soon became a staple feature of the winter tourist season in Tucson.

A lack of hotel facilities limited the growth of the tourist industry in Tucson. A shortage of rooms frustrated both visitor and Tucson businessman alike, as conventions began to pass the town by. To bring an end to this situation, investors opened the El Conquistador Resort Hotel on Tucson's east side on November 22, 1928. The construction of the hotel was a calculated gamble on the part of local business owners to boost visitation to Tucson. Although the hotel never lived up to the hopes of its financial backers, its construction spurred additional residential subdivisions on Tucson's east side.

The roaring twenties came to a screeching halt in October of 1929 when the bottom dropped out of the stock market with a thunderous crash. This resulted in a reduction of subdivision activity in Tucson. As the thirties wore on, the depression began to ease a bit. Public works programs sponsored by the Federal government gradually began to have an effect. The economy improved, and more and more people began to construct homes.

Two significant projects to improve vehicular transportation north from downtown Tucson took place in the thirties. In 1930 the railroad constructed the Sixth Avenue Underpass. This improved access for people that had to cross the railroad moving in and out of the downtown area. In 1936, the Stone Avenue Underpass was completed. These two improvements further facilitated subdivision development north and east of the downtown area.

National Register of Historic Places Continuation Sheet

Section Number 8 Page 67

BLENMAN-ELM HISTORIC DISTRICT Tucson, Pima, AZ

The continued development of the University of Arizona also enhanced the eastward trend of subdivision development. The University received large infusions of Federal funds during the depression. These were used for the construction of new buildings on the campus and for other improvements to its infrastructure.

Another development in the thirties which reinforced the established pattern of eastward development was the creation of the Arizona Inn. The Inn was the brainchild of Isabella Greenway, widow of the late John C. Greenway. Mrs. Greenway came to Tucson to live in 1926 and in 1927 acquiring property in the Olsen's Addition for a private residence. After the stock market crash, Mrs. Greenway acquired more land surrounding her residence and began to develop it into tourist resort, in part to provide work to disabled veterans who designed and constructed the furniture for the building.

Part of the reason for the increased traffic and business activity at Tucson had its origin half a world away. With the assumption of power by Adolph Hitler in 1933, Germany embarked on an aggressive campaign of expansion. As the years passed, Europe edged closer and closer to war. Although several attempts had been made to appease Hitler, nothing seemed to slake his unquenchable thirst for additional power and territory. In September of 1939, World War Two broke out in Europe when Germany invaded Poland.

Although the US was not yet officially on a war footing, Federal officials began to assist Britain and its allies through the Lend / Lease program. This resulted in a tremendous improvement to the economy. In 1940, the US Congress authorized the release of millions of dollars for war preparations. This continued and grew after the entry of the United States into World War Two. After the December 7, 1941, Japanese attack on Pearl Harbor, President Franklin Roosevelt addressed Congress regarding "the day that would live in infamy". Congress responded with a declaration of war. The war status of the United States brought added development to Tucson

The inland location of Tucson afforded protection to military facilities from possible attacks by America's enemies. Its desert climate, with plenty of sunshine and cloud-free skies, made for an ideal location for military to train pilots. Davis Monthan Air Field was established in 1940 to take advantage of this situation. In addition to military training facilities, Tucson proved to be a good location for civilian defense industries.

Following the war, the conditions which first drew the military to Tucson and Arizona proved to be strong lures for many new residents. The wonderful climate, plenty of open space, and a friendly, western hospitality pulled thousands to the Old Pueblo.

Blenman-Elm Establishment and Growth, 1903-1955

Today's Blenman-Elm neighborhood consists of three of the four quarters of Section 5, Township 14 South, Range 14 East. These are the northeast, southeast, and southwest quarters. The fourth quarter, the northwest,

National Register of Historic Places Continuation Sheet

Section	Number	8	Page	68

BLENMAN-ELM HISTORIC DISTRICT Tucson, Pima, AZ

comprises today's Catalina Vista subdivision. These four separate parcels of land were first granted by the US government from the public domain around the turn of the nineteenth century.

Calvert Wilson received the first of these grants, taking possession by cash payment of about 160 acres in the northwest corner of the section in 1891. This land would later encompass the Catalina Vista subdivision. Wilson was an attorney and an expert on mining laws in the West. He specialized in the mining law of Arizona, Nevada, and California. He served as assistant United States Attorney for Arizona, then moved into the position of US Attorney for Arizona. Wilson died in 1933, survived by his wife Kathryn J. and two daughters.

Andrew Olsen received the second grant, by a cash payment in 1892 for 160 acres in the southwest quarter of the section. During the 1890s Olsen operated a dry goods and curio store at 310-312 Congress Street in downtown Tucson. His stock consisted of notions, cutlery, and other household items. His wife, Annie Olsen, operated the millinery department of the store, selling dress-making patterns and sewing supplies. Beyond household goods, Olsen had an interest in Indian relics. He collected ancient and modern Indian wares for sale to collectors. He also had an interest in the pottery ware of Mexico.

His 160 acre cash entry formed the basis of Olsen's Addition. Surveyor George Helen prepared a map of the addition in September of 1902. It consisted of thirty seven blocks, most having sixteen lots each. The two blocks closest to Speedway (called Jefferson Street on the subdivision plat) were 195 feet deep. Other lots were 124, 142.5, or 150 feet deep. All north/south streets were fifty feet wide. East/west streets were either fifty or sixty feet wide, with the exception of Brainerd Street (first street north of Speedway - now Helen St.) which was eighty feet wide. In keeping with the original size of the parcel and extending out to the half-section line, Olsen's Addition included six half-blocks on the north side of Elm Street between Campbell Avenue and Tucson Blvd.

Olsen recorded the plat of Olsen's Addition with the Pima County Recorder on February 12, 1903. Rather than dispose of the lots on an individual basis, most of the property in Olsen's Addition was sold in parcels of at least one block or more. The Olsens sold ten parcels in 1903, none in 1904, five in 1905, two in 1906, six in 1907, and one each in 1908 and 1909. The reduction of sales in later years may have been associated with the Panic of 1907, a nation-wide depression that curtailed business activity. Only four more sales of parcels in the Olsen Addition were recorded before 1920; one in 1914 and three in 1915.

Development in the vicinity of Olsen's Addition led others to the area to try their hand at real estate speculation. On December 4, 1903, Charles Blenman received a patent on the southeast quarter of Section 5. This was land that Blenman had homesteaded. Born in Devonshire, England in 1860, Blenman studied law at Temple Court, London. He arrived in Tucson on May 5, 1891 after spending his first few years in America at San Francisco. Over the years, Blenman acquired a reputation as one of the most respected attorneys in Pima County.

Blenman's homestead in Section 5 became the nucleus for suburban Tucson subdivision development.

National Register of Historic Places Continuation Sheet

Saction	Number	Q	Page	60
Section	Number	0	Page	09

BLENMAN-ELM HISTORIC DISTRICT Tucson, Pima, AZ

Blenman's first real estate venture was the Nob Hill Addition to Tucson. This subdivision was on the opposite corner from Olsen's Addition. While Olsen's Addition was on the northeast corner of Speedway and Campbell, Nob Hill was on the southwest corner of Speedway and Campbell.

Tucson surveyor Phillip Contzen completed the map for Nob Hill on March 30, 1904. Charles Blenman and his wife Louise recorded the plat with the Pima County Recorder on April 7, 1904. It took some time for sales in the Nob Hill Addition to become brisk. The Blenmans made less than fifteen sales in Nob Hill before the US entered World War One in 1917. Following the war, sales took off in Nob Hill. Between 1919 and 1923, the Blenman's sold nearly eighty parcels in the Nob Hill Addition.

In addition to his own homestead and land that would later become the Nob Hill Addition, Blenman acquired another large parcel in the same area. On October 24, 1903, Charles Blenman acquired the interest of Hollie Little in the northeast quarter of Section 5, which consisted of slightly more than 156 acres. Blenman paid Little \$850.00 for the property.

It appears that Little may have been a "straw man" for Blenman's acquisition of the parcel. It was common practice for persons interested in acquiring more than the maximum number of acres allowed under US land laws to conclude agreements with third parties to acquire land for them. On the same day that Little sold the parcel to Blenman, Little had received the preliminary patent to the land from the US Government Land Office in Tucson. The final patent was issued eight months later in Washington, D.C., on July 26, 1904, and well after Little had already transferred title to Blenman.

The Panic of 1907 may have effected real estate in the area in other ways. On November 23, 1907, Calvert and Kathryn Wilson disposed of nearly 120 acres of their 160 acre parcel to businessman J. W. Wheeler. Wheeler took ownership of the parcel in the name of his company, the J.W. Wheeler Co., a corporation based in Seattle, Washington. James W. Wheeler was one of many individuals that came to Tucson to recover their health. Diagnosed with tuberculosis, his doctors advised Wheeler to leave the damp climes of Seattle for the dry climate of the arid Southwest.

Wheeler had long been interested in real estate, and he had amassed a large number of properties in Washington state.

When he arrived in Tucson he continued this profession. After buying and selling several other parcels, he settled on the Wilson tract to develop his personal ranch. At first, Wheeler and his wife lived in a wood and canvas tent. They soon drilled a well, put in a windmill, and added a water tank. Later, about 1910, the Wheelers developed Tucson's first swimming pool on the parcel. This early effort was a crude saucer-shaped affair about five feet deep.

The Wilsons disposed of more of their acreage in 1913. On May 19, Calvert and Kathryn Wilson sold twenty

National Register of Historic Places Continuation Sheet

Section Number ____8__ Page 70

BLENMAN-ELM HISTORIC DISTRICT Tucson, Pima, AZ

acres to Margarite A. Mulford. On July 9, 1913, the couple sold ten more acres to R.G. Brady. The final ten acres of the original parcel passed into the hands of Haskel Cohen. This parcel became part of the Jefferson Park Addition to Tucson.

The 1920s were a decade of growth across the entire country, a period remembered today as the "Roaring Twenties." After a brief depression from 1919 to 1921, the economy of the United States embarked on a decade-long expansion. Arizona and Tucson followed the national pattern. Arizona suffered from a short-term economic depression until about 1921, as prices for cotton dropped sharply after the war. The situation then eased as farmers diversified and began to grow other crops. As the economy improved, so did the real estate market. The number of sales in the Nob Hill Addition, mentioned previously, is an example of this trend.

Haskel Cohen was one of the many individuals who hoped to prosper from the improved economy by creating new residential subdivisions in Tucson. Haskel Cohen had arrived in Tucson in 1888, a Russian Jew that had fled the persecutions of the Czar. Before coming to Tucson, Cohen lived in New York where he learned the craft of making eyeglasses. In those days, it was common for peddlers to sell "spectacles" on the streets. He continued with this craft after he arrived in Tucson, and became a fixture on the streets of Tucson as he peddled his wares.

Cohen put every spare cent into real estate. In April of 1920, surveyor J.H. White prepared a map of the Jefferson Park Addition for Haskel Cohen. Jefferson Park was a bit unusual compared to other subdivisions of the time because it encompassed land in more than one section. It included land in three sections: Section 13 of Township 13 South, Range 14 East; Section 6 of Township 14 South, Range 14 East, and Section 5 of Township 14 South, Range 14 East. This final parcel encompassed part of the land first acquired by the Wilsons in 1891.

Although White surveyed the Jefferson Park Addition in 1920, it was not recorded with Pima County until 1922. By this time the post-WWI depression had passed and real estate sales were on the upswing. Sales in Jefferson Park were brisk, but Cohen did not live to see substantial development. He died in 1928. There is no evidence that any houses were constructed on the portion of the Jefferson Park subdivision within the project area. This acreage later became part of the Catalina Vista subdivision.

In 1922, the City of Tucson extended its city limits to include portions of the Alta Vista Addition and the southern half of Olsen's Addition. The City Council adopted Ordinance #530 on September 5, 1922, extending the boundary of the town. In doing so, the City recognized new names for east-west streets in Olsen's Addition: Jefferson was re-named as Speedway; Brainerd became Helen, Chapman became Mabel Street, and Harrison became Drachman Street. The only change in names to north/south streets in Olsen's Addition was Center Avenue, which became Plumer Ave.

In 1923, the City of Tucson extended its city limits again, this time encompassing the remainder of Olsen's

National Register of Historic Places Continuation Sheet

Section Number ___8 Page 71

BLENMAN-ELM HISTORIC DISTRICT Tucson, Pima, AZ

Addition, primarily the north half. The City Council executed this extension when it adopted Ordinance #552 on October 1, 1923. This extension of the boundaries of Tucson completed the re-naming of streets in Olsen's Addition: Elm Street remained the same, but Adams became Lee, and Hope became Adams.

The development of the Blenman-Elm / Catalina Vista area received a big boost early in 1923 when Leighton Kramer began to acquire property in the area. In April of 1923, Kramer started to purchase land in the far north part of Olsen's Addition, north of Elm Street. These acquisitions consisted of the half-blocks north of Elm Street. He continued his acquisitions by buying the remainder of Calvert Wilson's original holdings from Lavilla Wheeler, R.G. Brady, and others. With his acquisition of the Wheeler property and other parcels, Kramer became a large land owner in the area.

Frederick Leighton Kramer was a wealthy Philadelphia resident, and one of an increasing number of "winter visitors" to Tucson and Arizona. Kramer had numerous business enterprises on the east coast, but came to enjoy spending the winters in Tucson where he found the climate delightful. In 1924 he built a substantial house on the property, which he called Rancho Santa Catalina.

Kramer also found the time and space in Arizona to enjoy the sport of polo, of which he was both an aficionado and a participant. In 1924, Kramer became president of the Arizona Polo Association. He was instrumental in acquiring a large parcel near his home for the use of the Association, and for the use of the Polo Team at the University of Arizona. This parcel, north of Drachman and south of Chauncey between Vine and N. Martin Avenue, later became known as the University Polo Field. Later still, this land formed the nucleus of the property that became the University's medical school.

In addition to polo, Kramer encouraged another equestrian-related enterprise in Tucson. He worked with a group of Tucson businessmen and winter visitors to establish a rodeo for Tucson. The group included C. James and A.H. Conron, president and secretary of the Chamber of Commerce, local car dealer Monte Mansfield. architect M.H. Starkweather, and cattlemen Jack Kenny and Bud Parker. The founders named the event La Fiesta de los Vaqueros, and it included both a parade and rodeo. It is an annual event which continues today.

Beyond horses, Kramer had other interests in Arizona. These included the publication of a new periodical. *Progressive Arizona*. In 1925, when the City of Tucson was contemplating construction of a hotel to provide needed accommodations for increasing numbers of tourists, Kramer offered to sell his Rancho Santa Catalina estate to the City. While city officials did not take Kramer up on his offer, the idea reached fruition as the El Conquistador Hotel. Because of his many activities on behalf of the community, Tucson received a severe shock in 1930 when Kramer died on a visit to his beloved adopted town.

The activity generated by Kramer in the Blenman - Elm area soon led to other real estate developments. In July of 1924, a number of individuals joined together to re-subdivide Lots 9-13 of Block 42 in Olsen's Addition.

OMB Approval No. 1024-0018

United States Department of the Interior National Park Service

National Register of Historic Places Continuation Sheet

Section	Number	Q	Page	72
Section	number	0	Page	12

BLENMAN-ELM HISTORIC DISTRICT Tucson, Pima, AZ

This block consisted of the valuable real estate at the north east corner of Speedway and Campbell Avenue. The subdividers included John H. Knost, Jr. and Imogene Robertson Knost, Glen H. and Louise W. Foster, Belle D. Hall, and W.E. and Stella R. Rudasill.

A second re-subdivision occurred later in 1924. Ralph W. & Marguerite Bilby and Ben B. and Marie S. Mathews re-subdivided Block 40 of Olsen's Addition. This block also fronted on Speedway. The two couples carved out four new lots along the alley on the block in October of 1924.

The increasing development in the Blenman - Elm neighborhood led the City of Tucson to make some modifications in the area. In 1925 City Engineer E.C. Dietrich prepared a new map of Olsen's Addition that made some changes to the lot lines in the southern part of the addition south of Drachman Street. Part of the reason for the change was to regularize the platting of the lot lines after some discrepancies had been discovered between the original, recorded plat and conditions on the ground. A second reason was to shave thirty feet off the lots facing Campbell Avenue just north of Speedway. This was done to accommodate increasing traffic at the busy corner of Speedway and Campbell.

Charles Blenman endeavored to cash in on the increasing demand for residential lots in Tucson during this time period. As his next venture, in January of 1925 Blenman created a new subdivision. Blenman platted the Biltmore Addition north of the University Home addition, bounded on the west by First Avenue and on the east by Park Avenue. Blenman filed the plat of the Biltmore Addition with the Pima County Recorder on February 5, 1925.

In 1926 Charles and Louise Blenman platted the Blenman Addition. The couple located this subdivision directly east of Olsen's Addition. It extended east to Country Club Road. While this subdivision extended the full width of Blenman's original 1903 homestead, it did not take up all of the original parcel. The Blenman Addition extended north from Speedway only to Adams Street. This left approximately one-third of the original Blenman Homestead outside the subdivision.

The Blenman Addition consisted of twenty-four blocks, with fourteen lots each. These lots were a uniform fifty feet wide, except for the lots facing Country Club which varied slightly in width to accommodate the street. The depths of the lots ranged from 192 to 129 feet, with the lots facing Speedway being the most narrow. Charles Blenman recorded the subdivision plat of Blenman Addition with the Pima County Recorder on July 24, 1926.

With the platting of the Blenman Addition, Charles and Louise Blenman now had a large amount of Tucson real estate on the market. In addition to the two most recently platted subdivisions, the couple was still in the process of finding buyers for their first venture at the Nob Hill Addition. While the Blenmans sold individual lots in the Biltmore Addition, the land sold in the Blenman Addition was sold primarily in large parcels. These

National Register of Historic Places Continuation Sheet

Section Number 8 Page 73

BLENMAN-ELM HISTORIC DISTRICT Tucson, Pima, AZ

were usually a block or more, but sometimes in groups of lots within blocks. As such, the Blenman Addition was primarily speculative in nature, with blocks being sold to speculators who would in turn sell individual lots to persons desiring to construct homes.

While the Blenmans were concentrating on the development of the Speedway frontage of their property, others were turning to the interior of the Blenman - Elm neighborhood. In 1928 Isabella Greenway began to acquire property in Olsen's Addition along the Elm Street frontage. This property faced Leighton Kramer's Rancho Santa Catalina. Isabella was the widow of prominent mining engineer John C. Greenway, a former Rough Rider who had served in the Spanish American War with future President Teddy Roosevelt.

Greenway began her acquisitions in Block 9 of Olsen's Addition, then expanded south to pick up additional land in Block 16. This land formed the nucleus of the Arizona Inn. Mrs. Greenway built her own personal residence on the grounds in 1928. In 1929, after her house was completed, Mrs. Greenway considered the hotel situation for tourists in Tucson. The demand for rooms remained despite construction of the El Conquistador Hotel, so Mrs. Greenway decided to open a small resort on her property. Work on the first phase of the Arizona Inn began in September of 1930. The Inn opened on December 18, 1930. Mrs. Greenway started a second phase in May of 1931, which was completed that November.

Buildings at the Arizona Inn were designed by Merritt Hudson Starkweather, a noted Tucson architect and civic leader. Starkweather founded the Arizona chapter of the American Institute of Architects in 1938, and in 1968 he was named a Fellow of the A.I.A. in recognition of his public service. In addition to designing many homes and public buildings in Tucson, Starkweather was the supervising architect for homes in Tucson's El Encanto Estates subdivision, platted in 1928. The El Encanto Estates Historic District was placed on the National Register in 1987. In 1988, the Arizona Inn was placed on the National Register of Historic Places.

Another feature in place by 1931 was the Saints Peter and Paul School. This Roman Catholic facility was built on the southeast corner of east Adams and north Campbell. It consisted of a chapel, cafeteria, and dwelling.

While the wealthy customers of the Arizona Inn did not curtail their activities much because of the Great Depression, most people in the United States and Arizona suffered from a tremendous reduction in business activity. Residents of Tucson also felt the impact, starting with the stock market crash in 1929 and continuing well into the decade of the 1930s. It took a tremendous effort on the part of the government to put the nation's economy back in order. Under the leadership of President Franklin D. Roosevelt, Congress authorized a wide range of relief, recovery, and reform programs to pull the nation from the depths of the Depression. Roosevelt called these programs the "New Deal" and they represented both hope and promise to many Americans.

While one might think that subdivision and residential development would be curtailed by the Depression, this was true only for the first desperate years of the calamity. As time went by, more and more people turned to subdividing their land holdings as a way to obtain extra income for their family. Government programs also

OMB Approval No. 1024-0018

United States Department of the Interior National Park Service

National Register of Historic Places Continuation Sheet

Section Number 8 Page 74

BLENMAN-ELM HISTORIC DISTRICT Tucson, Pima, AZ

helped to spur real estate activity. One of these was the Federal Housing Administration, created as part of the National Housing Act of June 27, 1934. The FHA provided mortgage assistance to millions of Americans by establishing a Federal guarantee that the money loaned would be paid back. The program could be applied to new loans, or homeowners could refinance existing loans. Although it took a bit of time for the program to build up speed, by 1937 FHA-insured housing starts had helped to propel the nation back to economic health.

The Blenman- Elm neighborhood experienced the Depression the same way that most other areas of the country did. Housing starts dropped at first, then rebounded as Federal programs began to improve the economy. In 1934 Charles and Louise Blenman joined forces with J.W. and Beulah L. Angle to embark on a new subdivision. First, the Blenmans sold portions of their original homestead and portions of land they had acquired from Hollie Little through the "straw man" transaction to Mr. and Mrs. Angle. The sale took place in two transactions, one in January and the second in March of 1934.

Next, the two couples joined forces to create a subdivision they called New Deal Acres, in keeping with the tenor of the times. J.W. Angle filed the plat with the Pima County Recorder on March 14, 1934. New Deal Acres was an unusual subdivision, with two large parcels within its boundaries excluded as unsubdivided because they were owned by others. The subdivision consisted of twenty-three blocks, some of which contained up to twelve lots. Other blocks contained no lots at all, while some contained four large lots or a combination of large and small lots. To link up with Pima Street as it extended west from the adjoining Jones and Palo Verde Additions, the subdividers of New Deal Acres shifted Elm Street north at Forgeus to make an unusual "jog" in the street.

This jog reflected an accident of the early Olsen's Subdivision. Olsen platted Elm Street not at the north side of his property along the half-section line, but a bit to the south of the half-section line. This allowed Olsen to create a series of half-block lots along the north side of Elm. Other subdividers stuck to the more common practice of putting streets along section lines, as was the case with Pima Street. Thus, in order to connect Pima Street along the half-section line with Elm Street, a jog to the south was needed.

The irregular nature of the New Deal acres subdivision led to a re-subdivision of one of its blocks shortly after he original plat had been filed. In 1939, Paul L. and Lelia F. Beal re-subdivided lots 1 and 4 of Block 21 in New Deal Acres. In doing so, the couple created six lots out of two. The Beals filed their plat with the Pima County Recorder on October 10, 1939.

Vhile the Blenmans and Angles showed a clear appreciation of the Federal anti-Depression activities, as videnced by the name of the New Deal Acres subdivision, they could not have anticipated programs such as 12 FHA. Yet, as a result of this program, sales of land in New Deal Acres were brisk from 1934 until 1937, then the nation experienced another downturn in the economy. This temporary setback is often referred to as 12 "Roosevelt Recession" because the President had abandoned some of his successful programs. The nation

OMB Approval No. 1024-0018

United States Department of the Interior National Park Service

National Register of Historic Places Continuation Sheet

<u> </u>		_	_	
Section	Number	8	Page	75

BLENMAN-ELM HISTORIC DISTRICT Tucson, Pima, AZ

did not truly emerge from the Depression until the start of World War Two generated another round of economic growth.

Although the subdividers of New Deal Acres could not anticipate changes to the national economy or presage particular government programs, they could take advantage of more traditional methods of improving and protecting property values. This consisted of the use of restrictive covenants. Restrictive covenants on real estate prevent the use of properties for activities that tend to devalue real estate, such as certain types of farming or business concerns that might be incompatible with residential use. In this sense, restrictive covenants prevent people from conducting a certain activity. Covenants act in another way, to encourage certain activities. Covenants may require that property owners spend a certain amount of money when they construct a house, or keep within a particular architectural style. Restrictive covenants can be applied to each individual lot as property is conveyed, or the restrictions can apply to the subdivision as a whole.

In the case of New Deal Acres, the restrictive covenants were first applied when each individual deed was conveyed to a purchaser. Later, residents in the area decided to make the restrictions more expansive. In 1936, owners of lots in Blocks 13-23 of New Deal Acres each signed a restrictive covenant to limit the lots to residence use, to establish a minimum construction cost of \$2,000.00 for each house, and to prevent houses from being constructed of wood or wood frame. In 1937, J.W, and Beulah Angle filed restrictive covenants on the remaining lots in the subdivision that had not yet been sold. The most significant of these restrictions from an architectural standpoint was the provision that "residences shall be constructed of brick, tile, cement block or adobe stuccoed." Later, in 1938, owners of lots in other blocks of New Deal Acres joined together to create deed restrictions that established a minimum construction cost of \$2,500.00 for those lots.

Charles Blenman did not live to see much of the development in the New Deal Acres subdivision. He died on May 8, 1936, after an illness of about two weeks. Blenman was remembered fondly by many in the Tucson community, particularly those in the legal profession. While Blenman is honored today by the neighborhood and school that bear his name, in retrospect he would be most proud of his two sons. Son Charles Jr. reached the rank of Captain in the navy before he embarked on a civilian career in optical science at the University of Arizona. Son William reached the rank of Rear Admiral and spent his entire career in military service.

Louise Blenman carried on after her husband's death, but had little interest in pursuing his business activities. She continued to dispose of their land holdings, showing a preference for disposing of larger tracts of whole blocks rather than individual lots. Despite a brief pause in 1937 with the Roosevelt Recession, sales in New Deal Acres continued to be brisk.

Part of the reason for the brisk sales may have been the result of the local real estate firm of Solot and Monier. The firm was headed by Paul Monier, son of Quintus Monier, a pioneering Tucson masonry contractor and one of the earliest buyers in Olsen's Addition. In February of 1937, Monier noted that many lots had been sold since the subdivision had opened. Monier expected construction on ten homes to begin within ten days. He

OMB Approval No. 1024-0018

United States Department of the Interior National Park Service

National Register of Historic Places Continuation Sheet

Section	Number	8	Page	76

BLENMAN-ELM HISTORIC DISTRICT Tucson, Pima, AZ

noted that many of the sales were for cash, which he reported indicated an interest in immediate home building.

The increasing interest in the Blenman - Elm neighborhood led Isabella Greenway to expand facilities at the Arizona Inn in 1937. Mrs. Greenway expanded across Lee Avenue to the south to add tennis courts, a small tennis pro shop, and a pool in 1937. Two buildings were also added near the pool in 1937: one building containing a bar, pool dining room and women's dressing rooms; and a second containing a men's dressing room.

Although Charles Blenman had passed away in 1936, the Blenman name lived on in a new subdivision platted in 1939. Called Blenman Annex, this parcel consisted of the southeast quarter of the northeast quarter of Section 5, which was a part of the original Little parcel. It was excluded from the original subdivision in New Deal Acres. The area had been purchased by Marian T. Zeloske, who contracted with civil Engineer Ralph N. Burgess to prepare a plat for the subdivision.

Blenman Annex consisted of twelve blocks located north of Elm Street and south of Seneca, between Treat Avenue and Country Club Road. The block numbering system followed that of the Blenman Addition, with the first block in Blenman Annex being number 25. Blocks between Stewart and Bentley Avenues contained fourteen lots, while the remaining blocks contained twelve lots each. Although Blenman Annex was surveyed an approved in 1939, Marian T. Zeloske did not file it with the Pima County Recorder until January 19, 1940.

As owner of Blenman Annex, Marian T. Zeloske - wife of F.L. Zeloske - established a set of restrictive covenants for the property she called a general plan. Provisions established in January of 1940 included restricting all buildings to residential uses only, with no business or public use. Exterior walls had to be concrete, brick, adobe, or stone. The design and location of each building had to be approved by a neighborhood committee. Mrs. Zeloske modified the restrictions one month later, restricting the size of houses to one story only. She also allowed the construction of frame and stucco garages. The restrictions were modified again, in March of 1940, but without substantive change.

Sales in Blenman Annex were brisk as well, absorbing some of the demand that had been generated by New Deal Acres. By 1940, the economy had rebounded considerably from the depths of the Great Depression. This had more to do with conditions in Europe than with any economic program created by the Federal government. Adolph Hitler engineered Germany's invasion of Poland in September of 1939, starting World War Two. Although the United States would not enter the war until two years later, after the Japanese attack on Pearl Harbor on December 7, 1941, conditions in Europe put the United States on a war footing and the economy began to boom.

Within the Blenman - Elm / Catalina Vista neighborhoods, the lengthy probate of the estate of Leighton Kramer had tied up the northwest corner of the area, consisting of what had originally been the Wilson property and later the Wheeler Ranch. Although Kramer had died in Tucson in 1930, his extensive property holdings in

OMB Approval No. 1024-0018

United States Department of the Interior National Park Service

National Register of Historic Places Continuation Sheet

Section Number 8 Page 77

BLENMAN-ELM HISTORIC DISTRICT Tucson, Pima, AZ

Arizona and the east, several heirs, and many codicils to his last will and testament had held up disposition of his estate for some time. The Tucson portion of the puzzle reached completion on May 24, 1940, when the estate of Leighton Kramer in Philadelphia transferred his interest in the northwest quarter of Section 5 to the Hardy-Stonecypher Realty Co. of Tucson.

The Hardy-Stonecypher Realty Co. was a corporation founded by Toney A. Hardy and George A. Stonecypher. Hardy was a lawyer who came to Tucson in 1934 after spending more than twenty-five years in corporate practice in New York. Perhaps a casualty of a corporate shake-out caused by the Great Depression, by 1936 Hardy took over as the business manager and vice-president of Tucson's Desert Sanitarium.

George A. Stonecypher was a businessman who came to Tucson in 1912. He purchased a bakery in 1918 and built it into a very successful business in Tucson. For a time, he also served as the president of the Consolidated National Bank in Tucson. Stonecypher was very active in community affairs, including serving several terms as president of the El Rio Country Club. After selling the bakery in 1940, he joined Toney A. Hardy to form the Hardy-Stonecypher Realty Co.

On May 24, 1940, the estate of Leighton Kramer transferred its interest in the old Wilson / Wheeler property to the Hardy-Stonecypher Realty Co. One week later, on May 31, the Realty Co. transferred a portion of this property to Dickinson and Sue B. Potter. This parcel consisted of the Kramer House - Rancho Santa Catalina - and the Wheeler pool and well. Potter and his wife established the Potter School for Girls on the property. This finishing school for girls operated from the ranch house and grounds until 1953. The school was a college prepatory girls school for grades seven through twelve. The Potters added a new entry road, called Potter Place, off Elm Street as an entrance to the property.

The remaining portion of the Wilson / Wheeler / Kramer property formed the basis for the Realty Company's major project: creation of the Catalina Vista subdivision. Planning for Catalina Vista was already well underway by the time the Company had received title from the Kramer estate. The engineering plat of the subdivision was completed on July 11, 1940. The company filed the plat with the Pima County Recorder on September 30, 1940. As part of the process for developing the subdivision, the company reached an agreement with the Potters for the use of the Wheeler well to supply water to the development.

As had become common with subdividers in Tucson and throughout the nation, in July of 1940, the company established a set of restrictive covenants for the Catalina Vista subdivision. Surprisingly, these allowed for the construction of duplexes or two-family homes on certain designated lots in the subdivision. All building plans had to be approved by the company before construction could commence. After seventy-five per cent of the lots had been sold, the task of architectural review would fall on a committee composed of residents. The restrictions specified that all plans "shall be of the architectural design native to Southern Arizona, to-wit: Spanish, Moroccan, Modernistic, Mexican, Indian, or Early Californian architecture." The covenants also established size and price ranges for the buildings in the subdivision, which started at 1,000 square feet and a

OMB Approval No. 1024-0018

United States Department of the Interior National Park Service

National Register of Historic Places Continuation Sheet

Section Number ____8__ Page 78

BLENMAN-ELM HISTORIC DISTRICT Tucson, Pima, AZ

cost of \$4,000.00 and increased to 2,000 square feet and a cost of \$8,000.00. The document identified specific locations for the particular sizes of houses. In October of 1940, just prior to the commencement of an advertising campaign for the subdivision, the company modified the size of the houses allowed. It provided for the construction of smaller houses on a number of lots, starting at 750 square feet and a cost of \$3,000.00.

The company soon began to advertise in Tucson newspapers to spur sales for the development. Advertisements appeared during November and December of 1940 which extolled the virtues of the subdivision. The advertisements emphasized the importance of the subdivision's plan as a way of setting it apart. The company stated: "Catalina Vista is a scientifically planned subdivision ... [that] has eliminated monotonous straight lines without creating a confusing maze of roadways." The company also stressed the importance of the relationship between the plan and FHA approval. According to the sales literature, this was the result of "many months of careful planning by experts."

Catalina Vista was indeed different in its plan than other subdivisions in the immediate area. Rather than utilize a strict grid plan, company officials incorporated curvilinear streets, parks, and open spaces into the design. In many respects, the plan for Catalina Vista looked back to an earlier era of development, reminiscent of the City Beautiful Movement. This type of plan had been used successfully in Tucson, but ten years earlier during the creation of the El Encanto Estates and Colonia Solana subdivisions. At Catalina Vista, company planners stated that "restricted areas are divided by parks and parkways in such a way that there is no conflict, and yet, no sharply dividing line."

Company officials may have been a bit too ambitious with their plan. In August of 1941 registered civil engineer Paul U. Sawyer returned to the drawing board to re-work the northeast corner of the subdivision. The new plan allowed for more street and park planting strips to allow for better access to the lots. Company officials filed the revised plan of the northeast corner of the subdivision with the Pima County Recorder on September 24, 1941.

Despite the advertising blitz and the modifications to the initial plan, initial sales in Catalina Vista were slow. This was most likely due to the national emergency associated with the war effort. To spur sales, Hardy and his wife moved into Leighton Kramer's old stable and George Stonecypher had established a sales office at 2049 East Elm. Despite the presence of the subdivision's principals on the property, buyers were more concerned with other events.

The start of sales in Catalina Vista coincided with the entry of the United States into World War Two after the Japanese attack on Pearl Harbor on December 7, 1941. Only a handful of sales were recorded in 1941, with fewer still in the deep war years of 1942 and 1943. Sales took an upturn in the last half of 1944, after D-Day, and experienced a pronounced increased pace during 1945. However, most sales of lots and home construction in Catalina Vista post-dated the war.

National Register of Historic Places Continuation Sheet

Section Number ___8_ Page 79

BLENMAN-ELM HISTORIC DISTRICT Tucson, Pima, AZ

Although construction in Catalina Vista lagged until the war began to wind down, construction of homes in the more established subdivisions of Olsen's, Blenman, New Deal Acres, and Blenman Annex continued apace. The establishment of Davis-Monthan Air Field and a steady flow of defense dollars to the University of Arizona resulted in more and more people moving to Tucson. Despite war-time restrictions on building materials, residential construction continued.

The best evidence for the development of a crowded residential area in Blenman - Elm was the demand for a new school. Plans for a new school began as early as 1939. Construction of a school required a modification to the restrictive covenants of New Deal Acres, which had originally been drafted to prevent the use of property in the subdivision for public purposes. In September and October of 1939, residents surrounding the school site "in consideration of the benefits which would flow" from the construction of the school, agreed to a modification in the restrictive covenants.

The modification of the restrictive covenants allowed for the construction of Blenman School on Blocks 17 and 18 of New Deal Acres. The name of the school honored Charles Blenman, Tucson pioneering attorney and early homesteader in the neighborhood. The school was completed in time to open in September of 1942.

Following World War Two, development in the Blenman - Elm neighborhood continued at a strong pace. Many temporary visitors to Tucson, exposed to the climate and western lifestyle during the war while serving in the military or defense industry, decided to make the desert community their permanent home. Continued tensions of the Cold War, which burst into flames during the Korean conflict, resulted in steady work for those employed by the military - industrial complex.

The new residents in Tucson that arrived during the war years and stayed after the war had many basic needs such as housing, which resulted in an increase in the number of homes constructed in the neighborhood. These new residents had spiritual needs as well. As a means to address this second need, in April of 1945 Reverend Albert Alsop of the United Lutheran Church in America arrived in Tucson. Reverend Alsop found fertile ground for missionary activities in Tucson, and in May of 1945 Dr. James P. Beason, president of the California Synod of the church, authorized Alsop to purchase a lot in the neighborhood at the corner of Helen Street and Campbell Avenue for a church.

Alsop left Tucson in June of 1945 to continue his missionary work elsewhere, and Pastor Jack Glidewell arrived to oversee organization of what became Our Saviour's Lutheran Church. Clidewell held meetings and services at the YWCA, then at the Roskruge Junior High School as the congregation became larger. In November of 1945, Reverend Titus R. Scholl arrived in Tucson. Reverend Scholl supervised groundbreaking at the chapel site on September 28, 1947. Church members dedicated the new chapel on June 20, 1948. The church purchased additional land in the vicinity of Helen and Campbell in 1951. This allowed for the gradual expansion of church facilities in future years. In 1956, the congregation constructed a new, larger sanctuary. In 1969, members named the original church building the Koch Chapel in honor of Reverend Dr. C. Franklin

OMB Approval No. 1024-0018

United States Department of the Interior National Park Service

National Register of Historic Places Continuation Sheet

Section Number 8 Page 80

BLENMAN-ELM HISTORIC DISTRICT Tucson, Pima, AZ

Koch

Continued demand for residential housing resulted in the construction of homes on existing building lots as well as re-subdivision of larger parcels. In 1946, Kathryn A. Wilson subdivided Block 9 of New Deal Acres. Originally platted for ten lots, the re-subdivision allowed for thirty-two lots and an extension of Waverly Street through the middle of the block. Mrs. Wilson, a widow, filed the plat with the Pima County Recorder on March 14, 1946. Mrs. Wilson established restrictive covenants for the re-subdivision of Block 9. She noted that "these conditions, provisions, restrictions, and covenants are intended to embrace and extend those amended restrictions declared by J.W. Angle and Beulah L. Angle.

In 1947, Herman H. and Grace D. Freeman engineered a re-subdivision of Block 5 of New Deal Acres. In the original subdivision, Block 5 had not been divided into lots at all. The Freeman's re-subdivision created thirty-two lots out of Block 5. The plan also allowed for the creation of Hampton street through the middle of the block. The Freemans filed the plat with the Pima County Recorder on April 11, 1947. The Freemans also established restrictive covenants for their re-subdivision. These followed the others that had been created for New Deal Acres.

Increasing residential development led to the expansion of the Tucson city limits to include portions of the Blenman - Elm neighborhood. In 1946, the Tucson City Council adopted Ordinance No. 1069 which extended the town boundary to include the Catalina Vista neighborhood. In 1948, the Tucson City Council adopted Ordinance No. 1152 which extended the town boundary to include the Blenman Addition. These annexations reflected the growth of Tucson eastward along Speedway to include additional residential areas.

In addition to residential development, the Blenman - Elm neighborhood began to experience increasing business growth in the years following World War Two. With considerable frontage on primary business thoroughfares such as Speedway Boulevard, Campbell Avenue, Country Club Road, and Grant Road, commercial ventures began to have a bigger and bigger impact on the area. One of the earliest businesses along Speedway near the area was the Ester Henderson Studio, located at 1139 E. Speedway by 1940 (now demolished). Mrs. Henderson was a photographer that specialized in portraits.

In 1948, owners of Block 12 in Olsen's Addition began the process to construct a medical and dental building on the property. Benson Bloom and Edward M. Hayden, incorporated as the Medent Building Corporation, prepared a map that established restrictive covenants that would allow the construction of a building to house medical and dental offices. The project attracted the interest of other medical and dental professionals, and the corporation expanded the project by 1950 to allow others to construct additional offices on the property. Construction started in 1951, with some additional buildings added in 1952 and 1953 (BE33-01).

Another conversion to medical office use took place in 1951. When Walter E. & Helen A. Murphey transferred their interest in a portion of Lot 12, Block 1, in New Deal Acres to Ernest L. & Allene Elliston, the couple

National Register of Historic Places Continuation Sheet

Section Number 8 Page 81

BLENMAN-ELM HISTORIC DISTRICT Tucson, Pima, AZ

released a restrictive covenant. This release allowed for the construction of a medical office or clinic on the property.

By 1955, the end of the period of significance for the Blenman - Elm neighborhood, most lots in the area had been filled with residential homes. While a few vacant lots remained, the area had been essentially built-out. After 1955, the historical trend in the neighborhood changed from one of residential home construction to one of an erosion of residential characteristics. Residents began to be concerned with protecting the residential character of the area, particularly on the outskirts of the neighborhood along major streets.

Catalina Vista had its own "coming of age" crisis in the mid-fifties. As early as 1953, the park lots, planting strips, and roads were showing the effects of time. Residents petitioned the City of Tucson to improve the roads. It responded by installing new pavement, curbs and drainage. This stopped complaints for a time, but landscaping of the park tracts was still contentious. An agreement was reached with residents to install Mexican fan palms. The new landscaping was complete by 1956.

This change in the area is best exemplified by events in 1957. Owners of land in Blocks 1, 2, 3, 4, and 5 of Blenman Addition agreed to allow business use of these blocks. This covered property along the north side of Speedway Boulevard from Country Club Road to Forgeus Avenue. This agreement was, in part, a means to settle a suit that resulted from the City of Tucson changing the zoning of the area from residential (R-3) to business (B-1). In a document that released the restrictions on part of this property, the owners commented on the changes that had occurred since the first covenents were filed in 1937:

[I]n the intervening twenty years the character of the neighborhood [encompassing the designated blocks] has changed from a quiet residential to a business or commercial area, and said property bounded on the south by Speedway and on the east by Country Club Road, both of which are main arteries of traffic, the resulting noise and congestion making said lots entirely unsuited to residential use.

Outstanding Residents of Blenman-Elm, 1903-1955

Early residents within the Blenman - Elm neighborhood include many persons significant to our past. Many of these individuals were instrumental in the early development, settlement, and growth of Tucson and the State of Arizona. Some residents achieved recognition for their accomplishments on the national level. Although not a complete list, described below are some of the more prominent residents of the Blenman-Elm neighborhood, in alphabetical order.

Jerry Bacon, 3009 E. Drachman (BE59-10)

Jerry Marie Bacon was a winter visitor to Tucson during her later years. She was mother-in-law to local car dealer Kelley Rollings. She had lived in Tucson from 1941 through 1950. Her husband, Donald, was president of several large business firms in Michigan.

National Register of Historic Places Continuation Sheet

Section Number 8 Page 82

BLENMAN-ELM HISTORIC DISTRICT Tucson, Pima, AZ

Henry Berman, 2900 E. Adams (BE58-01)

Mr. Berman was a Tucson resident for thirty-one years. He founded Copper State Mercantile Co., Inc., a wholesale toy distribution firm, after his arrival from New York in 1944. Berman was a member of the Tucson Lions Club and the Tucson chapter of the Knights of Pythias. He belonged to Congregation Anshei Israel.

Clarance A. Betts, 1137 N. Tucson Blvd. (BE90-06)

Clarance A. Betts was the owner and operator of the Betts Printing Company in Tucson. Betts, called Pappy by his friends, got his start in the printing business when he was only nine years old. He operated a large printing firm in Kansas City, Missouri, for twenty-five years before coming to Tucson for his health in 1940. After his arrival in Tucson, Betts acquired a small local firm and quickly built it into a substantial enterprise. Beyond his printing skills, Betts achieved local notoriety as a member of "BBB Enterprises," a name for Betts and his two friends Fred L. Blanc and Martin H. Baldwin. The three men developed a reputation as practical jokers, and many of their stunts are still remembered and talked about today. After his retirement from the printing business in 1955, Betts took a seat on the Tucson School District No. 1 board.

Martha Breasted, 2149 E. Adams (BE46-03)

Martha Breasted was the daughter of Isabella Greenway, who served in Congress from 1933 to 1937 and developed the Arizona Inn. Her stepfather was John C. Greenway, a mining engineer who developed copper mines in Bisbee and Ajo. Her brother, John S. Greenway, ran the Arizona Inn. In 1933, she married Charles Breasted. Mrs. Breasted founded Operation Democracy in 1948, which served as an information clearinghouse to communities in Europe after World War Two. She moved to Tucson n 1949 and spent much of her life devoted to conservation and preservation of the natural and built environment. This included the family ranch, the Quarter Circle Double X cattle ranch near Williams and the Dinsmore Farm in Boone County, Kentucky. In 1988, she and brother John donated the Dinsmore Farm and surrounding acreage to the Kentucky Nature Conservancy.

Elisa Brena, 2824 E. Adams (BE57-05)

Mrs. Brena was born in Culiacan, Mexico, in 1901. She came to Tucson in 1917 with other members of her family to escape the violence associated with the Mexican revolution. Her parents were wealthy ranch owners in Mexico. Her grandfather Ramon Corona, Sr., was a Mexican general during the presidency of Benito Juárez. Corona accepted the sword of the Emperor Maximilian when he resigned, thus ending the French intervention in Mexico in 1867. Shortly after her arrival in Tucson, Elisa married Raymond Brena. Mr. Brena developed a warehousing and distribution firm in Tucson's warehouse district. He was also one of the founding members of the first Knights of Columbus chapters in Tucson. Mrs. Brena was active in the affairs of her church, Ss. Peter and Paul's Catholic Church in the Blenman - Elm neighborhood.

National Park Service

National Register of Historic Places Continuation Sheet

Section Number ___8_ Page 83

BLENMAN-ELM HISTORIC DISTRICT Tucson, Pima, AZ

Milt Campbell, 2803 E. Drachman (BE57-12)

Milt Campbell was a long time dairyman. A Navy veteran, he sold ice cream from his None Nicer Ice Creamery to trainees at the University of Arizona during World War Two. Campbell originally moved to Tucson from Colorado in 1921. After his retirement from the dairy industry in 1975, Mr. Campbell became a docent for the Arizona Historical Society. He took particular pride in sharing his experiences with young people by providing a close and personal perspective on the past.

Wanda Campbell, 2803 E. Drachman (BE57-12)

Mrs. Milt Campbell was a long-time resident of Tucson. She was born in Colorado and moved to Tucson in 1931. She married Milton Campbell on December 1, 1931. Mrs. Campbell was active in the Tucson Symphony Women's Association, and gave strong support to the Tucson Boys Club. She was a long-time member of the First United Methodist Church.

Mary D. Carter, 3004 E. Adams (BE59-02)

Mary DeMoss Carter was a Tucson resident for over forty years at the time of her death. Mrs. Carter was prominent in women's Masonic organizations. She was the past president of the Eastern Star Arizona Chapter No. 2. She was an avid hunter and member of the Arizona Wildlife Federation. She was also active with the Catalina Methodist Church. She was married to Edgar Carter, one of the first Tucsonans to open a motor freight business when trucks began to replace trains as a dominant form of transport. He was manager of the Consolidated Motor Freight Lines in Tucson.

Lemuel DeWitt Darrow, 1135 N. Plumer (BE93-07)

Darrow was a professor for more than twenty years at the University of Arizona. Although he studied law at one time and received a law degree in 1912, Darrow spent most of his career in mechanical engineering. He arrived at the University of Arizona in Tucson in 1917 to become professor and head of the mechanical arts department. He continued in that position until his death in 1937. Darrow was a 32nd degree Mason. Scottish Rite, a member of the Epes Randolph Lodge.

Bernice Doolen, 2103 E. Mabel (BE69-14)

Mrs. Doolen was a long-time first grade teacher in Tucson. She began her career in 1950 and worked continuously until her retirement in 1967 at Cragin Elementary School. She came out of retirement in 1968 to teach for a short period at Wright Elementary School. Mrs. Doolen was the widow of Bryan C. "Bud" Doolen, Tucson High School basketball coach for twenty years. Doolen Middle School was named in his honor.

Mary Frances Dow, 2531 E. Drachman (BE54-09)

Mrs. Dow was a native Tucsonan, a graduate of Tucson High School in 1931, and a graduate of the University of Arizona in 1935. She spent twenty-six years as a teacher in the Tucson School District. She taught at Roskruge, Miles, and Peter Howell elementary schools. She particularly enjoyed teaching fourth

National Register of Historic Places Continuation Sheet

Section Number 8 Page 84

BLENMAN-ELM HISTORIC DISTRICT Tucson, Pima, AZ

graders. She was active as a volunteer for the Arizona Historical Society after her retirement in 1976. She was also active as a member of the UA Alpha Phi sorority, Delta Kappa Gamma honorary sorority, Pima County Retired Teachers Association, the National Society of Professional Engineers auxiliary, and Ss. Peter and Paul Catholic Church.

Wayne Cole Foster, 2900 E. Adams (BE58-01)

Mr. Foster was a 1935 graduate of the University of Arizona. He was a mechanical engineer in Tucson until 1962. In his later years, he worked as a mechanical engineer for the City of Phoenix. He retired in 1973. He died in Phoenix in 1985.

Ina Estelle Gittings, 1931 E. Lee St. (BE30-07)

While many Tucsonans are familiar with Ina Road on the city's northwest side, few know that it honors Ina Estelle Gittings (and fewer still know it should be correctly pronounced "eena"). Miss Gittings was the long-time director of physical education for women at the University of Arizona. Sometimes called "Girls Athletics," PE was a requirement and no one was spared due to handicap or illness. Those who could not participate in physical activities took classroom courses on health. Not content to confine herself to the University sphere, Miss Gittings pioneered a homestead at the intersection of today's Oracle and Ina Roads. The ranch served as a favorite location for student and faculty leisure events. Miss Gittings spent thirty-four years at the University, retiring in 1955. In addition to her association with the University, Miss Gittings was on the board of the Southern Arizona School for Boys, a member of the Women's Overseas Service League, a member of the Red Cross Board of Directors, the American Physical Education Association, and the Arizona Education Society - to name a few. She was the author of many articles in professional journals and magazines.

James Herron, 2017 E. Lee (BE31-09)

Mr. Herron spent a lifetime in law enforcement, eventually rising to the position of undersheriff for Pima County. Despite a long career starting in 1928 and continuing until 1953, Herron was most famous as the person who captured John Dillinger in Tucson. In 1934, a group of men arrived at the railroad depot with some very heavy traveling bags. They carried the bags across the street to the Congress Hotel, a common destination for travelers. The men had the misfortune to check into the hotel shortly before a fire broke out on January 21, 1934. They were insistent in persuading firemen William Benedict and Kenneth Pender to go back into the burning building to retrieve the heavy and expensive traveling bags. This piqued the curiosity of the authorities, who made an investigation. It turned out that the bags contained an arsenal of weapons and that the men were members of the Dillinger Gang, accompanied by none other than John Dillinger himself. The Tucson police, led by James Herron, then managed to round up one of the most notorious groups of criminals in the United States without firing a shot. Although most renown for this one incident, Herron was a professional law enforcement officer with an entire career of service. He was active with the American Legion, Elks Club, Knights of Columbus, and the Arizona Historical Society.

National Park Service

National Register of Historic Places Continuation Sheet

Section Number 8 Page 85

BLENMAN-ELM HISTORIC DISTRICT Tucson, Pima, AZ

Noble M. Hiser, 3019 E. Drachman (BE59-09)

Mr. Hiser was an educator and administrator in the Tucson Unified School District for thirty-four years. He started teaching in the district in 1930. He rose to the position of principal of Wakefield Junior High School from 1942 to 1957, then served as principal of Townsend Junior High from 1957 to 1963. He spent his last year in the district as assistant superintendent in 1964. Although Hiser had lived in Tucson for fifty-two years, he moved to Canyon Lake, Texas, in 1981. Hiser died in 1983. He was a member of the Trinity Presbyterian Church, National Knights of the Round Table, and the Tucson Retired Teachers Association.

Ulah Hudlow, 2034 E. Lee (BE47-06)

Miss Hudlow spent thirty-four years working in the schools of Tucson. She started as a teacher in Drachman School in 1921, then shifted to Roskruge School in 1925. In 1926 she started work as a first grade teacher in University Heights School. She then taught second grade until she assumed the post of University Heights principal in 1948. She continued as principal of University Heights until her retirement in 1955.

Florence Hughes, 2702 E. Drachman (BE63-01)

Mrs Hughes was a widow, raised in the Dakotas where she met and married her husband. Both were homesteaders. They combined their land holdings to make a large ranch. She later became a teacher in Tucson, and became known as an innovator of educational materials.

Eugene P. Hunziker, 2512 E. Drachman (BE65-03)

Mr. Hunziker spent thirty-four years in the construction industry in Tucson. He started his own firm, E.P. Hunziker Construction Co., after graduating from the University of Arizona in 1936. In addition to his construction firm, Mr. Hunziker maintained a practice as a consulting engineer in his capacity as president of the Associated Engineering Co. He was a director of the Thunderbird Leasing Corporation in Phoenix, and also the president of the Marana Water Co. He belonged to the Old Pueblo Club, Tucson Country Club, and Phi Delta Thelta fraternity. He was very active in the early creation of the Arizona-Sonora Desert Museum.

Augustine E. "Teen" Jacome, 2940 E. Mabel (BE82-05)

A native Tucsonan from a prominent family, Mr. Jacome was a longtime Tucson businessman. The youngest of thirteen children, he was born in 1912 to Tucson pioneers Carlos and Dionicia Jacome. He dedicated himself to working at the family business in downtown Tucson -- Jacome's Department Store -until it closed in 1980. Mr. Jacome started as a stock boy and retired as senior vice president. He was a member of the Optimists Club, a charter member of the Caballeros del Sol, a member of the Tucson Chamber of Commerce, and of Ss. Peter and Paul Catholic Church.

National Park Service

National Register of Historic Places Continuation Sheet

Section Number 8 Page 86

BLENMAN-ELM HISTORIC DISTRICT Tucson, Pima, AZ

Mrs. Kalil was a twenty-five year resident of Tucson. Originally a native of Beirut, Lebanon, she came to Tucson from El Paso in 1945. She died in 1970.

Nona Korfhage, 3005 E. Drachman (BE59-11)

Miss Korfage was a long-time teacher in Tucson. Sources differ regarding her early years, with dates of either 1928 or 1931 being given as when she graduated from the University of Arizona. She taught at Davis Elementary School, Roskruge Junior High, Tucson High School, and Catalina High School. She held the position of chairwoman of the social-studies department at Catalina High School when she retired in 1970. She died in 1988.

Herbert F. Krucker, 2111 E. Adams (BE46-01)

Judge Herbert F. Krucker practiced law in Arizona for fifty years before his death at the age of seventy-four in 1981. He received his law degree from the University of Arizona in 1930. During World War Two he served with General George S. Patton's 4th Armored Division in Europe. He was awarded the Legion of Merit, the Bronze Star, and the French Croix de Guerre with two palms. After the war, he worked with Supreme Court Justice Robert H. Jackson in the Nuremberg war crimes trials. He became a Superior Court judge for Pima County in 1954 and served until 1964, when he was appointed to the Arizona Court of Appeals. He served as chief judge of the court's Division 2 from 1965 to 1976. He retired from the bench, but continued to practice law until his death. He was on the board of trustees of Tucson Medical Center, a member of the Old Pueblo Club, American Bar Association, Arizona State Bar Association, Pima County Bar Association, and Arizona Judges Association.

W.H. Loerpabel, 2821 E. Drachman (BE57-08)

W.H. Loerpabel was a mining engineer. He worked for the American Smelting and Refining Company (ASARCO). He served the company in many positions throughout the world, including the Pacific Northwest and Mexico. Loerpabel assumed the position of office manager for the southwest division of ASARCO in 1940.

John I. Reilly and Helen E. Reilly (nee Mahoney), 3008 E. Helen (BE84-02)

This marriage linked two prominent Tucson families, the Reillys and the Mahoneys. Helen Mahoney is associated with the "Mahoney Block" and the commercial strip.

Matt H. Mansfield, 3011 E. Helen (BE83-10)

Like many others, Matt Mansfield came to Tucson for his health. He arrived in 1912 and in 1917 he acquired an interest in the J.C. Penny company. After taking positions at several other mercantile stores to learn the business, he became part-owner and manager of the Tucson branch of the chain in 1920. He spent the next twenty-five years as the manager of the Tucson store. Mansfield was active in community affairs, including a term as president of the Kiwanis Club, a member of the Chamber of Commerce, a founding member of the Sunshine Climate Club, and a member of the board of trustees for the First Methodist

National Park Service

National Register of Historic Places Continuation Sheet

Section Number 8 Page 87

BLENMAN-ELM HISTORIC DISTRICT Tucson, Pima, AZ

Church.

John C. Merino, 2649 E. Drachman (BE55-08)

Mr. Merino was the general manager and vice president of the Tucson Broadcasting Company. This firm operated radio station KTUC in the forties. Merino was active in civic affairs, including membership in the Rotary and Junior Chamber of Commerce.

Marguerite Alma Clark Miller, 2507 E. Drachman (BE54-13)

Mrs. Miller was a free-lance journalist, dormitory counselor, and librarian. She was the first woman to graduate from the University of Michigan's journalism school. She spent twenty-five years writing for magazines in the Detroit area. In 1947, she received a master's degree in counseling from Whittier College in California and came to Tucson in 1948. She worked as a dorm mother at Gila Hall on the University campus. She also was instrumental in establishing the library at the Newman Center on campus, then called the Newman Club. For her work there she was named a member of the John Henry Newman Honorary Society. After she retired from the University she continued to write for several years.

Nelle Miller, 1216 N. Plumer (BE75-15)

Miss Miller was a long-time educator. She graduated from the University of Wisconsin in 1904 with a degree in mathematics. She taught at several schools in Wisconsin before moving to Tucson in 1913, where she taught at Tucson High School. After receiving her master's degree from the University of Wisconsin in 1923, she joined the mathematics faculty of the University of Arizona in 1927. She was a member of several social and academic sororities.

Claude S. Monier, 2104 E. Mabel (BE74-01)

Claude Monier was the son of Quintus Monier, a pioneering Tucson masonry contractor. His father was one of the earliest buyers in Olsen's Addition. Claude Monier started his own company, the Claude Monier Building Company. He had attended the University of Arizona, and was a member of the Elks Club and Lions Club. He died an untimely death in 1936.

Paul Monier, 1215 N. Plumer (BE74-09)

Paul Monier was another son of building contractor Quintus Monier. Paul Monier went into business and real estate ventures. In 1937, his realty firm of Solot and Monier were the exclusive agents for the sale of lots in the Blenman Addition. In addition to his business interests, Paul Monier had considerable musical talent as a vocalist and choir director.

W.E. Murphey, Jr., 2933 E. Helen St. (BE82-07)

Walter Edgar Murphey was the son of Walter E. Murphey, a prominent Tucson real estate developer who had arrived in Tucson in 1898. The younger Murphey graduated from Tucson public schools then attended the University of Arizona for two years. In 1921, the elder Murphey sold his real estate and insurance

National Register of Historic Places Continuation Sheet

Section Number ___8_ Page 88

BLENMAN-ELM HISTORIC DISTRICT Tucson, Pima, AZ

business to his namesake. Murphey went on to a successful and prosperous career of his own, developing several subdivisions and suburban tracts in town.

Dines Nelson, 2533 E. Helen (BE78-09)

Dines Nelson was president of the board of trustees for the Arizona-Sonora Desert Museum when he died at the age of 57. He moved to Tucson in 1929, graduated from the University of Arizona, and served with the US Navy in World War Two. He had a varied career as a rancher, pilot, and church warden.

Sybil Juliani (Ellinwood) Pierce, 2808 E. Adams (BE57-03)

An Arizona native, Mrs. Pierce was born in Prescott and moved to Tucson at the tender age of one with her parents. She was a life-long resident ever since. She attended Tucson public schools and graduated from the University of Arizona. Her father was Harry O. Juliani, one of the co-founders of the Tucson Symphony. Best known as a journalist and a civic leader, Mrs. Pierce worked as a feature writer for the *Arizona Daily Star*. She was also an associate editor for the *Journal of Arizona History*. Her first husband, Tom Ellinwood, was the executive editor of the *Star* for several years in the fifties, later becoming an editorial cartoonist. Ellinwood's father was also executive editor for the newspaper. The Ellinwood family owned forty-nine percent of the *Star* from 1924 until 1965. Sybil married Thorne Pierce in 1977. Mrs. Pierce was active in several community organizations, including serving as a member of the Citizens Planning Committee, member of Los Padrinos de la Casa Cordova, a charter member of the Tucson Festival Society, a member of the Junior League of Tucson, and of the League of Women Voters. After falling ill with cancer, Mrs. Pierce directed that instead of a funeral service a memorial concert should be held in her honor. She died in 1980.

John Bishop Prater, 2935 E. Drachman (BE58-09)

Mr. Prater moved to Tucson in 1928, bringing his wife Stella Tracy to the desert city for her health. She died in 1933. In 1934, he married Emily Brodus. Mr. Prater took a job with the power company, soon becoming superintendent in its gas engineering department. This firm became Tucson, Gas, Electric Light and Power Co. He retired in 1961. Mr. Prater served as president of the federal credit union for the utility for five years. He was active in the Methodist Church for eighty years, teaching Sunday School and singing in the choir. He sang for many years in the choir of the University Methodist Church, now Catalina United Methodist Church. Mr. Prater was a 32nd degree Mason, a member of both Scottish and York rites.

Carlos Ronstadt, 2815 E. Mabel (BE62-10)

Member of a prominent Tucson family, Carlos Ronstadt was most closely associated with the cattle industry. After the death of his father Joseph M. Rondstadt in 1933, Carlos managed the Santa Margarita Ranch and Cattle Company. He later organized his own Baboquivari Cattle Co., San Jose Ranch, and Aqua Linda Farm. His business activities led him to involvement with many civic duties. He was president of the Arizona Cattle Growers Association, a board member of the Arizona Livestock Production Credit Association, and on the executive committee of the American National Cattlemen's Association. He was

National Park Service

National Register of Historic Places Continuation Sheet

Section Number 8 Page 89

BLENMAN-ELM HISTORIC DISTRICT Tucson, Pima, AZ

also chairman of the Tucson Water Resources Committee, a member of the Governor's Underground Water Code Committee, and a member of a subcommittee of the Central Arizona Project Association. He was on the board of directors of the Southern Arizona Bank and Trust and the Tucson Gas & Electric Co.

Stuart Sanger, 2215 E. Drachman (BE51-10)

Stuart Sanger was a physician. With his mother, Tucson resident and Planned Parenthood founder Margaret Sanger, Stuart helped found the Tucson Medical Center. Stuart Sanger served the medical center as its chief of staff in 1951 and 1952. Sanger graduated from Yale University and Cornell Medical School. He served in World War Two. After his discharge from the Army Medical Corps, he returned to Tucson and established a private practice. He retired in 1965. Dr. Sanger was a member of the Tucson Medical Society, the American Medical Association, Tucson Country Club, and the Old Pueblo Club.

Marcel "Bud" Schaller, 3004 E. Mabel (BE83-01)

Mr. Schaller was a long-time letter carrier for the U.S. Post Office. Born in Nebraska, Schaller moved with his family to Tucson when he was two years old. He graduated from Tucson High School in 1942, then he enlisted in the Navy. He earned a Victory Medal for three years of service in the Pacific. He returned to Tucson and the post office, where he worked until his retirement in 1977. He spent most his time in the Blenman - Elm neighborhood where he was remembered as a good neighbor. He spent hours of his own time keeping the area clean, and working for as little as \$2.00 an hour to help neighbors with their coolers or other odd jobs.

Sophia M. Schwartz, 1137 Tucson Blvd. (BE90-06)

Sophia M. Schwartz operated the Schwartz Children's Home out of this residence starting in the late thirties and continuing through the forties. This boarding home served as a location where children could be treated for asthma, sinus, and arthritis conditions. The home was designed by noted Tucson architect Josias T. Joesler.

Milton C.F. Semhoff, 2649 E. Drachman (BE55-08)

Dr. Semhoff was a pediatrician in Tucson. He arrived in Tucson in 1939 as a doctor for the Civilian Conservation Corps. After service as an Army doctor in World War Two, Semhoff returned to settle in Tucson. He was in private practice from 1944 until 1971. In 1971, Dr. Semhoff took the post as director of child health services for Pima County. He retired from the county in 1976.

William A. Small, Jr., 2100 E. Adams (BE50-01)

Mr. Small was the son of Tucson Citizen publisher William Small, who ran the paper from 1950 until 1966. Mr. Small took over the position of publisher from his father in 1966. An intensely private man, Small preferred to keep his own name out of the newspapers. He was a dedicated philanthropist who established the Stonewall Foundation in 1966, which has served to support civic causes in Tucson. These have included the Arizona-Sonora Desert Museum, the Arizona Theater Company, Casa de los Ninos, Carondolet Health

National Register of Historic Places Continuation Sheet

Section Number 8 Page 90

BLENMAN-ELM HISTORIC DISTRICT Tucson, Pima, AZ

Services, KUAT, Southern Arizona Planned Parenthood, the Tucson Museum of Art, the Tucson Symphony Association, and Up With People.

M.H. Starkweather, 2111 E. Adams (BE46-01)

Starkweather was one of Tucson's most prominent architects. He came to Tucson in 1915. He founded the Tucson Blueprint Co. In 1917 and began his practice as an architect. He left for a stint in World War One, then returned to Tucson to continue a prolific career. Some of his commissions included the Arizona Inn, about a dozen homes in the El Encanto Estates subdivision, several schools, and his own home at 2111 E. Adams. His school commissons included Carillo, Drachman, Bonillas, and Doolen junior high schools, Tucson High Stadium, St. John's Parish School, and St. Joseph's Academy. Starkweather made an important contribution to the community by serving on the Tucson Planning and Zoning Commission. He was elected to the Tucson City Council in 1924, and as president of the county Board of Health in 1926. He also helped to organize the Arizona chapter of the American Institute of Architects in 1937. He was named a fellow of the AIA in 1968 for his public service. He was also very active in the Elks Lodge, serving as exalted ruler, state president, and grand lodge officer.

Tom Wallace, Sr., 2811 E. Drachman (BE57-09)

Tom Wallace was a pioneer in the radio and television industry. A native of Bisbee and a 1922 graduate of the University of Arizona, Wallace spent his early radio career in California and Illinois. He was first on the air with a morning television program in Chicago after World War Two. In 1949, he and partner Tom Brenneman received a license to operate radio station KTKT in Tucson. He sold the station in 1960.

Marian and F.L. Zeloske, 2933 E. Helen St. (BE82-07)

Marian owned what became the Blenman Annex (see pg. 17). Dr. Zeloske owned the Polar Water System, located at 1842 E. Sixth Street. As late as the early 1950s neighbors paid their water bills at the kitchen door of 2933 E. Helen St. Marian modified the CC & Rs for the Blenman Annex to allow concrete, brick, adobe or stone residences, but allowed frame and stucco garages. Their home was brick, with a frame and stucco garage.

Historic Context Two: The Evolution of Architectural Styles in Tucson, 1900-1955

Although several architectural styles are represented within the proposed Blenman-Elm Historic District reflecting its 55+-year period of development, it is considered architecturally most significant as the vanguard neighborhood of Ranch Style houses in Tucson. Prior to the development of the Blenman-Elm area, most early twentieth century neighborhoods (like Sam Hughes, Menlo Park, Speedway-Drachman) were filled with houses of the Bungalow and Spanish Eclectic Styles. And between 1880 and 1905 the Anglo-American homes of Tucson were constructed in the popular styles of the Victorian Era (i.e., Queen Anne, Neoclassical, Greek Revival). These nationally popular high styles overlapped the traditional Hispanic vernacular "styles" which characterized "The Old Pueblo" from the time of Spanish settlement in the area in 1770.

OMB Approval No. 1024-0018

United States Department of the Interior National Park Service

National Register of Historic Places Continuation Sheet

Section Number 8 Page 91

BLENMAN-ELM HISTORIC DISTRICT Tucson, Pima, AZ

The adobe construction of the Spanish and Mexican residents of Tucson during the Spanish/Mexican Era (1770-1848) was influenced by the introduction of Anglo-American building materials and Eastern styles. During this Transitional Era (1848-1880), existing Mexican-built adobe buildings were transformed by the addition of imported manufactured building materials such as windows, doors, and metal or shingle roofing. The major transformation of the Sonoran buildings was the superimposition of light-weight pitched roofs atop the flat-roofed adobes. As more Anglo-Americans settled in Tucson the character of the architecture slowly began to change evolving from the Transformed Sonoran Phase to the Anglo Territorial Phase. The newcomers used adobe, the traditional Sonoran construction material, to build their high-style Mid-western houses.

It was with the coming of the transcontinental railroad to Tucson in 1880 that the Anglo-Americans could import enough manufactured building materials and could establish brickyards. They were then free to shun the local adobe construction methods and to transform the character of the vernacular Mexican town into a respectable Victorian American city. But the pendulum of architectural trends always seems to swing between the traditional and the modern. And so it goes in Tucson, for the influence of its Spanish roots will be seen again in the unique Territorial Ranch Style houses of the Blenman-Elm neighborhood during the mid-twentieth century.

Because the Blenman-Elm neighborhood began development more than twenty years into the Anglo Era, no architecture from the Transitional Era was built there. The earliest surviving building in the neighborhood is the House (BE75-14) at 1208 N. Plumer Avenue. This 1900 Victorian Hipped-box Style house was sensitively modified during the historic period with the addition of a Bungalow Style front verandah. A similar modernization of an 1895 Queen Anne house with an added bungalow porch is seen in the National Register-listed Niels Petersen House in Tempe, Arizona.

Contemporaneous with the Victorian Era cottages, one of the earliest architectural styles found in the Blenman-Elm neighborhood is not a style at all, but rather a simple vernacular Anglo-American tradition of residential construction called National Folk. A vernacular building tradition existed simultaneously in Tucson for the Hispanic residents (Sonoran style) and for the Anglo residents (National Folk). This Anglo construction tradition was first seen in Tucson in simple Anglo-American homes built after the coming of the railroad in 1880. The transcontinental railroad brought both high styles and vernacular styles from the Midwest and California. National Folk houses continued being built throughout the New Deal Era, 1933-1940, as the Early Ranch Style houses generally came into popular favor.

Characteristics of the National Folk vernacular houses include rectangular, square, or L-shaped, one-story buildings. The massing is usually defined as gable-front, gable-front-and-wing, hall-and-parlor, I-plan. The gabled roofs are sheathed with wood shingles, asphalt or asbestos shingles, or corrugated sheet metal. Porches integral with the gabled roof or attached as a shed roof were often part of the home. The floors were usually raised and constructed of wood. The walls were constructed of frame, stone, adobe, brick or concrete block (in

OMB Approval No. 1024-0018

United States Department of the Interior National Park Service

National Register of Historic Places Continuation Sheet

Section	Number	8	Page	92

BLENMAN-ELM HISTORIC DISTRICT Tucson, Pima, AZ

later homes), and sheathed with wood siding, weatherboard, clapboard, board-and-batten, stucco, stone, brick, or painted concrete block. Tall rectangular double-hung windows and doors were commonly found in this style. The National Folk houses lacked decorative ornamentation that could be considered as character-defining elements.

A handful of the homes in the proposed Blenman-Elm Historic District fall under the architectural style----Bungalow. This style of architecture, originating in California in the early 1900s, was popular in Tucson from 1910-1940. Characteristics of the Bungalow style include single story simple, box-like massing with medium-pitched hipped or gabled roofs. Large front porches and symmetrical facades with pairs of double-hung windows are also character-defining elements of the style. The Bungalow style is subdivided into three substyles----Classical, Craftsman, and California. Each of these substyles contains the primary characteristics, i.e., gabled roofs, deep overhangs, front porches, but differ in the detailing. Only the Classical Bungalow substyle can be found within the neighborhood. The Classical Bungalow is very modest in its trim and detailing. The windows many times will contain multiple panes in the upper lights.

In the mid-1920s, a whole sequence of stylistic treatments drawing from large segments of the historical range of European (especially Spanish) housing styles, known as Period Revival styles began to crop up in the Tucson area. The first of these styles is the Tudor Revival style that stems from medieval English building traditions. The Tudor Revival style can be characterized by its rectangular or "L" shaped plans and very high-pitched roofs. The front facades are usually asymmetrical in layout. Small portals or vestibules are common rather than large front porches. The roofs are generally sheathed with wood or slate shingles. The windows can be characterized as small-paned casements in flat-topped, Tudor, Gothic, or round-arched openings.

Another Revival styles found in the proposed Blenman-Elm Historic District is the Colonial Revival style. This style is typically the least popular of the Revival styles found in Tucson. As the name suggests, the decorative vocabulary of early America was used to dignify small homes. Homes of this style evolve from residential irchitecture of New England during the seventeenth and eighteenth centuries. Characteristics of the homes ound in Tucson include single-story rectangular or L-shaped buildings with the long facade facing the street. The simple box-like massing has light colored walls of wood siding, stucco, wood shingles, or painted brick. The roofs are usually low-to-medium-pitched gable with the broadside facing the street. A gabled or shed roof orch is supported by wood posts. The door and window openings are usually rectangular in shape to receive rulti-pane over multi-pane double-hung windows.

the mid-1930s, a new style loosely based on early Spanish Colonial buildings modified somewhat from rlier Period Revival style buildings, gained popularity in California. This style, the Ranch style of housing rst appeared in Tucson in the mid-to-late 1930s, but became dominant during the years following World War. The Ranch style homes in the Blenman-Elm neighborhood reflect the resurgence of residential development Tucson during the New Deal years.

National Park Service

National Register of Historic Places Continuation Sheet

Section Number8_ Page 94		BLENMAN-ELM HISTORIC DISTRICT Tucson, Pima, AZ
Early Ranch	87	
Classic Ranch	394	
Spanish Colonial Ranch	. 7	
Contemporary	85	
Commercial Box	11	

National Register of Historic Places Continuation Sheet

Section	Number	8	Page	93

BLENMAN-ELM HISTORIC DISTRICT Tucson, Pima, AZ

The Ranch Style developed several sub-styles during the course of its national popularity from 1935 to about 1965. The initial Ranch sub-style was called <u>Early Ranch</u>. This sub-style of Ranch architecture drew from earlier vernacular traditions as well as introducing new stylistic elements. They typically were built with raised wood floors and wood double-hung or wood or steel casement windows. Because the Early Ranch houses were usually built on narrow, deep lots, they were small in scale and had a detached garage in the backyard. This massing differed greatly from the later rambling <u>California Ranch</u> houses with double carports that were built on shallow, wide lots.

The Classic Ranch Style house is characterized by one story, rectangular or L-shaped structures with low-pitched gable or hipped roofs. Classic Ranch houses differ from Early Ranch houses because they are constructed with a concrete floor-slab on grade rather than a raised wood floor with a crawlspace. Small wood frame porches occur over the entry or at the juncture of the intersecting roofs. A variety of materials can be found with this style including brick masonry, painted or unpainted; stucco over wood frame; and concrete masonry units, painted or unpainted. The windows are usually steel casement or fixed with multiple lights. Occasionally, corner windows can be found. Decorative elements include horizontal wood siding at gable ends and occasionally wood shutters flanking windows. Occasionally a Ranch Style house may be distinguished as a Spanish Colonial Revival Ranch because of details such as clay tile roofs or stuccoed walls.

The vast majority of all the homes found within the proposed Blenman-Elm Historic District fall in the Classic Ranch Style with examples of Early Ranch Style and a sub-style unique to Tucson, the <u>Territorial Ranch Style</u>. The Territorial Ranch Style house is very similar to the Early or Classic Ranch but is distinguished by its flat roof and parapets with coping bricks. This box-like massing and flat roof reflects the influence of the local Sonoran row houses of the Barrio Historico. Most often the Territorial Ranch houses are built of brick which may be finished in a variety of ways: natural, painted, stuccoed, or (unique to Tucson) lightly mortar-washed.

ARCHITECTURAL STYLE DISTRIBUTION

Number of Properties
44
3
1
8
4
1
37
92
3
133
50

National Park Service

National Register of Historic Places Continuation Sheet

Section Number 9 Page 95

BLENMAN-ELM HISTORIC DISTRICT Tucson, Pima, AZ

BIBLIOGRAPHY

Primary Sources and Archive Collections:

Arizona Historical Society, Tucson

Biographical files.

City Directories.

Maps.

Photographs.

Sanborn fire insurance maps.

Bureau of Land Management, Phoenix

Homestead and patent records, Section 5, Township 14 South, Range 14 East:

Calvert Wilson

#627, 10/16/1891

Lots 3 & 4 and the South 1/2 of Northwest 1/4

Cash entry, 165.23 acres

Andrew Olsen

#814, 1/11/1892

Southwest 1/4

Cash entry, 160 acres

Charles Blenman

#1275, 12/4/1903

Southeast 1/4

Homestead entry, 160 acres

Hollie Little

#1626, 7/26/1904

Lots 1 & 2 and the South 1/2 of the Northeast 1/4

Cash entry, 156.39 acres

City of Tucson

Annexation chronology.

Building permits.

Zoning maps.

Pima County Assessor, Tucson

Assessors parcel maps.

Pima County Recorder, Tucson

National Park Service

National Register of Historic Places Continuation Sheet

Section Number 9 Page 96

BLENMAN-ELM HISTORIC DISTRICT Tucson, Pima, AZ

Book of Deeds (property transactions).

Book of Miscellaneous Records (covenants and restrictions):

Blenman Misc. Book 59, page 391

Misc. Book 59, page 506 Misc. Book 61, page 488 Docket 1103, page 68 Docket 1233, page 92

Blenman Annex Misc. Book 69, page 214

Misc. Book 69, page 329 Misc. Book 70, page 97

Olsen's Misc. Book 63, page 269

Docket 128, page 478 Docket 248, page 180

New Deal Acres Misc. Book 58, page 461

Misc. Book 61, page 77 Misc. Book 64, page 439 Misc. Book 68, page 299 Misc. Book 97, page 189 Misc. Book 110, page 229 Docket 356, page 575

Subdivision plat maps:

Map Book 43, Page 10, Vogel Wolff Place (1989)

Map Book 42, Page 100, Pete's Grove (1989)

Map Book 35, Page 96, East Elm Place (1983)

Map Book 30, Page 92, 2121 N. Country Club Condo (1979)

Map Book 28, Page 16, Bentley Place (1976)

Map Book 27, Page 67, Halland Square Condo (1976)

Map Book 8, Page 94, Blenman Annexed Area (1948)

Map Book 8, Page 29, New Deal Acres Re-sub (1947)

Map Book 7, Page 74, New Deal Acres Re-sub (1946)

Map Book 7, Page 32, Catalina Vista Re-sub (1941)

Map Book 7, Page 21, Catalina Vista (1940)

Map Book 7, Page 12, Blenman Annex (1939)

Map Book 7, Page 7, New Deal Acres Re-sub (1939)

Map Book 6, Page 94, Jefferson Park Annexed Area (1938)

Map Book 6, Page 4, New Deal Acres (1934)

Map Book 4, Page 97, Blenman Addition (1926)

Map Book 4, Page 88, Olsen's Addition Annexed Area (1925)

National Park Service

National Register of Historic Places Continuation Sheet

Section Number 9 Page 97

BLENMAN-ELM HISTORIC DISTRICT Tucson, Pima, AZ

Map Book 4, Page 82, Olsen's Addition Annexed Area (1923)

Map Book 4, Page 72, Biltmore Addition (1925)

Map Book 4, Page 67, Olsen's Addition Re-sub (1924)

Map Book 4, Page 59, Olsen's Addition Re-sub (1924)

Map Book 4, Page 17, Jefferson Park Addition (1922)

Map Book 4, Page 13, Olsen's Addition Annexed Area (1922)

Map Book 2, Page 5, Nob Hill Addition (1904)

Map Book 1, Page 22, Olsen's Addition (1903)

Books, Manuscripts, and Articles:

Ames, David L.

"Context and Guidelines for Evaluating America's Historic Suburbs for the National Register of Historic Places." Draft report. Newark, Delaware: University of Delaware Center for Historic Architecture and Design, 1998.

Bancroft, Hubert Howe

History of Arizona and New Mexico, 1530-1888. Albuquerque: Horn & Wallace, 1962.

Bret Harte, John

Tucson: Portrait of a Desert Pueblo. Woodland Hills, Ca.: Windsor Publications, 1980.

Bufkin, Don

"From Mud Village to Modern Metropolis: The Urbanization of Tucson," <u>Journal of Arizona History</u> 22 (Spring, 1981): 63-98.

City of Tucson

Blenman Vista Neighborhood Plan. Tucson: City Planning Department, 1986.

Blenman Vista Neighborhood Inventory. Tucson: City Planning Department, 1986.

Collins, William S.

The New Deal in Arizona. Phoenix: Arizona State Parks Board, 1999.

National Park Service

National Register of Historic Places Continuation Sheet

Section Number ___9 _ Page 98 BLENMAN-ELM HISTORIC DISTRICT Tucson, Pima, AZ

Comey, Ralph

"Colonia Solana Historic District Amendment National Register of Historic Places Nomination." On file, Arizona State Historic Preservation Office, Phoenix, 2000.

"Colonia Solana Residential Historic District National Register of Historic Places Nomination." On file, Arizona State Historic Preservation Office, Phoenix, 1988.

Cox, Jean H.

"Arizona Inn National Register of Historic Places Nomination." On file, Arizona State Historic Preservation Office, Phoenix, 1988.

Cox, Larry

The Book of Tucson Firsts. Tucson: Javalina Press, 1998.

Drachman, Roy P.

From Cowtown to Desert Metropolis: Ninety Years of Arizona Memories. San Francisco: Whitewing Press, 1999.

Freeman, Merrill Pingree

The City of Tucson: Its Foundation and Origin of its Name. Tucson: Acme Printing Co., 1939.

Glinski, James

Above Tucson Then and Now. Tucson: J. & G. Enterprise, 1995.

Greenberg, Jesse

"It's a Joesler!" Tucson Guide Quarterly (Fail, 2000): 67-70.

Haney, John A. and Cirino G. Scavone

"Cars Stop Here: A Brief History of Street Railways in Tucson, Arizona," The Smoke Signal 23 (Spring 1971).

Husband, Eliza

"Speedway-Drachman Historic District National Register of Historic Places Nomination." On file, Arizona State Historic Preservation Office, Phoenix, 1989.

National Park Service

National Register of Historic Places Continuation Sheet

Section Number 9 Page 99

BLENMAN-ELM HISTORIC DISTRICT Tucson, Pima, AZ

Laird, Wendy

"El Encanto Estates Residential Historic District National Register of Historic Places Nomination." On file, Arizona State Historic Preservation Office, Phoenix, 1987.

Lockwood, Frank C.

Tucson: The Old Pueblo. Phoenix: Manufacturing Stationers, 1930.

Luckingham, Bradford

The Urban Southwest: A Profile History of Albuquerque, El Paso, Phoenix, Tucson. El Paso: Texas Western Press, 1982.

McCleneghan, Thomas J. and Don Bufkin

<u>Subdivision Platting Statistics, 1896-1954, Pima County, Arizona</u>. Tucson: City-County Planning Department, 1955.

Myrick, David F.

Railroads of Arizona, Volume One: The Southern Roads. Berkeley: Howell-North, 1975.

Sheaffer, Jack

Jack Sheaffer's Tucson, 1945-1965. Tucson: Arizona Daily Star, 1985.

Sheridan, Thomas E.

Arizona: A History. Tucson: University of Arizona Press, 1995.

Sonnichsen, C.L.

Tucson: The Life and Times of An American City. Norman: University of Oklahoma Press, 1982.

Strittmatter, Janet H.

"El Montevideo Historic District National Register of Historic Places Nomination." On file, Arizona State Historic Preservation Office, Phoenix, 1994.

Wagoner, Jay J.

Arizona Territory, 1863-1912: A Political History. Tucson: University of Arizona Press, 1970.

[&]quot;Historic and Architectural Properties in the Menlo Park Neighborhood Survey Area, Tucson, Arizona, National Register of Historic Places Multiple Property Nomination Form." On file, Arizona State Historic Preservation Office, Phoenix, 1992.

National Park Service

National Register of Historic Places Continuation Sheet

Section Number ____10__ Page 100

BLENMAN-ELM HISTORIC DISTRICT Tucson, Pima, AZ

UTM REFERENCES (cont'd.)

E 12 505320E 3567320N E 12 506100 3567320N

VERBAL BOUNDARY DESCRIPTION

See Attached Boundary Map

BOUNDARY JUSTIFICATION

The boundary of the Blenman-Elm Historic District is largely defined by modern development on the north and south sides. The west side is defined by both modern development and the Catalina Vista Historic District.

National Register of Historic Places Continuation Sheet

Section NumberPHOTOS Page 101		BLENMAN-ELM HISTORIC DISTRICT Tucson, Pima, AZ
		,
Photographer:	Don W. Ryden, AIA	
Date:	November 2001	
Location of Original Negatives:	Ryden Architects	•
	902 W. McDowell Rd.	
	Phoenix, Arizona 85007	

Photo No.	Direction
1	SW
2	NE
3	NW
4	NE
5	NW
6	N

National Register of Historic Places Continuation Sheet

Section Number ___PHOTOS__ Page 102

BLENMAN-ELM HISTORIC DISTRICT Tucson, Pima, AZ

Photo 1

Photo 2

Photo 1

United States Department of the Interior National Park Service

National Register of Historic Places Continuation Sheet

Section Number ___PHOTOS__ Page 103

BLENMAN-ELM HISTORIC DISTRICT Tucson, Pima, AZ




Photo 2



National Register of Historic Places Continuation Sheet

Section Number ___PHOTOS__ Page 104

BLENMAN-ELM HISTORIC DISTRICT Tucson, Pima, AZ






Photo 4



National Register of Historic Places Continuation Sheet

Section Number ___PHOTOS__ Page 105

BLENMAN-ELM HISTORIC DISTRICT Tucson, Pima, AZ






Photo 6



TUCSON QUADRANGLE 7.5-MINUTE SERIES (TOPOGRAPI ARIZONA-PIMA CO. SPEEDWAY ωL } STAFET (S()c El Parque THE PERSON OF TH The second secon ·:-436 W æ Ė,

3548160N"."35469N B-12 506700E D-12 505320E F-12 506100 E 206/00 3560510N 506/00 3560510N 505320 367320N