AMH Approval No. 1024 (8010

United States Department of the Interior National Park Service

National Register of Historic Places Continuation Sheet

Section 10 Page 70

Feldman's Historic District Pima County, Arizona

VERBAL BOUNDARY DESCRIPTION

Attached site map [Map 2.] shows exact boundaries of the district.

BOUNDARY JUSTIFICATION

The 1989 Feldman's neighborhood survey and nomination boundary determination suffered from a number of arbitrary limitations. First, the original Feldman's Addition subdivision dominated this cohesive early to mid 20th century neighborhood, yet its historic growth extended into at least five additional early 20th century subdivisions: Schumacher, Tucson Heights, and University Home to the north, Highland Park and Bronx Park to the west. Those subdivision plats, in turn, extended through development in space and time far beyond their edge connections to Feldman's, but today appear very irregular in building styles, functions, dates, and assaulted edges. So the 1989 nomination authors drew boundary lines to include gerrymandering "reaches" from Feldman's into those adjacent subdivisions, to incorporate small contiguous groups of pre-1939 residences.

Second, the selection of '1939' as the cutoff for survey and nomination emerged from a flawed evaluation of historic patterns in Feldman's and neighboring subdivisions. While the authors in 1989 perceived the introduction in 1941 of the Ranch Style house to Feldman's as a dramatic change for this neighborhood, in fact the transition from earlier architectural styles in and around Feldman's spanned many years from before to after World War II. Additionally, most houses built between 1940 and 1960 in the neighborhood followed the same relationship with longtime-platted lots, offered the same general square footage, utilized the same building materials, and responded to the same automobile and pedestrian orientation. Other limitations included the northwesterly advance of University of Arizona facilities, and related perimeter apartment and commercial intrusions, particularly into the southeastern edge of Feldman's Addition and along Speedway.

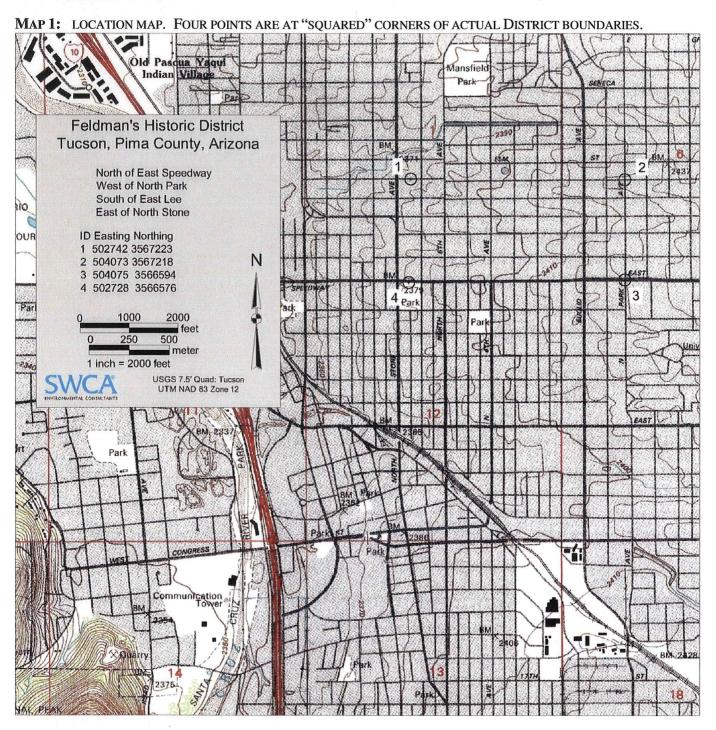
The physical limitations—University growth on the east and southeast, commercial disorder along the Stone Avenue corridor to the west and Speedway to the south, lack of clear historic lines of pre-1939 development on the northwest and north edges of Feldman's Addition—partly justified the 1989 historic district boundary. But a strict interpretation of 50-year-old eligibility guidelines also produced odd boundary gerrymanders that intentionally missed groups of 1940s Ranch Style houses and a significant commercial strip along N. 1st St., and likewise missed groups of Feldman's-pattern *pre-1939* houses only short distances from the district boundary's west, north, and northeast edges.

The amended Registration Form "Feldman's Historic District" addresses the 1989 shortcomings, extends the district to include the surviving cohesive neighborhood, and updates the status of properties within the existing "Speedway-Drachman" Historic District boundaries. This form also provides adjustments to the old district's south boundary, following several demolitions after 1989. The amendment extends northeast, north, and west of the original district to define a Feldman's Historic District that more closely represents a historic continuum of housing stock and development trends, and creates a more logical management and preservation area for the neighborhood association.

National Register of Historic Places Continuation Sheet

Section <u>MAPS</u> Page <u>69</u>

Feldman's Historic District Pima County, Arizona

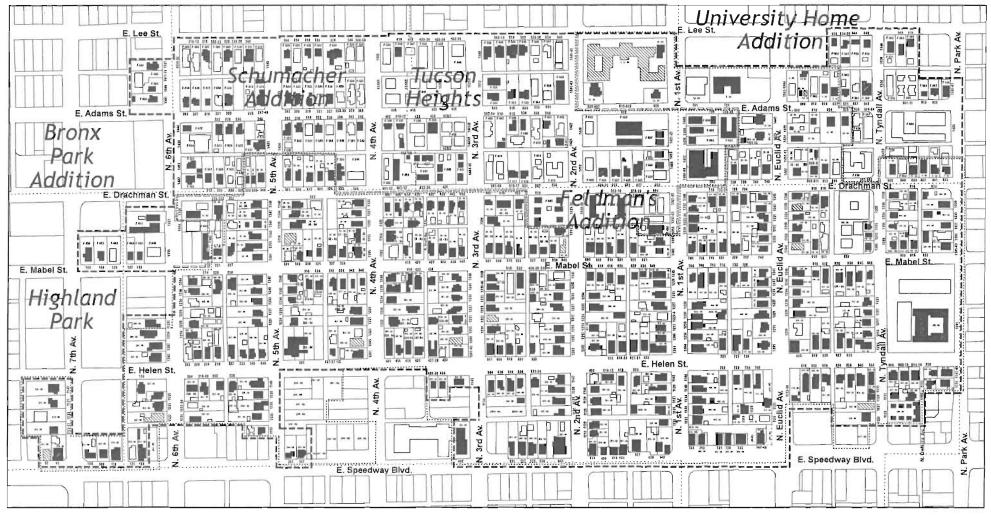


National Register of Historic Places Continuation Sheet

Section <u>MAPS</u> Page <u>72</u>


Feldman's Historic District Pima County, Arizona

MAP 2: HISTORIC DISTRICT INDICATING BOUNDARIES, AND CONTRIBUTING AND NONCONTRIBUTING PROPERTIES (ATTACHED, PRODUCED BY MDG)



Feldman's Addition (Speedway-Drachman)

2005 Historic District Survey Update January 13, 2006 Draft Map

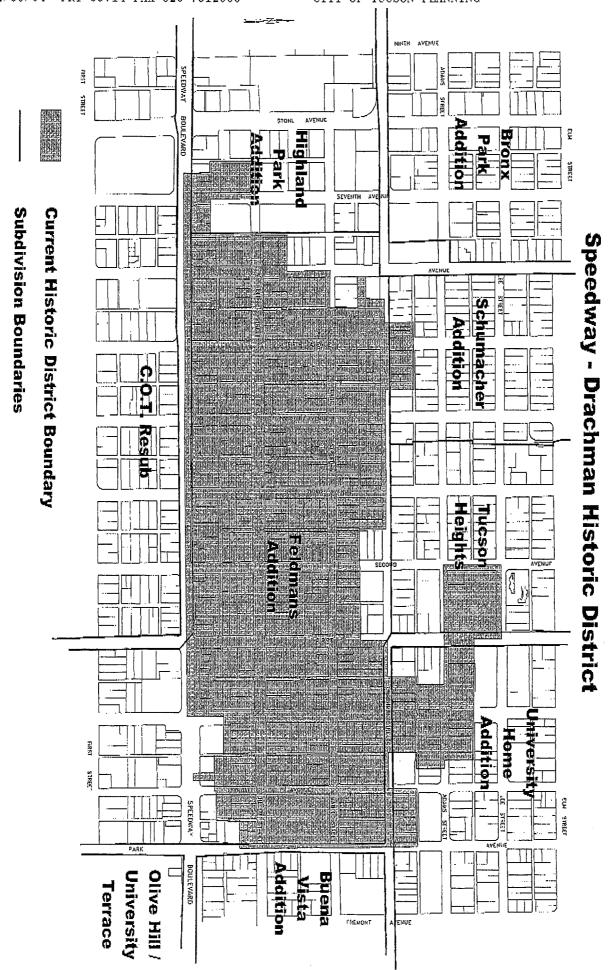


National Register of Historic Places Continuation Sheet

Section MAPS Page 73

Feldman's Historic District Pima County, Arizona

"Speedway – Drachman Historic District, Current Historic District Boundary, Subdivision Boundaries" (City of Tucson, 2004)



CITY OF TUCSON PLANNING

.

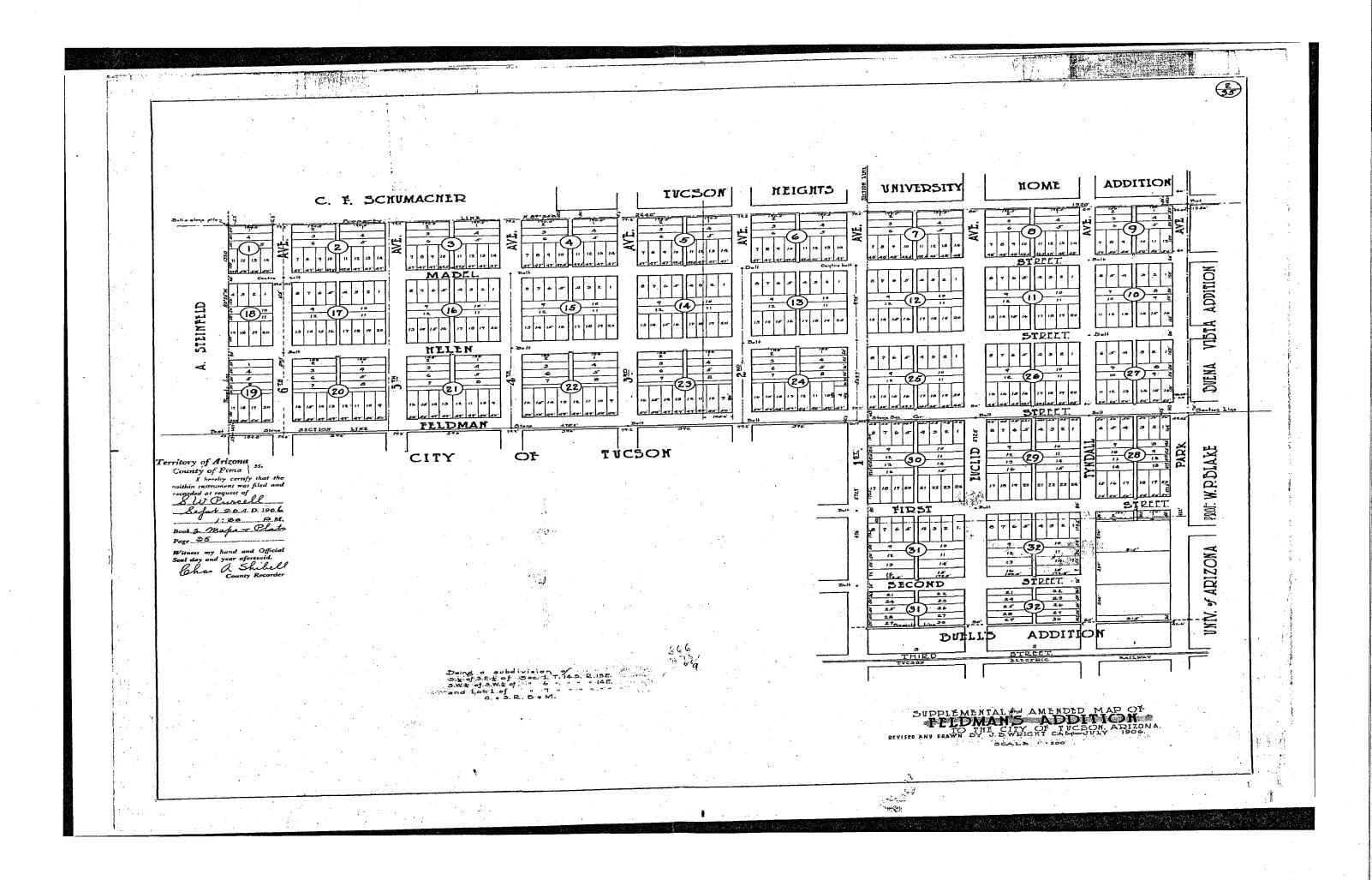
United States Department of the Interior National Park Service

National Register of Historic Places Continuation Sheet

Section <u>MAPS</u> Page <u>74</u>

Feldman's Historic District Pima County, Arizona

"SUPPLEMENTAL AND AMENDED MAP OF FELDMAN'S ADDITION" (PIMA COUNTY 1906)

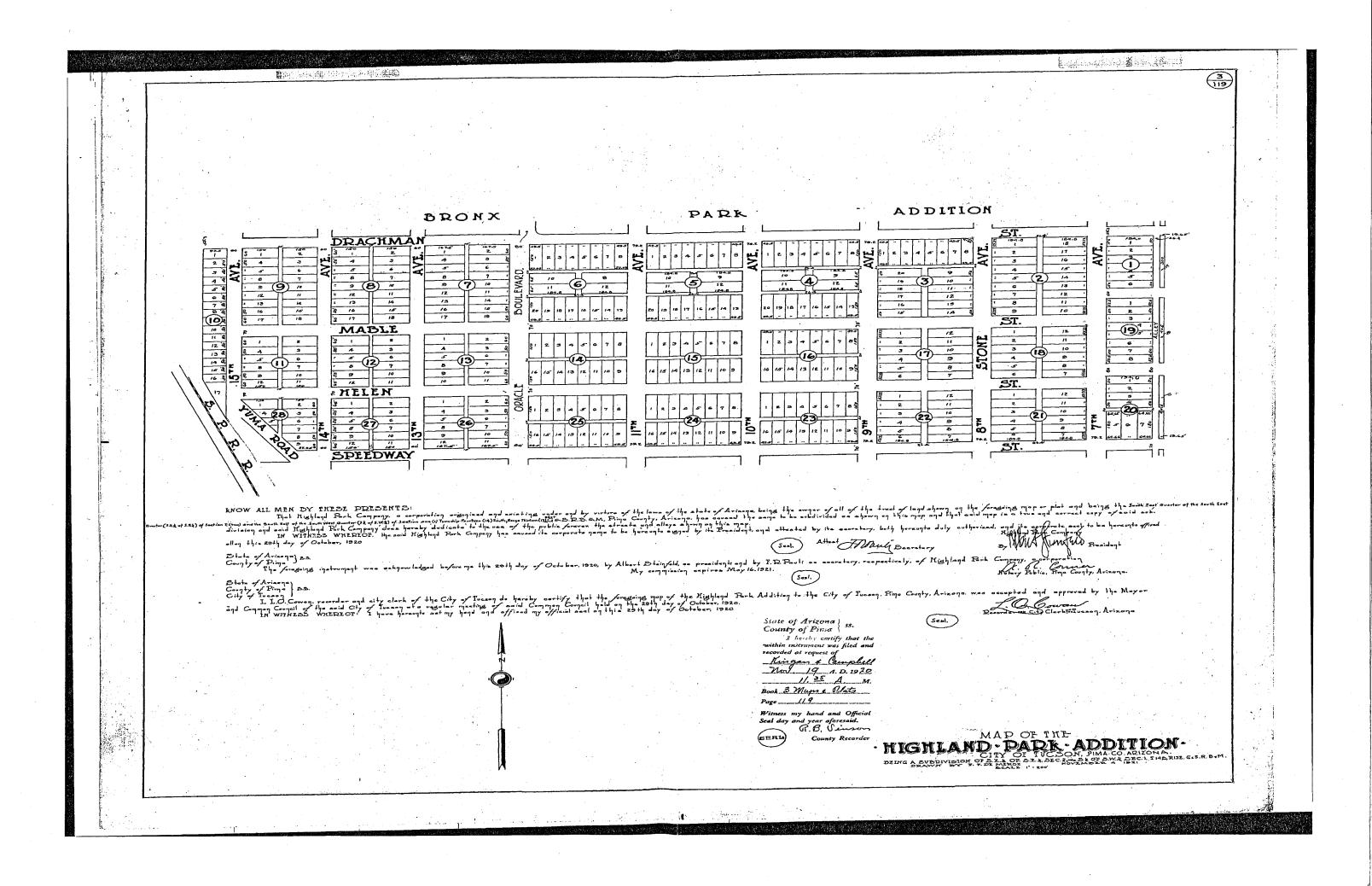


National Register of Historic Places Continuation Sheet

Section MAPS Page 75

Feldman's Historic District Pima County, Arizona

"MAP OF THE HIGHLAND PARK ADDITION" (PIMA COUNTY 1921)

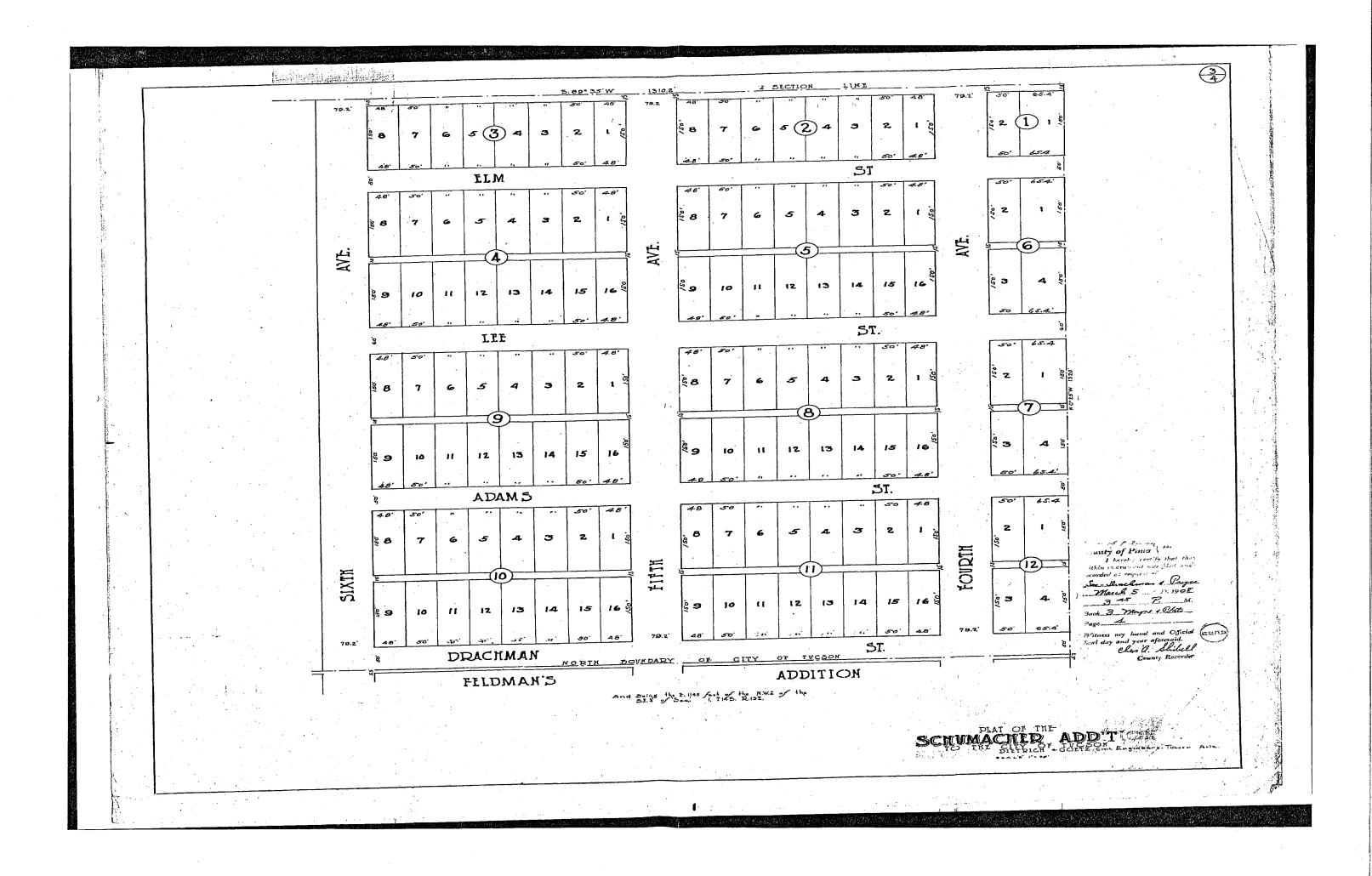


National Register of Historic Places Continuation Sheet

Section MAPS Page 76

"PLAT OF THE SCHUMACHER ADD'TION" (PIMA COUNTY 1908)

Feldman's Historic District Pima County, Arizona



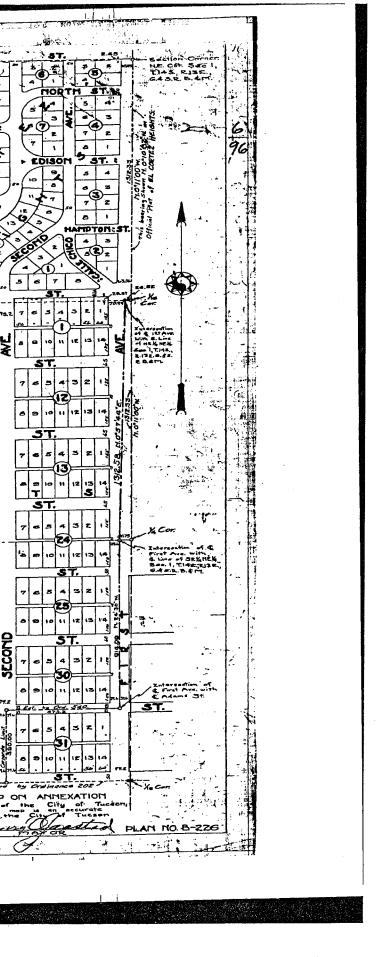
National Register of Historic Places Continuation Sheet

Section MAPS Page 77

Feldman's Historic District Pima County, Arizona

"CITY OF TUCSON, ARIZONA...TERRITORY ANNEXED TO THE CITY OF TUCSON...KNOWN AS TUCSON HEIGHTS...." (PIMA COUNTY 1938)

			1 · · · · · · · · · · · · · · · · · · ·			11114A Shewn /1.68*30'38
I				and the same from		LUNA /3/6.30 / 48 200
	5	AN' ORDINANCE OF THE MAYOR THE CORPORATE LIMITS OF THE GUARTER OF THE HORTHEAST OF THE CORPORATER OF SOUTH HALF OF THE HORTHEAST OF THE SOUTHEAST QUARTER (N UMITS OF THE CITY OF TUCSON IN SECTION ONE OF TOWNSHIP	AND COUNCIL OF THE	CITY OF TUCSON EXTER	IDING	
R	- H	THE CORPORATE LIMITS OF THE QUARTER OF THE HORTHEAST	CITY OF TUCSON BY AN QUARTER (NEW NEW) AND	THOSE PORTIONS OF	ARTER	
		SOUTH HALF OF THE TORTER (N	AND WEST OF THE CE	NTER LINE OF FIRST A	VENUE, I J	
l.		OF THE SOUTHEAST GOATTESON LIMITS OF THE CITY OF TUCSON IN SECTION ONE (1), TOWNSHIP G. 4 S.R. B. 4M., PIMA COUNTY,	FOURTEEN SOUTH (143), ARIZONA, AND DECLARI	IG AN EMERGENCY.	<u>ا م الج</u>	5 4 5 4 5
	· · · ·	where as under the provisions	of Section 418, Chapter 12,	Revised Code of Arizonia, 19	the the	6 3 6 3 6
		the city of a petition in writing signe	ed by the owners of not les	s man one-nan in und.	· <u>fi</u> Z '	
		WHEREAS, a petition in writing	9, signed by the regulate his	lity Clerk on the 31st day of	August, H	
		contiguous to the City of Tucson, was 1938, and was duly presented to the said City be extended, enlarged and the NOW, THEREFORE, BE IT OR	Mayor and Council, requesting increased so as to include Dainer by the Mayor A	therein the property hereinafter ND COUNCIL OF THE CITY	OF CA	5 4 0 4 3 8 9
		and increased so us to me a part of	the City of Tucson, to-wit:	and First Avenue, running	thence	
		Beginning at the intersection of the	We cerner intes of Financia	state of world line with the	e (1), [1]	FLORES
	Harris and Annual An Harris an Annual Annu	F F 3 (13) F ant Gila and Salt River Ba			he cor E	1 10 20 21 22
		E O to and Meridian, running mence easter	1 2 3 4 3 30.82	12342 A2 A2 428-13	30.21 (\2 31 	
1		and the southeast, corner of sold	78.2 7	5 4 5 Z 1 ^{79.Z} 7 5 5 4 3	E 707 7 C 5 A 3 <u>54 40</u> <u>54</u>	
		Quarter (NEX NEX), running thence	theosy is a set of the		13 14 0 9 10 11 12	3 14 3 10 11 12 13
	Salay Barang and Salay S	J 3 3 10 the northeast corner of said Northeast (J 3 3 10 the northeast corner of said Northeast (Oluster VENTURA ST. 2 4 5 5		▁▁▎▀└▁┊┼┴┴┴	
	THA C	westerly to the northwest corner of a				5 7 6 5 4 3 5
در <u>د</u>		a X N D west line of said Northeast Quarter of th		8 5 4 3 Z 1 7 0 5 4 3		
		D Z Z Northeast Guarter (NEX) to the south corner of said Northeast Quarter of the corner of said Northeast Quarter of the		B 10 11 12 13 14 6 9 10 11 12	13 14 8 9 10 11 12 1	3 14 8 9 10 11 12 13
		along the north line of the Southwest Uld			╶╴┨╴╺┖╴╏╶╌┟╴┟╴┟╸┢	
	and the second sec	by the section one (1) to the northwest corner of the Southwest Quarter of the Northeast Sold Southwest Quarter (SWZ/RCZA), running thence south				21 765432
ž	A	to 3 St along the west the of said Southwest		s 5 4 3 Z 1 7 5 3 4 5		
		of the existing corporate limits of the case of the contract of the case of the contract of the case o		9 10 11 12 13 14 8 9 10 11 12		13 14 6 9 10 11 12 15 H
		f said City of Jucson to the point	Carrow Line Frid and Brid Street Contraction The Contraction of			
		SECTION 2. That a copy of this	the 1 Z 3 4 5		0	765432
		City of Tucson, duly certified by the May		6 5 A 3 2 1 702 7 6 5 A 3	2 1 79.2 183.17 4 18.61	
		the office of the County Recorder of Fina	-	NOTÉ:- Bearings based o		B B 10 11 12 13
		section 3. All praintiness and	KeCor BBB	Line of Section 1, RIJE., G.C.S.R. B.417.		
		ordinance are hereby repealed. SECTION 4. Wheneas, it is nece for the preservation of the peace, health and		Bearing being M.85	3430E. 6	765432
		of the City of Tucson mat this orbinance of	rebu	TE OF CLERK	lished	
		declared to exist and this ordinance shall be operative immediately upon its passage and approval by the Mayor and Council of th	d	a she the stacked Ordizand	1000	
. *		City of Tucson.	No. 822 was duly F	no the City of Tucson Arizo	na. <u>E</u> g	
	E	Mayor and Council of the City of Tucsor Arizona, this Z4 th day of September, 193 Approved this Z4 th day of September	n, at a meeting held of 38. 1938, and that a qual	rum was present thereat.	120	0765432
			WITHESS my t	nand and the seal of the City his 31 ⁴² day of October, 1938.		E 0 0 10 11 12 13
		ATTEST		Gales C. Imi	~ 1	ADAMS
	2	- autorial and framing	STE IS	Charles C. Irvin, City Clerk Cily of Tucson, Arizona.	4	765432
		LEGEND			· •	32
		Corporate Limit		ICSON, ARIZONA	٦	8 9 10 11 12 13
	-	Section Line	ENGINEERI	THEY OF TUCSOT BY ODDINANCE-	2.76.4	
			NO 822 - KNOWN - 55 - 78630	MENERGHARS AND EL COUTEZ HEIGHTS	1600	
·		Property Line	RIB.		Arizono map of	Henry O. Jacated, Mai do hareby certify that the territory ennexed
6	the second and		THE BY R. E.S. M. DEC. CK. BY R.E.S.M. DEC. CK. BY R.E.S.M. DEC.		by Gra	
96			i i i i i i i i i i i i i i i i i i i			· · · · · · · · · · · · · · · · · · ·



National Register of Historic Places Continuation Sheet


*

Section MAPS Page 78

Feldman's Historic District Pima County, Arizona

OMH Approval No. 10,9 0018

"CITY OF TUCSON, ARIZONA...UNIVERSITY HOME ADD'N..." (PIMA COUNTY 1948)



. 1

1

-

•

· . .

• • . هن.

.

-

• •

,

8

EBCTION 3. THAT & CODY OF THIS ORDINANCE, TOGETHER WITH AN ACCURATE MAD OF THE TERRITORY HEREBY ANNEXED TO THE CITY OF TUCSON, CERTIFIED BY THE MAYOR OF SAID CITY, BE PORTWHITH FILED AND RECORDED IN THE OFFICE OF THE COUNTY RECORDER OF PIMA COUNTY, ARIZONA.

SECTION 3. ALL ORDINANCES AND PARTS OF ORDINANCES In Conflict with this ordinance, to the Extent of Such Conflict, are hereby replaced.

PASSED AND ADOPTED BY THE MAYOR AND COUNCIL OF THE CITY OF TURSON THIS IST DAY OF JANUARY, 1948.

CAY/20 ENGINEER

t

APPROVED THIS 19TH DAY OF JANUARY, 1946.

ATTEST

. .

DESCRIPTION APPROVED THIS

191 DAY OF JANUARY, 1948.

\$ LEE ADAMS DRACHMAN Without and the I have been a light & I for the and the first

CERTIFICATE OF MAYOR

I. ET. HOUSTON, MAYOR OF THE CITY OF TUCSON, HEREBY CERTIFY THAT IN SPECIAL SESSION JANUARY 19,1948, THE MAYOR AND COUNCIL OF THE CITY OF TUCSON DULY PASSED AND ADOPTED THE FOREGOING ORDINANCE NO. 1129. I FURTHER CERTIFY THAT A QUORUM WAS PRESENT AT SAID MEETING. MEETING.


- AT ATTEST: ATT M. HA

CERTIFICATE FOR MAP ON ANNEXATION

: -

I. ET. HOUSTON, MAYOR OF THE CITY OF TUCSON, ARIZONA HEREBY CERTIFY THAT THIS IS AN ACCURATE MAP OF TERRITORY ANNEXED TO THE CITY OF TUCSON BY ORDINANCE NO. 1129.

ATTEST:

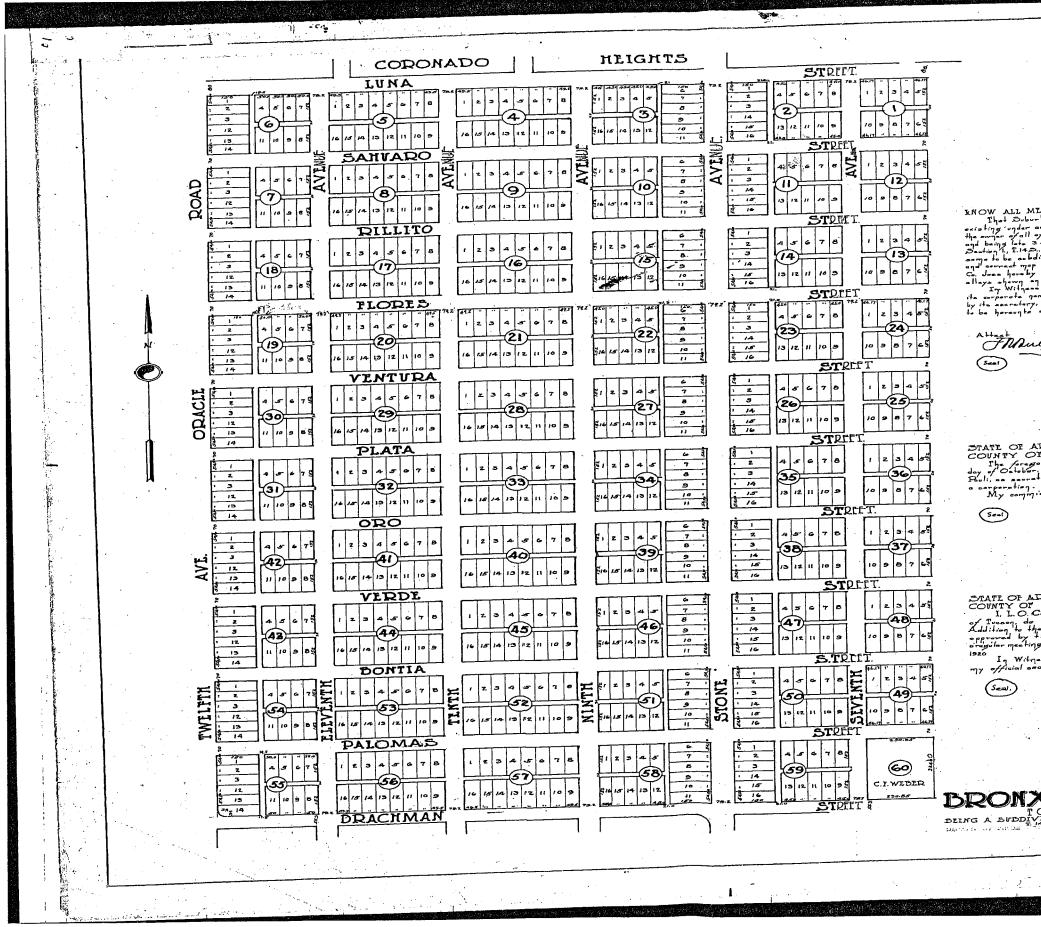


National Register of Historic Places Continuation Sheet

Section MAPS Page 79

Feldman's Historic District Pima County, Arizona

"MAP OF THE BRONX PARK ADDITION TO THE CITY OF TUCSON, PIMA COUNTY, ARIZONA" (PIMA COUNTY 1923)



3 (Sec) Stare of Arizonia (ss. County of Pima Lostrety of Fime 1 I he the wrift that the monthly most investigation and "precorded as request of Xingan Campbell t. Con Oct 32. 1. D. 19.23 A. Book 3 Maps Plate Page 117 Witness my hand and Official Seal day and year aforesaid. R. Mineon ; County Recorder by & M. Shitell BEAL KNOW ALL MIN DY THESE DDESENTS: That Doburban Improvement Co. a argumation of Arizona, having arise togs under and by virtue of the laws of the state of Arizona, having the arms of all of the tract of land about on the Krysing map on plat. The arms of all of the tract of land about on the Krysing map on plat. The burge labor sch and the St of the NW and the NY of the DW to a manual with the tract of land a drawn on the Krysing map on plat. The burge labor sch and the St of the NW and the NY of the DW to a arm to be as believed at a Strenge MM. Dime County Reverse the same and arms of the sch of the sch of the public for and The results are haven by dedicate the and for the public for an the second of allows the map of the sch of the sch of the public for a for and attended the association of the sch of the sch of the public for a sch of the the sch of the sch of the sch of the sch of the public for a sch of the the sch of the the sch of the the sch of the sch Altest Sector and this lat day of October, 1920 STATE OF ADIZONA) S.S. COUNTY OF PIMAL The frequency instrument was acknowledged before me this list day of October. 1920 by I. Rosangaberg as piro ident and by T. D. Police a secretary respectively of Suburberg Importement Company a corporation. My comprission expires Dept. 10 1923 Garre Wick Retery Fublic. Pime Contanto. STATE OF ADIZONA D.D. COUNTY OF DIMA D.D. I. L. O. Coword, recorder and of the city clark of the City of Twoon, do have by cartify that the foregoing more of the Dimon Back Addition to the City of Incard, Bing Co. Arizona, was excepted approved by the Mayor and Common Council by the soid City of Tycoon it originar meeting of soid Common Council held on the 11th day of October 1920 In Witness When the Search City Clark, I have harron to set my hand and affixed my official seal this lith day of October, 1920 Search City Clark, I have harron to be the set my hand and affixed Records and this lith day of October, 1920 MAP OF THE BRONX PARK ADDITION TO THE CITY OF INCOON DIMA GO. ARIZONA. DLING A BUDDIVIDION OF LOTS 324, DI OF NWAS NO OF DWA OF DWA DUMA OF DWA OF DWA OF DWA OF DWA

National Register of Historic Places Continuation Sheet

Section PHOTOGRAPHS Page PHOTO

Feldman's Historic District Pima County, Arizona

APPLIES TO ALL PHOTOGRAPHS: Feldman's Historic District Tucson, Pima County, Arizona Metropolis Design Group (Robert Graham, Roberta Graham) 2003, 2004, 2005 Negatives at State Historic Preservation Office, 1300 West Washington, Phoenix, Arizona 85007

Inventory	Address	View	Neg. #	Description	
" Original Boundary		10			
N/A	Tyndall at Drachman	SW	BB-36	Streetscape	
N/A	4 th at Mabel	NE	AA-14	Streetscape	
N/A	3 rd at Mabel	SE	AA-17	Streetscape	
N/A	2 nd at Mabel	NE	AA-19	Streetscape	
SD-88	515 E. Mabel	NE	A-3	Property previously Noncontributing, now considered Contributing because it is easily visible over fence	
SD-251	1222 N. 4 th	SE	C-18	Tudor Style house, 1948, previously Noncontributing. now considered Contributing	
SD-1A	St. Luke's	NW	AA-23	Major modification to formerly Contributing resource	
SD-247	421 E. Helen	NW	AA-9	First Ranch Style home in neighborhood, 1941	
SD-73	1314 N. 4 th	NE	AA-13	Ranch Style house, 1955	
SD-168	828 E. Mabel	SE		Early Ranch style house, 1949	
SD-268	307 E. Helen	NE	BB-24	Church, 1951	
SD-1B	St. Luke's Chapel	NW	AA-29	Contributing building on the same property as altered. Noncontributing building (see photo 7)	
SD-135	1333 Tyndall	NW	BB-35	Major Noncontributing building (apartments)	
SD-352	445 E. Speedway	NW	AA-7	Major additions adjacent to Contributing resource	
SD-83	545 E. Mabel	NW	AA-18	Altered residence, 1928	
Feldman's Update					
the second se	N. Tyndall Ave.	W	D-34	WPA 1938 Curb stamp with street name	
	215 E. Adams St.	NW	D-20	Streetscape	
	225 E. Drachman St.	NW	D-18	Streetscape, Contributing and Noncontributing	
	135 E. Mabel St.	NW		Bungalow Style, circa 1915	
F-634	1430 N. Ist Ave.	E	D-11	Bungalow Style, 1925, some alterations	
and the second se	127 E. Mabel St.	NE	D-17	Spanish Eclectic Style, 1925	
F-594	333 E. Drachman St.	NW	D-25	Ranch Style variant, American International, 1953	
F-515	223 E. Adams St.	NW	D-21	Transitional, or Classic, Ranch Style house, 1955	
	410-412 E. Adams St. 402 E. Adams St.	SW	D-2	Ranch Style variant Sp. Eclectic influence, 1948, 195 Ranch Style variant Sp. Eclectic influence, 1948	
		NW	D-26	Ranch Style variant Sp. Eclectic influence, 1949–1956	
				Modern Romanesque Revival, 1955	
F-632 (r)	1400-06 N. 1 st Ave.	NE	D-13	Modern Commercial, 1960 Modern Commercial, 1948	
	# Original Boundary N/A N/A N/A SD-88 SD-251 SD-1A SD-247 SD-73 SD-168 SD-268 SD-268 SD-268 SD-1B SD-135 SD-352 SD	# Original Boundary N/A Tyndall at Drachman N/A 4 th at Mabel N/A 3 rd at Mabel N/A 2 nd at Mabel N/A 2 nd at Mabel N/A 2 nd at Mabel SD-88 515 E. Mabel SD-251 1222 N. 4 th SD-1A St. Luke's SD-247 421 E. Helen SD-73 1314 N. 4 th SD-168 828 E. Mabel SD-268 307 E. Helen SD-1B St. Luke's Chapel SD-352 445 E. Speedway SD-352 445 E. Speedway SD-83 545 E. Mabel Feldman's Update N/A N. Tyndall Ave. F-517 (r) 215 E. Adams St. F-643 135 E. Mabel St. F-643 135 E. Mabel St. F-643 135 E. Mabel St. F-515 223 E. Adams St. F-594 333 E. Drachman St. F-597 (I) 410-412 E. Adams St. F-596 (r) <td># To Original Boundary To N/A Tyndall at Drachman SW N/A 4th at Mabel NE N/A 2nd at Mabel SE N/A 2nd at Mabel NE SD-88 515 E. Mabel NE SD-251 1222 N. 4th SE SD-1A St. Luke's NW SD-247 421 E. Helen NW SD-73 1314 N. 4th NE SD-168 828 E. Mabel SE SD-18 St. Luke's Chapel NW SD-19 St. Luke's Chapel NW SD-18 St. Luke's Chapel NW SD-352 445 E. Speedway NW SD-83 545 E. Mabel NW Feldman's Update NW N/A N. Tyndall Ave. W F-517 (r) 215 E. Adams St. NW F-643 135 E. Mabel St. NW F-634 1430 N. Ist Ave. E F-594</td> <td># To Original Boundary To N/A Tyndall at Drachman SW N/A 4th at Mabel NE N/A 4th at Mabel SW N/A 4th at Mabel NE N/A 2nd at Mabel SE N/A 2nd at Mabel NE N/A 2nd at Mabel NE N/A 2nd at Mabel NE SD-88 515 E. Mabel NE SD-251 1222 N. 4th SE SD-1A St. Luke's NW SD-73 1314 N. 4th NE SD-73 1314 N. 4th NE SD-168 828 E. Mabel SE SD-173 1314 N. 4th NE SD-18 St. Luke's Chapel NW SD-18 St. Luke's Chapel NW SD-19 St. Luke's Chapel NW SD-19 St. Luke's Chapel NW AA-29 SD-352 445 E. Speedway NW</td>	# To Original Boundary To N/A Tyndall at Drachman SW N/A 4 th at Mabel NE N/A 2 nd at Mabel SE N/A 2 nd at Mabel NE SD-88 515 E. Mabel NE SD-251 1222 N. 4 th SE SD-1A St. Luke's NW SD-247 421 E. Helen NW SD-73 1314 N. 4 th NE SD-168 828 E. Mabel SE SD-18 St. Luke's Chapel NW SD-19 St. Luke's Chapel NW SD-18 St. Luke's Chapel NW SD-352 445 E. Speedway NW SD-83 545 E. Mabel NW Feldman's Update NW N/A N. Tyndall Ave. W F-517 (r) 215 E. Adams St. NW F-643 135 E. Mabel St. NW F-634 1430 N. Ist Ave. E F-594	# To Original Boundary To N/A Tyndall at Drachman SW N/A 4 th at Mabel NE N/A 4 th at Mabel SW N/A 4 th at Mabel NE N/A 2 nd at Mabel SE N/A 2 nd at Mabel NE N/A 2 nd at Mabel NE N/A 2 nd at Mabel NE SD-88 515 E. Mabel NE SD-251 1222 N. 4 th SE SD-1A St. Luke's NW SD-73 1314 N. 4 th NE SD-73 1314 N. 4 th NE SD-168 828 E. Mabel SE SD-173 1314 N. 4 th NE SD-18 St. Luke's Chapel NW SD-18 St. Luke's Chapel NW SD-19 St. Luke's Chapel NW SD-19 St. Luke's Chapel NW AA-29 SD-352 445 E. Speedway NW	

National Register of Historic Places Continuation Sheet

Section <u>PHOTOGRAPHS</u> Page <u>78</u>

Feldman's Historic District Pima County, Arizona

APPLIES TO ALL PHOTOGRAPHS: Feldman's Historic District Tucson, Pima County, Arizona Metropolis Design Group (Robert Graham, Roberta Graham) 2003, 2004, 2005 Negatives at State Historic Preservation Office, 1300 West Washington, Phoenix, Arizona 85007

Photo	Inventory	Address	View	Neg. #	Description
#	#		То		
	Original				
1	Boundary	T	NUL	DD 26	Character and
1	N/A	Tyndall at Drachman	NW	BB-36	Streetscape
2	N/A	4 th at Mabel	NE	AA-14	Streetscape
3	N/A	3 rd at Mabel	SE	AA-17	Streetscape
4	N/A	2 nd at Mabel	NE	AA-19	Streetscape
5	SD-88	515 E. Mabel	NE	A-3	Property previously Noncontributing, now considered Contributing because it is easily visible over fence
6	SD-251	1222 N. 4 th	SE	C-18	Tudor Style house, 1948, previously Noncontributing, now considered Contributing
7	SD-1A	St. Luke's	NW	AA-23	Major modification to formerly Contributing resource
8	SD-247	421 E. Helen	NW	AA-9	First Ranch Style home in neighborhood, 1941
9	SD-73	1314 N. 4 th	NE	AA-13	Ranch Style house, 1955
10	SD-168	828 E. Mabel	SE	AA-4	Early Ranch style house, 1949
11	SD-268	307 E. Helen	NE	BB-24	Church, 1951
12	SD-1B	St. Luke's Chapel	NW	AA-29	Contributing building on the same property as altered, Noncontributing building (see photo 7)
13	SD-135	1333 Tyndall	NW	BB-35	Major Noncontributing building (apartments)
14	SD-352	445 E. Speedway	NW	AA-7	Major additions adjacent to Contributing resource
15	SD-83	545 E. Mabel	NW	AA-18	Altered residence, 1928
	Feldman's				
	Update				
16	N/A	N. Tyndall Ave.	W	D-34	WPA 1938 Curb stamp with street name
17	F-517 (r)	215 E. Adams St.	NW	D-20	Streetscape
18	F-579 (r)	225 E. Drachman St.	NW	D-18	Streetscape, Contributing and Noncontributing
19	F-643	135 E. Mabel St.	NW	D-16	Bungalow Style, circa 1915
20	F-634	1430 N. 1st Ave.	Е	D-11	Bungalow Style, 1925, some alterations
21	F-644	127 E. Mabel St.	NE	D-17	Spanish Eclectic Style, 1925
22	F-594	333 E. Drachman St.	NW	D-25	Ranch Style variant, American International, 1953
23	F-515	223 E. Adams St.	NW	D-21	Transitional, or Classic, Ranch Style house, 1955
24	F-597 (l)	410-412 E. Adams St.	SW	D-2	Ranch Style variant Sp. Eclectic influence, 1948, 1951
	F-596 (r)	402 E. Adams St.			Ranch Style variant Sp. Eclectic influence, 1948
25	F-647	1325-33 N. 2 nd Ave.	NW	D-26	Ranch Style variant Sp. Eclectic influence, 1949–1956
26	F-620	628 E. Adams St.	SSW	D-30	Modern Romanesque Revival, 1955
27	F-632 (r)	1400-06 N. 1 st Ave.	NE	D-13	Modern Commercial, 1960
	F-633 (l)	1412 N/ 1 st Ave.			Modern Commercial, 1948

