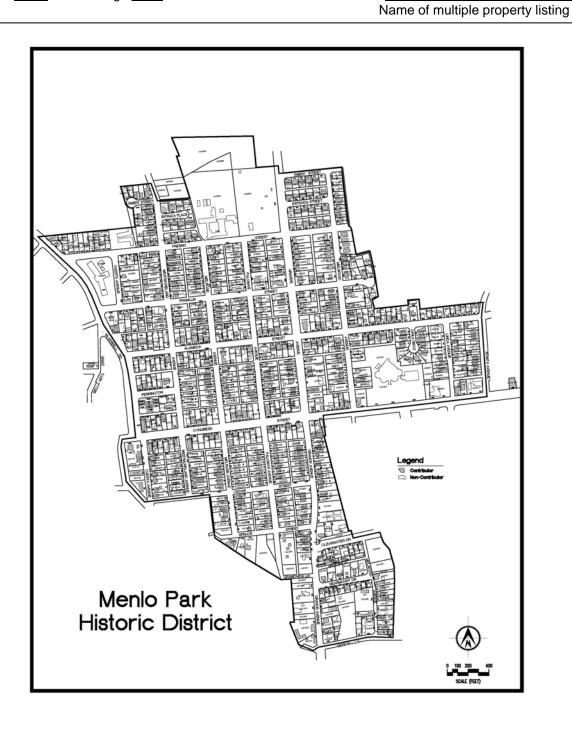
National Register of Historic Places Continuation Sheet

Menlo Park Historic District
Name of Property

Pima, Arizona
County and State

N/A

Section number 7 Page 25



National Register of Historic Places Continuation Sheet

Menlo Park Historic District Name of Property Pima, Arizona County and State Name of multiple property listing

Section number 10

Page <u>46</u>


SENTINEL PEAK 12'30

DISTRICT UTM'S

- 500308E / 3565379N 501196E / 3566559N
- 501537E / 3565117N 501390E / 3564883N
- 501390E / 3564179N 501079E / 3564162N

TUCSON, ARIZONA 7.5 MAP

MENLO PARK NEIGHBORHOOD HISTORIC DISTRICT TUCSON, PIMA COUNTY, ARIZONA



CONTOUR INTERVAL 10 FEET NATIONAL GEODETIC VERTICAL DATUM OF 1929 TO CONVERT FROM FEET TO METERS, MULTIPLY BY 0.3048

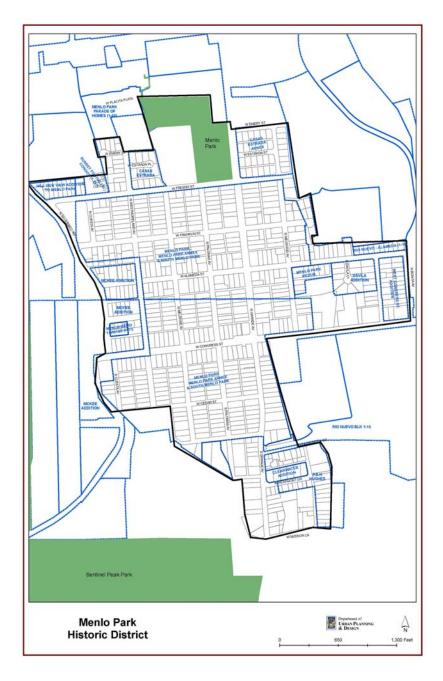
National Register of Historic Places Continuation Sheet

Menlo Park Historic District
Name of Property

Pima, Arizona
County and State

N/A
Name of multiple property listing

Section number Maps Page 47



Map 1. Menlo Park Subdivisions (by Ana Sánchez, courtesy COT Planning Dept.)

United States Department of the Interior National Park Service

National Register of Historic Places Continuation Sheet

Menlo Park Historic District

Name of Property

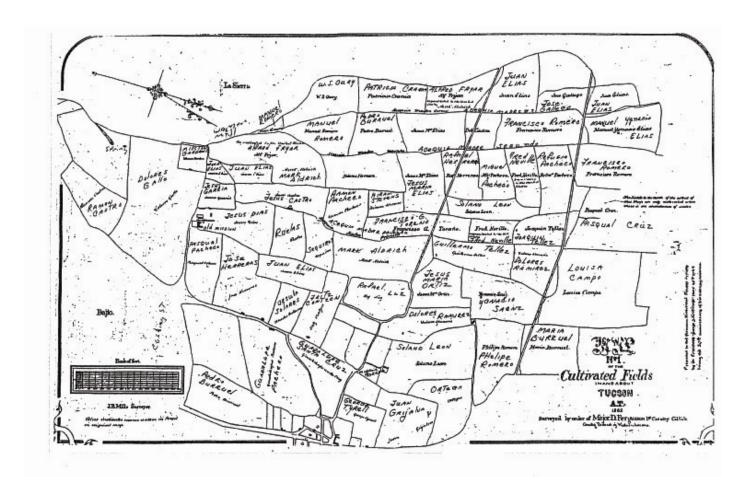
Pima, Arizona

County and State

N/A

Name of multiple property listing

Section number <u>Maps</u> Page <u>48</u>



Map 2. Map No. 1 of the Cultivated Fields in and about Tucson A.T. 1862. Surveyed by Major D. Fergusson ("Historic Menlo..." n.d. from AHS)

United States Department of the Interior National Park Service

National Register of Historic Places Continuation Sheet

Menlo Park Historic District

Name of Property

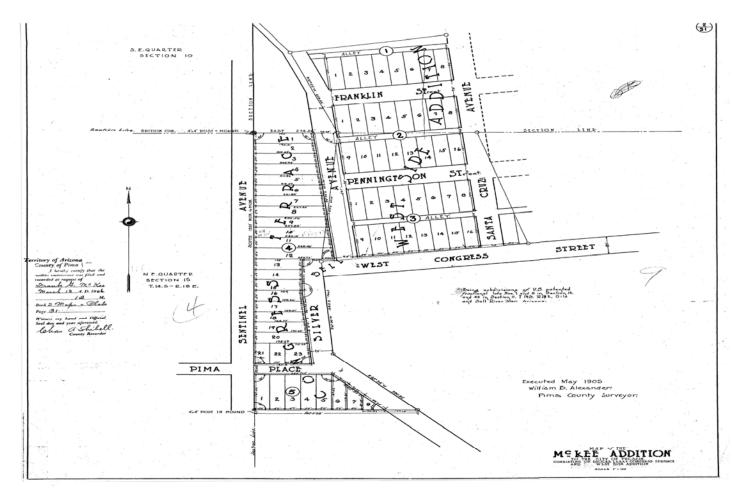
Pima, Arizona

County and State

N/A

Name of multiple property listing

Section number Maps Page 49



Map 3. Map of the McKee Addition to the City of Tucson (PCR 1906)

United States Department of the Interior National Park Service

National Register of Historic Places Continuation Sheet

Menlo Park Historic District

Name of Property

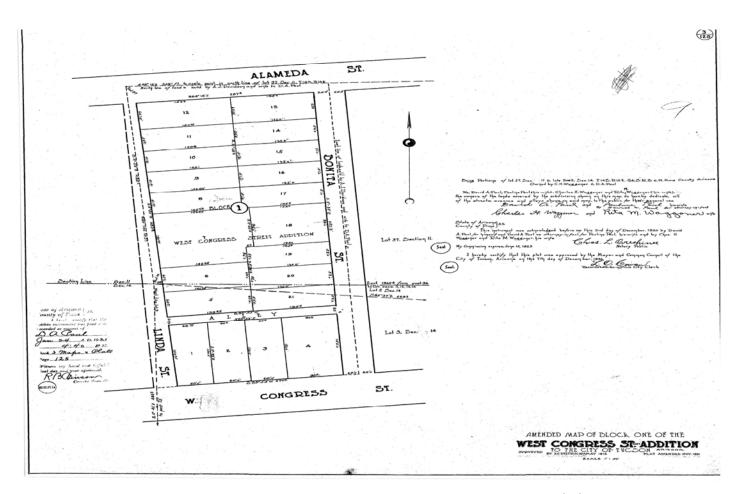
Pima, Arizona

County and State

N/A

Name of multiple property listing

Section number <u>Maps</u> Page <u>50</u>



Map 4. Amended Map of Block One of the West Congress Street Addition to the City of Tucson, 1920 (PCR 1920)

United States Department of the Interior National Park Service

National Register of Historic Places Continuation Sheet

Menlo Park Historic District

Name of Property



CANCELL VERSOOO)

AND THE STATE OF THE STATE

Map 5. P.S. Hughes Subdivision (PCR 1914)

United States Department of the Interior National Park Service

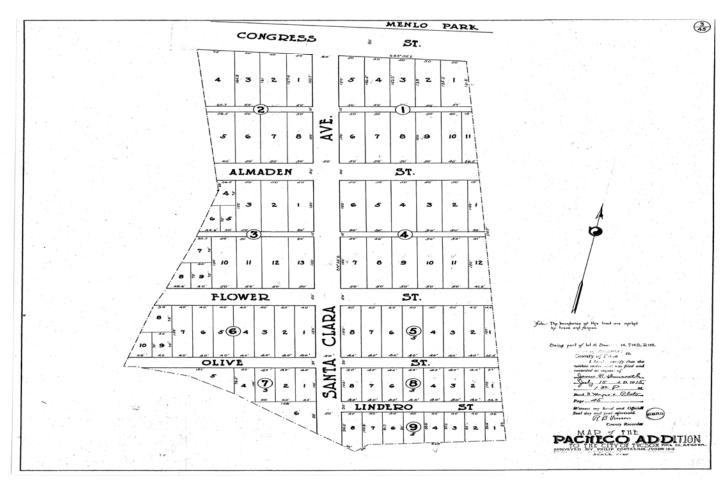
National Register of Historic Places Continuation Sheet

Menlo Park Historic District
Name of Property

Pima, Arizona
County and State

Section number Maps

Page <u>52</u>



Map 6. Map of the Pacheco Addition to the City of Tucson (PCR 1915)

National Register of Historic Places Continuation Sheet

Menlo Park Historic District

Name of Property

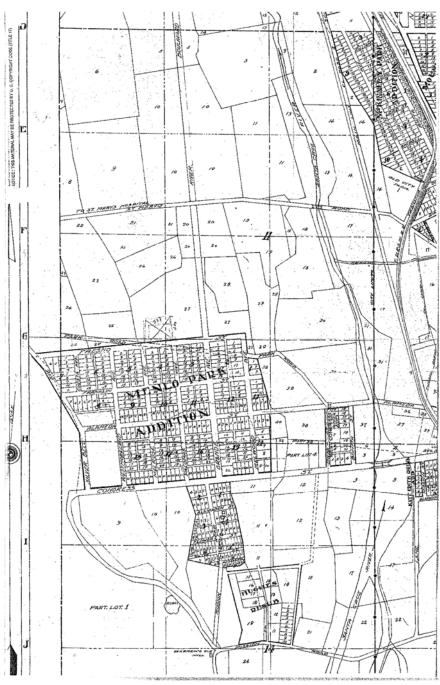
Pima, Arizona
County and State

N/A

Name of multiple property listing

Section number Maps

Page <u>53</u>



Map. 7. City of Tucson 1917 (excerpt) showing Menlo Park, West Congress Street Addition, Pacheco Addition and Hughes Subdivision (AHS 1917)

United States Department of the Interior National Park Service

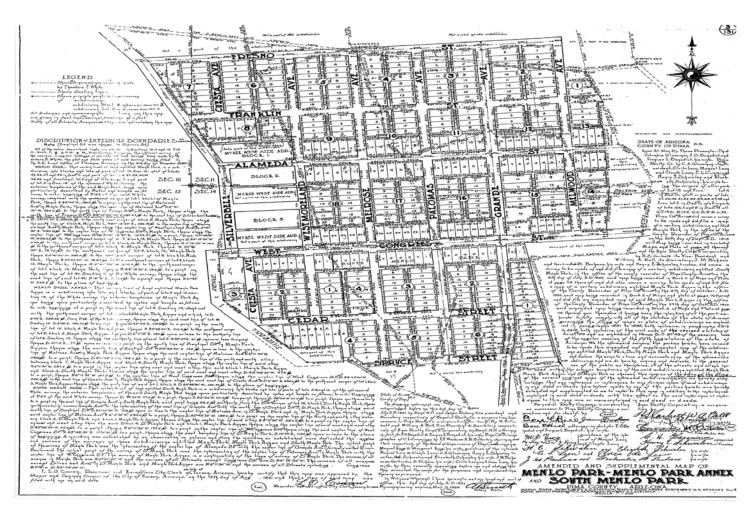
National Register of Historic Places Continuation Sheet

Menlo Park Historic District
Name of Property

Pima, Arizona
County and State

N/A
Name of multiple property listing

Section number <u>Maps</u> Page <u>54</u>



Map 8. Amended and Supplemental Map of Menlo Park-Menlo Park Annex and South Menlo Park, August 13, 1921 (PCR 1921)

United States Department of the Interior National Park Service

Section number <u>Maps</u>

National Register of Historic Places Continuation Sheet

Page <u>55</u>

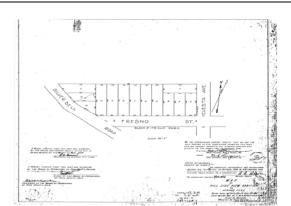
Menlo Park Historic District

Name of Property

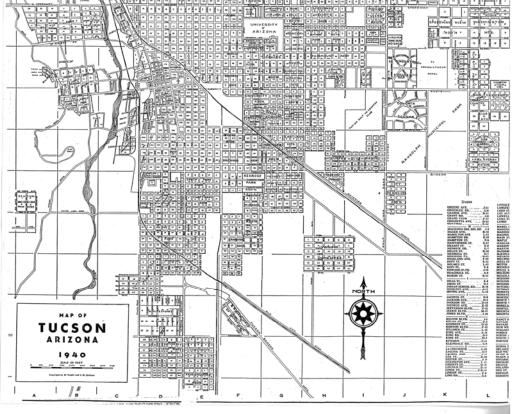
Pima, Arizona

County and State

N/A



Map 9. Hill Side View Addition to Menlo Park (PCR 1925)



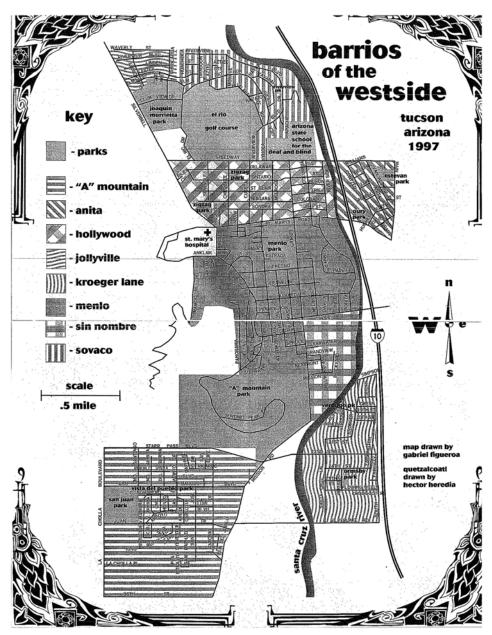
Map 10. City of Tucson 1940 (excerpt) showing westside growth compared to growth east of the Santa Cruz River (AHS 1940).

National Register of Historic Places Continuation Sheet

Menlo Park Historic District

Name of Property

Pima, Arizona County and State Section number Maps Page <u>56</u> Name of multiple property listing



Major Westside Barrios including Menlo Park and Barrio Sin Nombre ("Looking into..."1997)

United States Department of the Interior National Park Service

National Register of Historic Places Continuation Sheet

Menlo Park Historic District
Name of Property

Pima, Arizona
County and State

N/A
Name of multiple property listing

Section number <u>Maps</u>

Page <u>57</u>

Map 12. City of Tucson 1952 (excerpt) showing westside and eastside post-War expansion. (AHS 1952)

Section number Maps

National Register of Historic Places Continuation Sheet

Page <u>58</u>

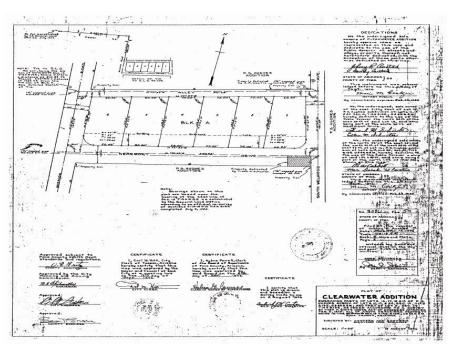
Menlo Park Historic District

Name of Property

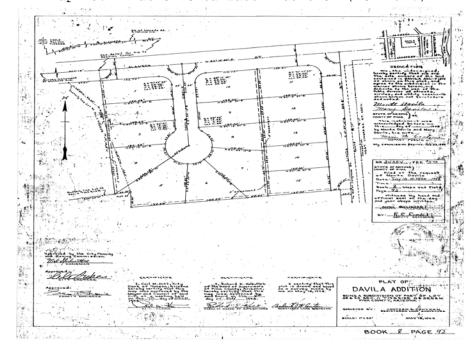
Pima, Arizona

County and State

N/A



Map 13. Plat of Clearwater Addition (PCR 1946)



Map 14. Plat of Davila Addition (PCR 1948)

Section number Maps

National Register of Historic Places Continuation Sheet

Page <u>59</u>

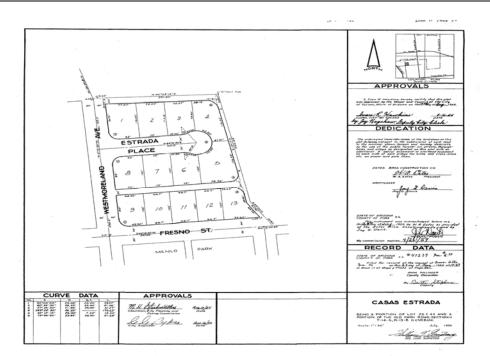
Menlo Park Historic District

Name of Property

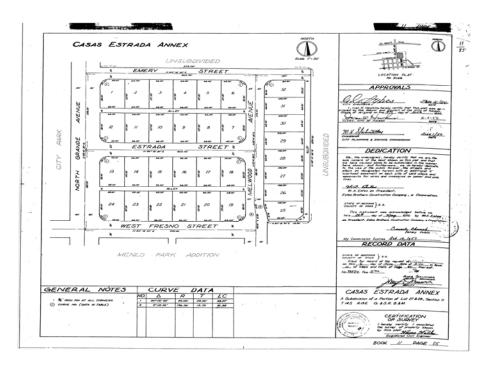
Pima, Arizona

County and State

N/A



Map 15. Casas Estrada (PCR 1955)



Map 16. Casas Estrada Annex (PCR 1956)