

Location: the south side of E 5th Street, west of N 4th

Avenue

Coordinates: 32.228979, -110.965808

Type: on-street

Size: 15 docks, 1 kiosk

Station: standard station with 90-degree docks

Owner: City of Tucson

Power: solar

Orientation: bikes pull towards street, kiosk faces street

Parking: 1 handicapped metered 2-hour parking, 8 AM to

5PM


Notes:







Date: 10/05/17 Version: 001 20D 4th Avenue and 5th Street



Location : west side of N 5^{th} Ave, south of E Toole Ave

Coordinates: 32.222541, -110.967233

Type: off-street

Size: 15 docks, 1 kiosk

Station: standard station with 90-degree docks

Owner: City of Tucson

Power: solar

Orientation: bikes pull towards sidewalk, kiosk faces

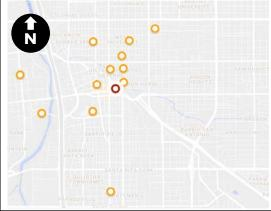
sidewalk

Parking:

Notes: Temporary location until construction begins on the new hotel. Looking for a permanent site location for


this area of downtown.







Date: 10/2/17 Version: 001 16 B 5th Ave and Toole



Location: south side of E 7th Street, east of N 6th Avenue

Coordinates: 32.226340, -110.968317

Type: on-street

Size: 15 docks, 1 kiosk

Station: standard station with 90-degree docks

Owner: City of Tucson

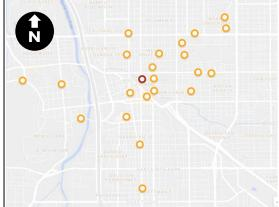
Power: solar

Orientation: bikes pull towards street, kiosk faces street

Parking: 2-hour parking, 8 AM to 5PM (1-2 spots)


Notes:







Date: 10/02/17 Version: 001



Location: south side of E 12th Street, east of S 6th Avenue

Coordinates: -110.9674, 32.2194

Type: off-street

Size: 11 docks, 1 kiosk

Station: standard station with 90-degree docks

Owner: City of Tucson

Power: solar

Orientation: bikes pull towards left of photo, kiosk faces

left of photo


Notes:







Date: 10/05/17 Version: 001



Location : south side of University Blvd, east of N Tyndall

Ave

Coordinates: 32.231637, -110.957480

Type: on-street

Size: 15 docks, 1 kiosk

Station: standard station with 90-degree docks

Owner: City of Tucson

Power: solar

Orientation: bikes pull towards street, kiosk faces street

Parking: Bike corral and one 2-hour parking, 8 AM to 5PM

Notes:







Date: 10/05/17 Version: 001





Location: East side of N Treat Avenue, south of E 1st Avenue

Coordinates: -110.931222 °, 32.234345 °

Type: Off-street

Size: 19 docks, 1 kiosk

Station: Standard station with 90 degree docks

Owner: City of Tucson

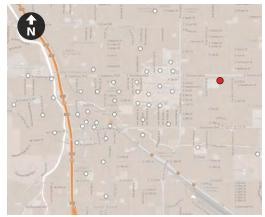
Power: Solar

Orientation: Bikes pull towards sidewalk, kiosk faces sidewalk

Notes: Concrete pad required prior to installation;

remove or relocate park sign





Page 1 of 1



Tucson **Bike Share** Date: 02/15/2016 Version: 001

Designed: AW Drawn: EM Reviewed: AW

110 B **Himmel Park Library**