

**Location:** North side of W Alklam Road, west of N Silverbell Road

**Coordinates:** -110.998776°, 32.226121°

**Type:** Sidewalk

Size: 17 docks, 1 kiosk

**Station:** Standard station with 90 degree docks

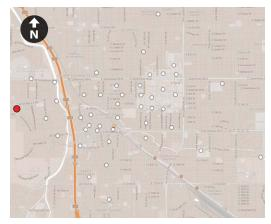
Owner: City of Tucson

**Power:** Solar

**Orientation:** Bikes pull towards sidewalk, kiosk faces sidewalk

**Notes:** Concrete pad required prior to installation

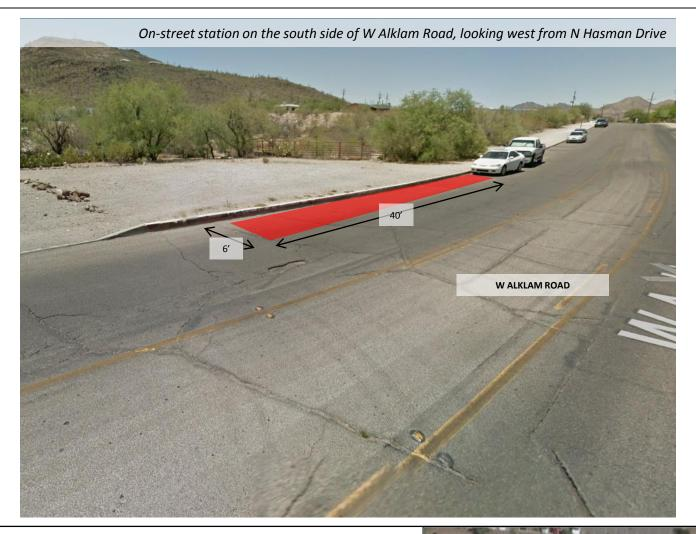




Page 1 of 1



Tucson Bike Share Date: 06/16/2016 Version: 002 Designed: AW Drawn: EM Reviewed: AW 1 A St. Mary's Hospital



Location: south side of W Alklam Road, west of N Hasman

Drive

Coordinates: -110.0004, 32.2269

Type: on-street

Size: 15 docks, 1 kiosk

Station: standard station with 90-degree docks

Owner: City of Tucson

Power: solar

Orientation: bikes pull towards street, kiosk faces

sidewalk

**Parking**: no restrictions

Notes:





Date 06/16/2016 Version: 002

Designed: AW Drawn: AW Reviewed: AW 1 B St. Mary's Hospital



**Location:** West side of N Grande Avenue, north of W Fresno Street

**Coordinates:** -110.98914°, 32.22503°

**Type:** Sidewalk

Size: 15 docks, 1 kiosk

**Station:** Standard station with 90 degree docks

Owner: City of Tucson

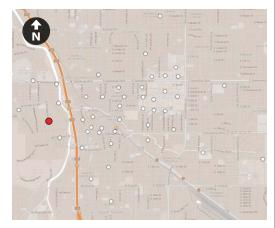
**Power:** Solar

**Orientation:** Bikes pull towards sidewalk, kiosk faces sidewalk

**Notes:** Concrete pad required prior to installation;

located in Menlo Park Historic District





Page 1 of 1



Tucson Bike Share Date: 06/16/2016 Version: 002 Designed: AW Drawn: EM Reviewed: AW

2 Menlo Park



Location: east side of N Bonita Avenue, opposite N

Commerce Park Loop

Coordinates: -110.9828, 32.2251

Type: on-street

Size: 15 docks, 1 kiosk

Station: standard station with 90-degree docks

Owner: City of Tucson

Power: solar

Orientation: bikes pull towards street, kiosk faces

sidewalk

Parking: 2-hour parking, 8 AM to 5PM


Notes:





Date 06/16/2016 Version: 002

Designed: AW Drawn: AW Reviewed: AW 3 A Bonita & Commerce Park Loop



**Location**: east side of N Bonita Avenue, south of N

Commerce Park Loop

Coordinates: -110.9837, 32.2264

Type: on-street

Size: 15 docks, 1 kiosk

Station: standard station with 90-degree docks

Owner: City of Tucson

Power: solar

Orientation: bikes pull towards street, kiosk faces

sidewalk

Parking: 2-hour parking, 8 AM to 5PM

Notes:







Date 06/16/2016 Version: 002

Designed: AW Drawn: AW Reviewed: AW 3 B Bonita & Commerce Park Loop



**Location**: east side of N Bonita Avenue, north of N

Commerce Park Loop

Coordinates: -110.9837, 32.2264

Type: on-street

Size: 15 docks, 1 kiosk

Station: standard station with 90-degree docks

Owner: City of Tucson

Power: solar

Orientation: bikes pull towards street, kiosk faces

sidewalk

Parking: 2-hour parking, 8 AM to 5PM

Notes:







Date 06/16/2016 Version: 002

Designed: AW Drawn: AW Reviewed: AW 3 C
Bonita & Commerce Park Loop



**Location**: east side of N Bonita Avenue, north of N

Commerce Park Loop

**Coordinates**: -110.9851, 32.2277

Type: on-street

Size: 15 docks, 1 kiosk

Station: standard station with 90-degree docks

Owner: City of Tucson


Power: solar

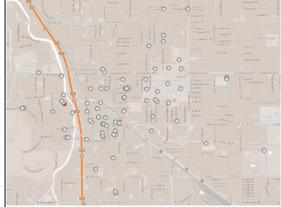
Orientation: bikes pull towards street, kiosk faces

sidewalk

Parking: 2-hour parking, 8 AM to 5PM

Notes:








Date 06/16/2016 Version: 002

Designed: AW Drawn: AW Reviewed: AW 3 D Bonita & Commerce Park Loop



S AVENIDA DEL CONVENTO

**Location:** East side of S Avenida del Convento, south of W Congress Street

**Coordinates:** -110.98527°, 32.22018°

**Type:** Sidewalk

**Size:** 15 docks, 1 kiosk

**Station:** Standard station with 90 degree docks

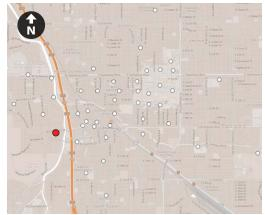
Owner: City of Tucson

**Power:** Solar

**Orientation:** Bikes pull towards sidewalk, kiosk faces sidewalk

Notes:





Page 1 of 1



Tucson Bike Share Date: 06/16/2016 Version: 002 Designed: AW Drawn: EM Reviewed: AW

4 Mercado B



 $\textbf{Location} \colon \mathsf{north} \ \mathsf{side} \ \mathsf{of} \ \mathsf{W} \ \mathsf{Cushing} \ \mathsf{Street} \text{, west of} \ \mathsf{S} \ \mathsf{Linda}$ 

Avenue

Coordinates: -110.9837, 32.2175

Type: sidewalk

Size: 15 docks, 1 kiosk

Station: standard station with 90-degree docks

Owner: City of Tucson

Power: solar

Orientation: bikes pull towards sidewalk, kiosk faces into

sidewalk

Notes:







Date 06/16/2016 Version: 002

Designed: AW Drawn: AW Reviewed: AW

5 Mercado A

Off-street station in W Granada Avenue median, looking north from just west of W Cushing Street



**Location:** W Granada Avenue median, southwest of W Cushing Street

**Coordinates:** -110.97791°, 32.21741°

**Type:** Off-street

**Size:** 19 docks, 1 kiosk

**Station:** Standard station with 90 degree docks

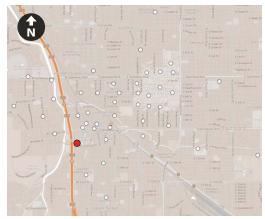
Owner: City of Tucson

**Power:** Solar

**Orientation:** Bikes pull south, kiosk faces south

**Notes:** Located in Barrio El Membrillo Historic District

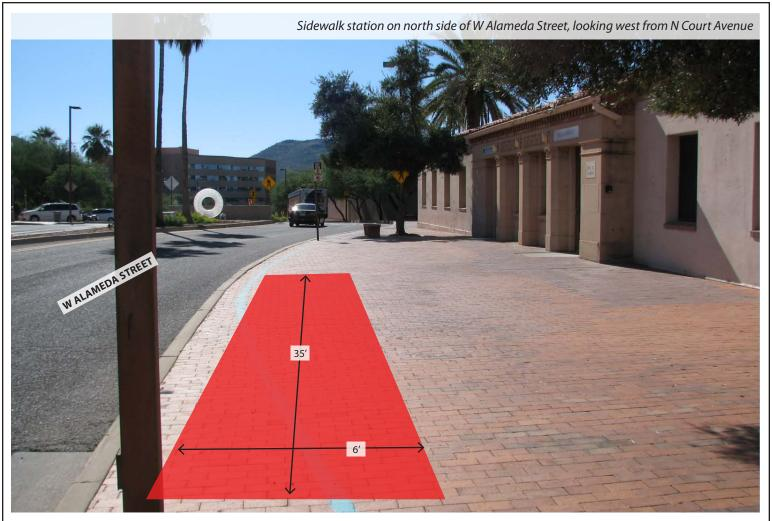




Page 1 of 1



Tucson Bike Share Date: 06/16/2016 Version: 002 Designed: AW Drawn: EM Reviewed: AW 6 Cushing & I-10



**Location:** North side of W Alameda Street, west of N Court Avenue

**Coordinates:** -110.974020 °, 32.223541°

**Type:** Sidewalk

Size: 13 docks, 1 kiosk

**Station:** Standard station with 90 degree docks

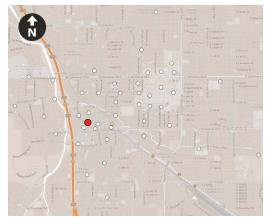
Owner: City of Tucson

**Power:** Solar

**Orientation:** Bikes pull towards sidewalk, kiosk faces sidewalk

**Notes:** Located in El Presidio Historic District





Page 1 of 1



Tucson Bike Share Date: 06/16/2016 Version: 002 Designed: AW Drawn: EM Reviewed: AW 7 A Presidio Park

Sidewalk station on north side of W Alameda Street against art museum, looking north from W Alameda Street



**Location:** North side of W Alameda Street against art museum, west of N Court

Avenue

**Coordinates:** -110.973971 °, 32.223612°

**Type:** Sidewalk

Size: 11 docks, 1 kiosk

**Station:** Standard station with 90 degree docks

Owner: City of Tucson

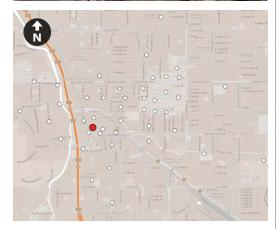
Power: Solar

**Orientation:** Bikes pull towards sidewalk, kiosk faces sidewalk

**Notes:** Bike racks to be relocated.

Located in El Presidio Historic District





Page 1 of 1



Tucson Bike Share Date: 06/16/2016 Version: 002 Designed: AW Drawn: EM Reviewed: AW 7 B Presidio Park



**Location:** North side of W La Paz Street, west of S 10th Avenue

**Coordinates:** -110.97491°, 32.20878°

**Type:** On-street

Size: 21 docks, 1 kiosk

**Station:** Standard station with 90 degree docks

Owner: City of Tucson

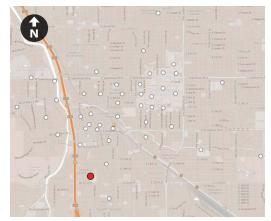
**Power:** Solar

**Orientation:** Bikes pull towards street, kiosk faces street

Parking: Unrestricted

Notes:





Page 1 of 1



Tucson Bike Share Date: 03/28/2016 Version: 002 Designed: AW Drawn: EM Reviewed: AW

8 Santa Rosa



**Location**: east side of S 6<sup>th</sup> Avenue, south of E 26<sup>th</sup> Street

Coordinates: -110.9687, 32.2024

Type: off-street

Size: 17 docks, 1 kiosk

**Station**: standard station with 90-degree docks

Owner: City of Tucson

**Power**: solar

**Orientation**: bikes pull into plaza, kiosk faces into plaza

Notes:





Date 06/16/2016 Version: 002

Designed: AW Drawn: AW Reviewed: AW 9 A South Tucson



**Location:** East side of S 6th Avenue, south of E 26th Street

**Coordinates:** -110.9683 °, 32.20254 °

**Type:** Off-street

Size: 15 docks, 1 kiosk

**Station:** Dual sided station with 90 degree docks

Owner: City of South Tucson

**Power:** Solar

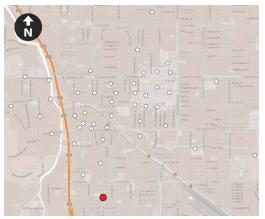
**Orientation:** Bikes pull towards both sides of the station, kiosk faces sidewalk

**Notes:** Station to be installed in place of 3 parking spaces in front of the

South Tucson Library. The adjacent disabled parking space will be

maintained.





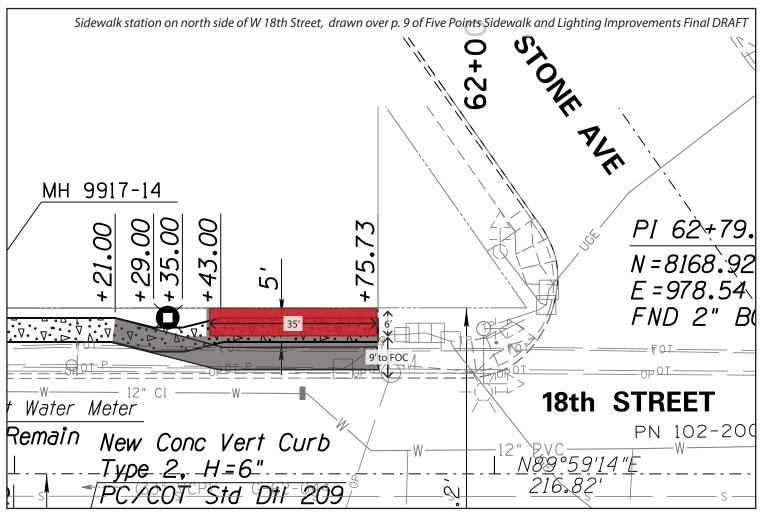
Page 1 of 1



Tucson Bike Share Date: 06/16/2016 Version: 002

Designed: AW
Drawn: EM
Reviewed: AW

9 B South Tucson



**Location:** North side of W 18th Street, west of S Stone Street

**Coordinates:** -110.9692 °, 32.21208 °

**Type:** Sidewalk

Size: 13 docks, 1 kiosk

**Station:** Standard station with 90 degree docks

Owner: City of Tucson

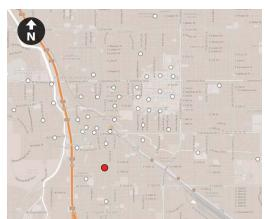
**Power:** Solar

**Orientation:** Bikes pull towards sikewalk, kiosk faces sidewalk

**Notes:** Concrete pad required prior to installation;

located in Barrio Libre Historic District





Page 1 of 1




Tucson Bike Share Date: 06/16/2016 Version: 002

6/2016 Designed
Drawn: E

Designed: AW Drawn: EM Reviewed: AW

10 A Five Points



Location: north side of W 18th Street, west of S Stone

Avenue

Coordinates: -110.0004, 32.2269

Type: on-street

Size: 19 docks, 1 kiosk

Station: standard station with 90-degree docks

Owner: City of Tucson

Power: solar

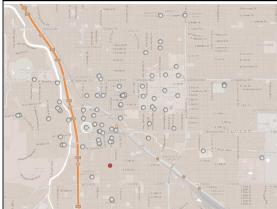
Orientation: bikes pull towards street, kiosk faces

sidewalk

**Parking**: no restrictions


**Notes**: Located in Barrio Libre Historic District







re 06/16/2016 Version: 002 Designed: AW Drawn: AW Reviewed: AW 10 B Five Points



**Location**: west side of S Church Avenue, south of E

McCormick Street

Coordinates: -110.9724, 32.2186

Type: sidewalk

Size: 17 docks, 1 kiosk

Station: standard station with 90-degree docks

Owner: City of Tucson

Power: solar

Orientation: bikes pull towards sidewalk, kiosk faces into

sidewalk

Notes: Located in Tucson Community Center Historic

Landscape





Date 06/16/2016 Version: 002 Designed: AW Drawn: AW Reviewed: AW 11 Convention Center



**Location:** West side of N Stone Avenue, north of W PenningtOn-street

**Coordinates:** -110.971588°, 32.223382°

**Type:** Sidewalk

Size: 27 docks, 1 kiosk

**Station:** Standard station with 90 degree docks

Owner: City of Tucson

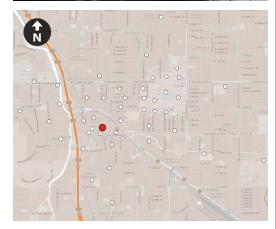
**Power:** Solar

**Orientation:** Bikes pull towards plaza, kiosk faces plaza

**Notes:** Bike racks to be relocated;

located in Downtown Tucson Historic District (pending)

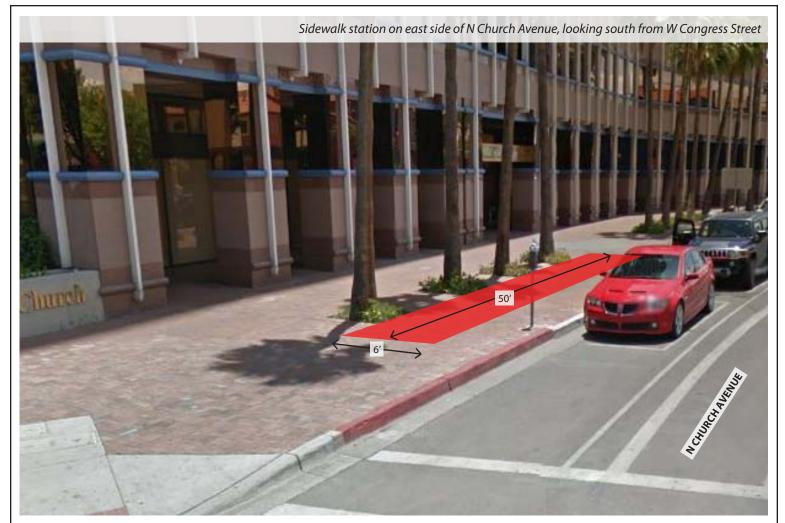




Page 1 of 1



Tucson Bike Share Date: 06/16/2016 Version: 002 Designed: AW Drawn: EM Reviewed: AW 12 Main Library



**Location:** East side of N Church Avenue, south of W Congress Street

**Coordinates:** -110.97229°, 32.22166°

**Type:** Sidewalk

Size: 19 docks, 1 kiosk

**Station:** Standard station with 90 degree docks

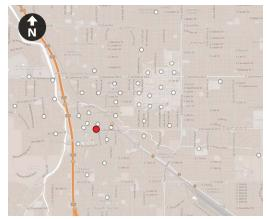
Owner: City of Tucson

**Power:** Solar

**Orientation:** Bikes pull towards street, kiosk faces street

Notes:






Page 1 of 1



Tucson Bike Share Date: 06/16/2016 Version: 002 Designed: AW Drawn: EM Reviewed: AW 13 Church & Congress



 $\textbf{Location} : east \ side \ of \ N \ 6^{th}$  Avenue, north of E Congress

Street

Coordinates: -110.9661, 32.2222

Type: off-street

Size: 16 docks, 1 kiosk

Station: standard station with 90-degree docks

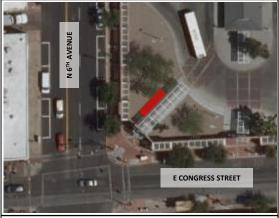
Owner: City of Tucson

Power: solar

Orientation: bikes pull towards walkway, kiosk faces into

walkway

Notes: requires concrete pad prior to installation







Date 06/16/2016 Version: 002

Designed: AW Drawn: AW Reviewed: AW 14 Ronstadt Center



**Location:** North side of E 13th Street, east of S 6th Street

**Coordinates:** -110.96836 °, 32.21858 °

**Type:** On-street

Size: 23 docks, 1 kiosk

**Station:** Dual-sided station with 90 degree docks

Owner: City of Tucson

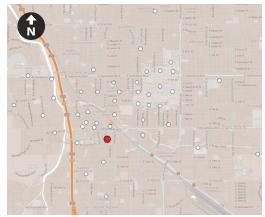
**Power:** Solar

**Orientation:** Bikes pull towards street and sidewalk, kiosk faces sidewalk

Parking: In place of four (4) metered diagonal parking spaces

**Notes:** Located in Armory Park Residential Historic District





Page 1 of 1



Tucson Bike Share Date: 06/16/2016 Version: 002 Designed: AW Drawn: EM Reviewed: AW 15 Armory Park



**Location:** East side of S 5th Avenue, south of E Congress Street

**Coordinates:** -110.96701 °, 32.22198 °

**Type:** Sidewalk

Size: 30 docks, 1 kiosk

**Station:** Standard station with 90 degree docks

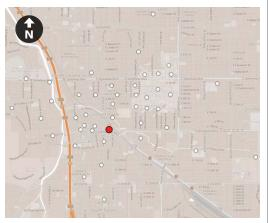
Owner: City of Tucson

**Power:** Solar

**Orientation:** Bikes pull towards sidewalk, kiosk faces sidewalk

**Notes:** Located in Downtown Tucson Historic District (pending)





Page 1 of 1



Tucson Bike Share Date: 06/16/2016 Version: 002 Designed: AW Drawn: EM Reviewed: AW 16 5th Ave & Congress



**Location:** South side of E 9th Street, east of N 4th Avenue

**Coordinates:** -32.223765 °, -110.965256 °

**Type:** On-street

Size: 23 docks, 1 kiosk

**Station:** Dual sided station with 90 degree docks

Owner: City of Tucson

**Power:** Solar

**Orientation:** Bikes pull towards both sides of the station, kiosk faces sidewalk

**Notes:** Bike share station to replace existing bike corral.

City to install delineators to mark station boundaries. Located in Iron Horse Expansion Historic District.






Page 1 of 1



Tucson Bike Share Date: 06/16/2016 Version: 002 Designed: AW Drawn: EM Reviewed: AW

17 4th Ave & 9th St



**Location:** North side of E 8th Street, east of N 4th Avenue

**Coordinates:** -110.965356°, 32.225181°

**Type:** On-street

Size: 23 docks, 1 kiosk

**Station:** Dual sided station with 90 degree docks

Owner: City of Tucson

**Power:** Solar

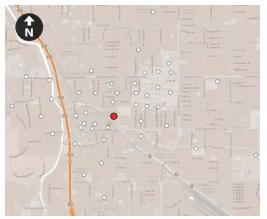
**Orientation:** Bikes pull towards both sides of the station, kiosk faces sidewalk

**Parking:** 2 hour metered back-in angle parking, 9am - 6pm Mon - Fri

**Notes:** Station replaces 2 metered parking spaces.

City to install delineators to mark station boundaries. Located in N 4th Avenue (pending historic district)






Page 1 of 1



Tucson Bike Share Date: 03/29/2016 Version: 001 Designed: AW Drawn: EM Reviewed: AW

18 4th Ave & 8th St



**Location:** North side of E 7th Street, east of N 4th Avenue

**Coordinates:** -110.965356°, 32.226487°

**Type:** On-street

Size: 23 docks, 1 kiosk

**Station:** Dual sided station with 90 degree docks

Owner: City of Tucson

**Power:** Solar

**Orientation:** Bikes pull towards both sides of the station, kiosk faces sidewalk

**Parking:** 2 hour metered back-in angle parking, 9am - 6pm Mon - Fri.

One metered disabled parking space.

**Notes:** Station to replace 2 metered parking spaces. Disabled parking space

to be relocated to 3rd space next to the station. City to install delineators to mark station boundaries. Located in N 4th Avenue (pending historic district)





Page 1 of 1



Tucson Bike Share Date: 06/16/2016 Version: 002 Designed: AW Drawn: EM Reviewed: AW

19 4th Ave & 7th St



**Location:** South side of E 5th Street, east of N 4th Avenue

**Coordinates:** -110.96545 °, 32.22902 °

**Type:** On-street

Size: 25 docks, 1 kiosk

**Station:** Dual sided station with 90 degree docks

Owner: City of Tucson

Power: Solar

**Orientation:** Bikes pull towards both sides of the station, kiosk faces sidewalk

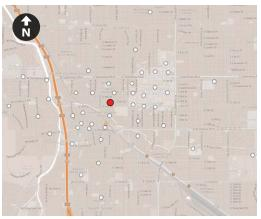
**Parking:** Metered back-in angled parking. 2 hour parking 9am -6pm Mon - Fri.

One metered disabled parking space.

**Notes:** Station to replace 3 metered parking spaces. Disabled parking space

to be relocated to east side of property driveway. Located in N 4th Avenue (pending historic district)





Page 1 of 1



Tucson Bike Share Date: 06/16/2016 Version: 002

Designed: AW Drawn: EM Reviewed: AW

20 A 4th Ave & 5th St



**Location**: north side of E 5<sup>th</sup> Street, east of N 4<sup>th</sup> Avenue

**Coordinates**: -110.9657, 32.2286

 $\textbf{Type} \colon \text{on-street}$ 

Size: 25 docks, 1 kiosk

**Station**: standard station with 90-degree docks

Owner: City of Tucson

**Power**: solar

**Orientation**: bikes pull towards street, kiosk faces

sidewalk

Parking: 30-minute freight loading zone

Notes: Located in N 4<sup>th</sup> Avenue (pending historic district)








Tucson Bike Share Ve

Date: 06/16/16 Version: 001 Designed: AW Drawn: AW Reviewed: AW 20 B 4th Ave & 5th St



**Location:** North side of E 5th Street, west of N 4th Avenue

**Coordinates:** -110.965893 °, 32.229105 °

**Type:** On-street

Size: 12 docks, 1 kiosk

**Station:** Standard station with 90 degree docks

Owner: City of Tucson

**Power:** Solar

**Orientation:** Bikes pull towards the street, kiosk faces the street

**Parking:** Metered back-in angled parking. 2 hour parking 9am -6pm Mon - Fri.

**Notes:** Station to replace 2 metered parking spaces.

City to install delineators to mark station boundaries. Located in N 4th Avenue (pending historic district)





Page 1 of 1



Tucson Bike Share Date: 03/29/2016 Version: 001 Designed: AW Drawn: EM Reviewed: AW 20 C 4th Ave & 5th St



Location: east side of N 3<sup>rd</sup> Avenue, north of University

Boulevard

Coordinates: -110.9644, 32.2315

Type: on-street

Size: 14 docks, 1 kiosk

Station: standard station with 90-degree docks

Owner: City of Tucson

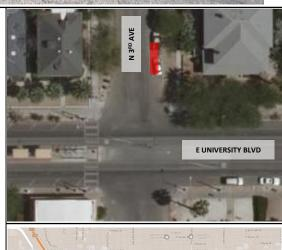
Power: solar

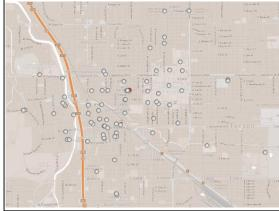
Orientation: bikes pull towards street, kiosk faces

sidewalk

Parking: unrestricted

Notes: Located in West University Historic District







Designed: AW Drawn: AW Reviewed: AW

21 A University & 3<sup>rd</sup> Ave



 $\textbf{Location} : south \ side \ of \ E \ University \ Boulevard, \ west \ of \ N$ 

3<sup>rd</sup> Avenue

Coordinates: -110.9644, 32.2315

Type: on-street

Size: 23 docks, 1 kiosk

Station: standard station with 90-degree docks

Owner: City of Tucson

Power: solar

Orientation: bikes pull towards street, kiosk faces

sidewalk

Parking: 2-hour, metered parking

Notes: Located in West University Historic District







Date 06/16/2016 Version: 002

Designed: AW Drawn: AW Reviewed: AW 21 B University & 3<sup>rd</sup> Ave





**Location:** North side of E 2nd street, west of N 4th Avenue

**Coordinates:** -110.965819°, 32.233035°

**Type:** Sidewalk

Size: 14 docks, 1 kiosk

**Station:** Dual sided station with 90 degree docks

Owner: City of Tucson

**Power:** Solar

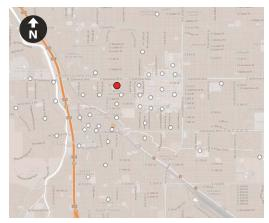
**Orientation:** Bikes pull towards both sides of station, kiosk faces sidewalk

**Notes:** Concrete pad required prior to installation;

sign to be relocated;

located in West University Historic District





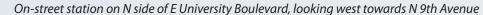
Page 1 of 1



Tucson Bike Share Date: 03/29/2016 Version: 001

Designed: AW
Drawn: EM
Reviewed: AW

22 Catalina Park





**Location:** N side of E University Boulevard, east of N 9th Avenue

**Coordinates:** -110.973045 °, 32.231683 °

**Type:** On-street

**Size:** 16 docks, 1 kiosk

**Station:** Standard station with 90 degree docks

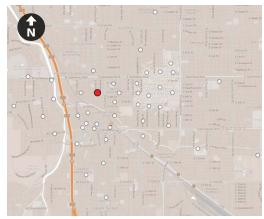
Owner: City of Tucson

**Power:** Solar

**Orientation:** Bikes pull towards street, kiosk faces street

Notes:





Page 1 of 1



Tucson Bike Share Date: 06/16/2016 Version: 002 Designed: AW Drawn: EM Reviewed: AW 23 A University & Stone



**Location:** N side of E University Boulevard, east of N Stone Avenue

**Coordinates:** -110.97116°, 32.23157°

**Type:** On-street

Size: 15 docks, 1 kiosk

**Station:** Standard station with 90 degree docks

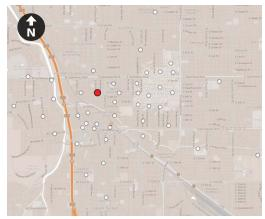
Owner: City of Tucson

**Power:** Solar

**Orientation:** Bikes pull towards street, kiosk faces sidewalk

**Notes:** Located in West University Historic District





Page 1 of 1



Tucson Bike Share Date: 06/16/2016 Version: 002 Designed: AW Drawn: EM Reviewed: AW 23 B University & Stone



**Location:** North side of W University Boulevard, east of N Ash Avenue

**Coordinates:** -110.972384°, 32.231689°

**Type:** On-street

Size: 15 docks, 1 kiosk

**Station:** Standard station with 90 degree docks

Owner: City of Tucson

**Power:** Solar

**Orientation:** Bikes pull towards street, kiosk faces sidewalk

Parking: Unrestricted

**Notes:** 

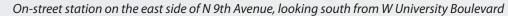




Page 1 of 1



Tucson Bike Share Date: 11/02/2016 Version: 001 Designed: EM Drawn: EM Reviewed: AW 23 C University & Ash





**Location:** East side of N 9th Avenue, south of W University Boulevard

**Coordinates:** -110.973256°, 32.231459°

**Type:** On-street

Size: 17 docks, 1 kiosk

**Station:** Standard station with 90 degree docks

Owner: City of Tucson

**Power:** Solar

**Orientation:** Bikes pull towards street, kiosk faces street

Parking: Unrestricted

**Notes:** 





Page 1 of 1



Tucson Bike Share Date: 11/02/2016 Version: 001 Designed: EM Drawn: EM Reviewed: AW 23 D 9th Av & University Sidewalk station on the west side of N Stone Avenue looking south towards W Speedway Boulevard



**Location:** West side of N Stone Avenue, north of W Speedway Boulevard

**Coordinates:** -110.971951°, 32.236277°

**Type:** Sidewalk

**Size:** 19 docks, 1 kiosk

**Station:** Standard station with 90 degree docks

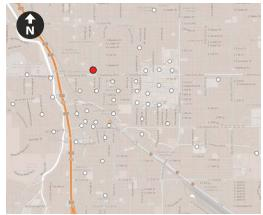
Owner: City of Tucson

**Power:** Solar

**Orientation:** Bikes pull towards sidewalk, kiosk faces sidewalk

**Notes:** Concrete pad required prior to installation






Page 1 of 1



Tucson Bike Share Date: 06/16/2016 Version: 002 Designed: AW Drawn: EM Reviewed: AW 24 Pima Community College Sidewalk station on south side of E 1st Street, looking east towards N Tyndall Avenue



**Location:** South side of E 1st Street, west of N Tyndall Avenue

**Coordinates:** -110.95838°, 32.23427°

Sidewalk Type:

21 docks, 1 kiosk Size:

**Station:** Standard station with 90 degree docks

City of Tucson **Owner:** 

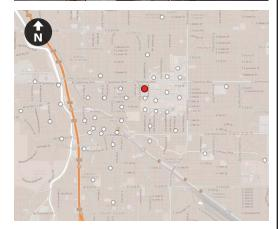
**Power:** Solar

**Orientation:** Bikes pull towards sidewalk, kiosk faces sidewalk

Notes: Concrete pad required prior to installation;

located in West University Historic District






Page 1 of 1



Tucson **Bike Share**  Date: 06/16/2016 Version: 002

Designed: AW Drawn: EM Reviewed: AW

25 Tyndall & 1st St



**Location:** East side of N Tyndall Avenue, south of E University Boulevard

**Coordinates:** -110.95784°, 32.2315°

**Type:** Sidewalk

Size: 25 docks, 1 kiosk

**Station:** Standard station with 90 degree docks

Owner: University of Arizona

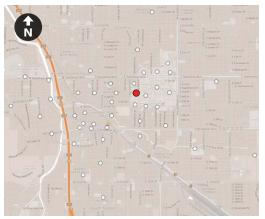
Power: Solar

**Orientation:** Bikes pull towards sidewalk, kiosk faces sidewalk

**Notes:** Bike racks, benches, and planters will need to be relocated;

located in West University Historic District






Page 1 of 1



Tucson Bike Share Date: 06/16/2016 Version: 002 Designed: AW Drawn: EM Reviewed: AW 26 Main Gate Square



**Location:** South side of E 9th Street, east of N Park Avenue

**Coordinates:** -110.95618°, 32.22377°

**Type:** On-street

**Size:** 15 docks, 1 kiosk

**Station:** Standard station with 90 degree docks

Owner: City of Tucson

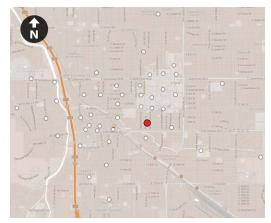
**Power:** Solar

**Orientation:** Bikes pull towards street, kiosk faces sidewalk

**Parking:** Permit parking Mon - Fri 7am - 5pm

Notes:





Page 1 of 1



Tucson Bike Share Date: 06/16/2016 Version: 002 Designed: AW Drawn: EM Reviewed: AW 27 9th St & Park



**Location:** East side of S Park Avenue, north of E Miles Street

**Coordinates:** -110.9563 °, 32.21955 °

**Type:** On-street

Size: 17 docks, 1 kiosk

**Station:** Standard station with 90 degree docks

Owner: City of Tucson

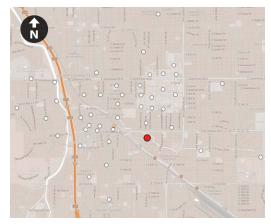
**Power:** Solar

**Orientation:** Bikes pull towards street, kiosk faces street

Parking: Unrestricted

Notes:





Page 1 of 1



Tucson Bike Share Date: 06/16/2016 Version: 002 Designed: AW Drawn: EM Reviewed: AW 28 Lost Barrio



**Location:** South side of E 6th Street, east of N Highland Avenue

**Coordinates:** -110.95062°, 32.22773°

**Type:** Sidewalk

Size: 17 docks, 1 kiosk

**Station:** Standard station with 90 degree docks

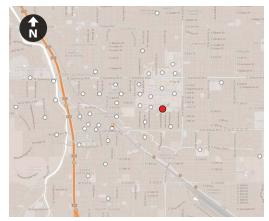
Owner: University of Arizona

**Power:** Solar

**Orientation:** Bikes pull towards sidewalk, kiosk faces sidewalk

**Notes:** Bike racks to be relocated

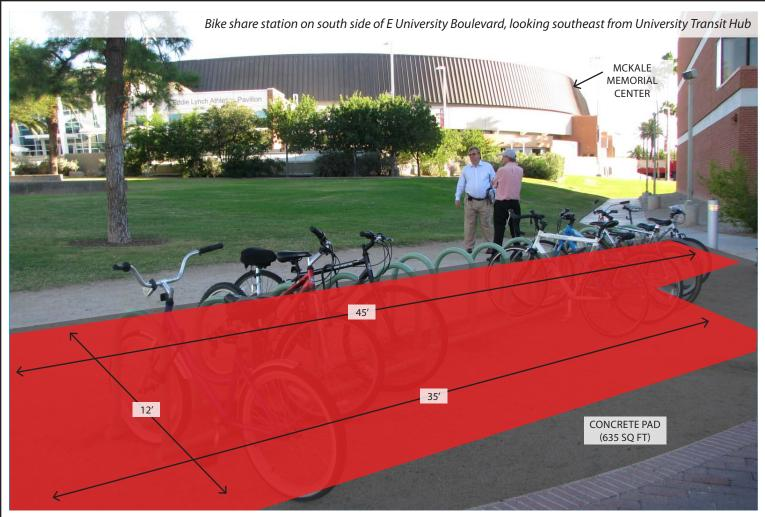




Page 1 of 1



Tucson Bike Share Date: 06/16/2016 Version: 002 Designed: AW Drawn: EM Reviewed: AW 29 Student Rec Center



**Location:** South side of E University Boulevard, east of N Cherry Avenue

**Coordinates:** -110.94657 °, 32.23165 °

**Type:** Off-street

Size: 31 docks, 1 kiosk

**Station:** Dual sided station with 90 degree docks

Owner: University of Arizona

Power: Solar

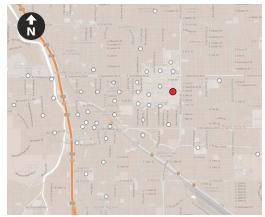
**Orientation:** Bikes pull towards pedestrian path and grass, kiosk faces

pedestrian path

**Notes:** Concrete pad required prior to installation

Bike racks to be relocated





Page 1 of 2



Tucson Bike Share Date: 06/16/2016 Version: 002 Designed: AW Drawn: EM Reviewed: AW

30 University Transit Hub



**Location:** South side of E University Boulevard, east of N Cherry Avenue

**Coordinates:** -110.94657°, 32.23165°

**Type:** Off-street

Size: 31 docks, 1 kiosk

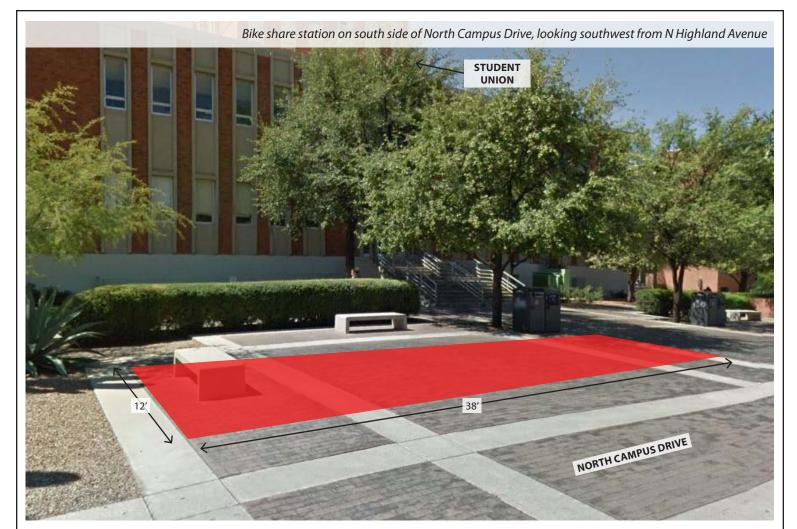




Page 2 of 2



Tucson Bike Share Date: 06/16/2016 Version: 002 Designed: AW Drawn: EM Reviewed: AW 30 University Transit Hub



**Location:** South side on North Campus Drive, west of N Highland Avenue

**Coordinates:** -110.95068 °, 32.23309 °

**Type:** Off-street

Size: 29 docks, 1 kiosk

**Station:** Dual sided station with 90 degree docks

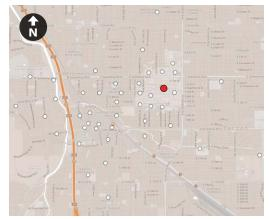
Owner: University of Arizona

**Power:** Solar

**Orientation:** Bikes pull towards plaza, kiosk faces plaza

**Notes:** Bench to be relocated





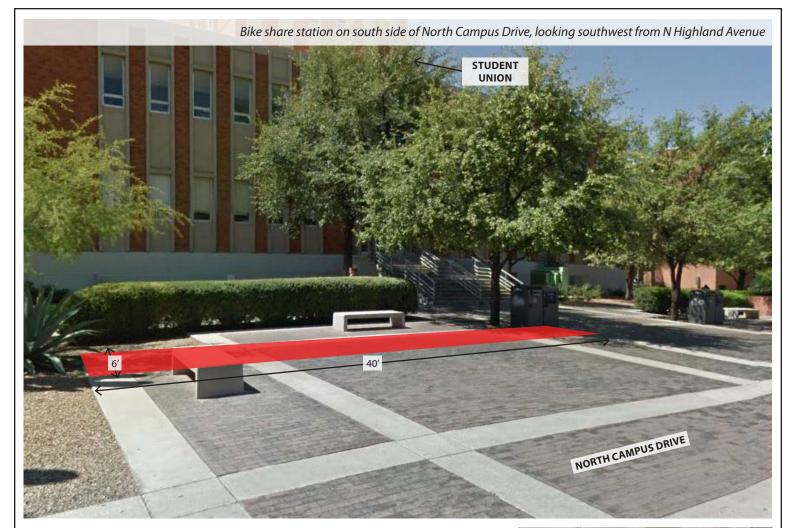
Page 1 of 2



Tucson Bike Share Date: 02/15/2016 Version: 002

Designed: AW Drawn: EM Reviewed: AW

31 OPTION 1 UA Admin/2nd St Garage



**Location:** South side on North Campus Drive, west of N Highland Avenue

**Coordinates:** -110.95068 °, 32.23309 °

**Type:** Off-street

Size: 15 docks, 1 kiosk

**Station:** Standard station with 90 degree docks

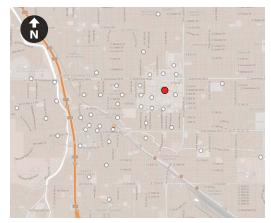
Owner: University of Arizona

**Power:** Solar

**Orientation:** Bikes pull towards plaza, kiosk faces plaza

**Notes:** Bench, trash and recycling bins to be relocated





Page 2 of 2



Tucson Bike Share Date: 06/16/2016 Version: 002

Designed: AW Drawn: EM Reviewed: AW

31 OPTION 2 UA Admin/2nd St Garage



**Location:** East side of N Olive Road, south of E Helen Street

**Coordinates:** -110.95496 °, 32.23721 °

**Type:** Off-street

Size: 23 docks, 1 kiosk

**Station:** Dual sided station with 90 degree docks

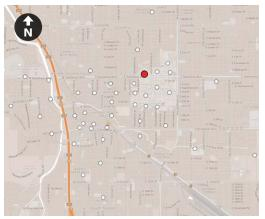
Owner: University of Arizona

**Power:** Solar

**Orientation:** Bikes pull towards multiuse path and plaza, kiosk faces multiuse path

Notes:






Page 1 of 1



Tucson Bike Share Date: 06/16/2016 Version: 002 Designed: AW Drawn: EM Reviewed: AW 32 Park Ave Garage



**Location:** North side of E Lester Street, west of N Park Avenue

**Coordinates:** - 110.95707 °, 32.24354 °

**Type:** On-street

Size: 15 docks, 1 kiosk

**Station:** Standard station with 90 degree docks

Owner: City of Tucson

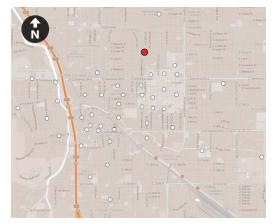
**Power:** Solar

**Orientation:** Bikes pull towards street, kiosk faces sidewalk

Parking: Unrestricted

Notes:





Page 1 of 1



Tucson Bike Share Date: 06/16/2016 Version: 002

Designed: AW Drawn: EM Reviewed: AW 33 Lester & Park



Location: east side of N Mountain Avenue, north of E

Linden Street

Coordinates: -110.9521, 32.2448

Type: sidewalk

Size: 7 docks, 1 kiosk

Station: standard station with 90-degree docks

Owner: City of Tucson

Power: solar

Orientation: bikes pull towards sidewalk, kiosk faces

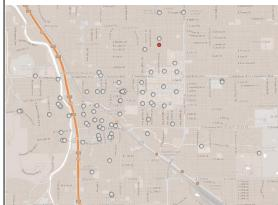
sidewalk

Notes: Bus shelter to be modified and southern bench and

light poles to be removed prior to installation.

Located in Jefferson Park Historic District







Date: 06/16/16 Version: 002

Designed: AW Drawn: AW Reviewed: AW

34 **Mountain & Linden** 



**Location:** North side of E Copper Street, east of N Mountain Avenue

**Coordinates:** -110.95242 °, 32.25401 °

**Type:** On-street

Size: 15 docks, 1 kiosk

**Station:** Standard station with 90 degree docks

Owner: City of Tucson

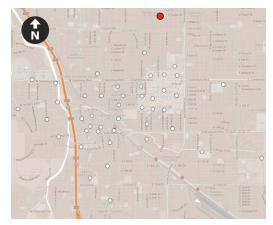
**Power:** Solar

**Orientation:** Bikes pull towards street, kiosk faces sidewalk

Parking: Unrestricted

**Notes:** 





Page 1 of 1



Tucson Bike Share Date: 06/16/2016 Version: 002 Designed: AW Drawn: EM Reviewed: AW 35 Mountain & Copper



**Location**: north side of E Copper Street, west of N

Campbell Avenue

**Coordinates**: -110.9446, 32.2536

Type: on-street

Size: 13 docks, 1 kiosk

Station: standard station with 90-degree docks

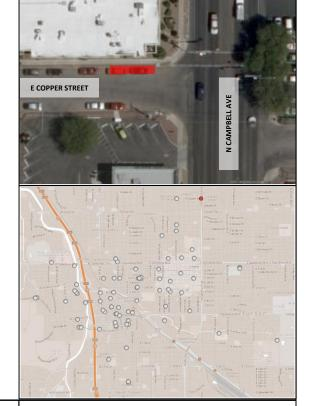
Owner: City of Tucson

Power: solar

**Orientation**: bikes pull into street, kiosk faces sidewalk

Parking: unrestricted

Notes:





Date: 02/10/16 Version: 001 Designed: AW Drawn: AW Reviewed: AW 36
Campbell & Copper



**Location:** East side of N Warren Avenue, north of E Drachman Street

**Coordinates:** -110.94728 °, 32.23971 °

**Type:** Off-street

**Size:** 19 docks, 1 kiosk

**Station:** Standard station with 90 degree docks

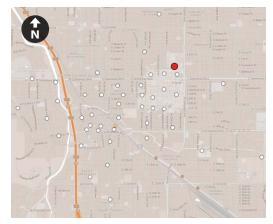
Owner: University of Arizona

**Power:** Solar

**Orientation:** Bikes pull towards plaza, kiosk faces plaza

Notes:






Page 1 of 1



Tucson Bike Share Date: 06/16/2016 Version: 002 Designed: AW Drawn: EM Reviewed: AW

37 Banner Medical Center



**Location:** S side of E Helen Street, E of N Warren Avenue

**Coordinates:** -110.94634 °, 32.23729 °

**Type:** Sidewalk

**Size:** 19 docks, 1 kiosk

**Station:** Standard station with 90 degree docks

Owner: City of Tucson & University of Arizona

**Power:** Solar

**Orientation:** Bikes pull towards sidewalk, kiosk faces sidewalk

**Notes:** Concrete pad required prior to installation

Benches to be relocated





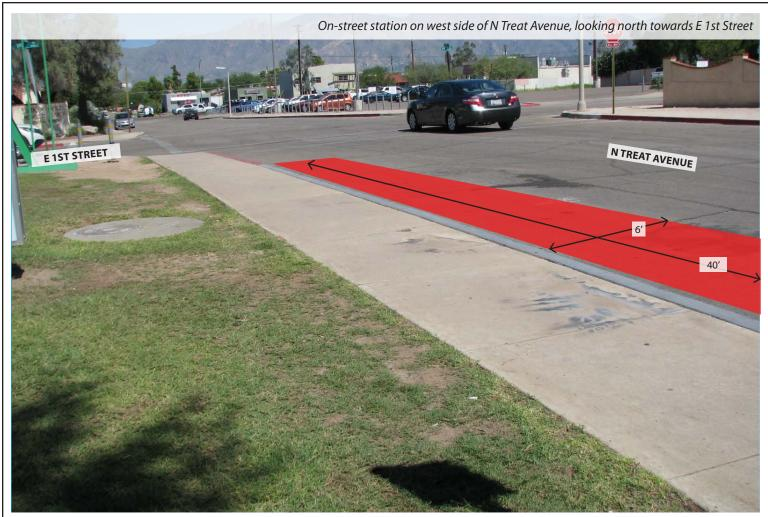
Page 1 of 1



Tucson Bike Share Date: 06/16/2016 Version: 002

Designed: AW
Drawn: EM
Reviewed: AW

38 Warren & Helen



**Location:** West side of N Treat Avenue, south of E 1st Street

**Coordinates:** -110.93116 °, 32.23478 °

**Type:** On-street

**Size:** 15 docks, 1 kiosk

**Station:** Standard station with 90 degree docks

Owner: City of Tucson

**Power:** Solar

**Orientation:** Bikes pull towards street, kiosk faces sidewalk

Parking: Unrestricted

**Notes:** Located in Sam Hughes Residential Historic District






Page 1 of 1



Tucson Bike Share Date: 06/16/2016 Version: 002 Designed: AW Drawn: EM Reviewed: AW 39 A Himmel Park



**Location:** South side of E 1st Street, west of N Treat Avenue

**Coordinates:** -110.931968°, 32.234879°

**Type:** Off-street

**Size:** 19 docks, 1 kiosk

**Station:** Dual-sided station with 90 degree docks

Owner: City of Tucson

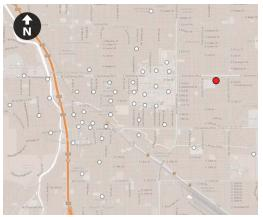
**Power:** Solar

**Orientation:** Bikes pull towards both sides of station, kiosk faces sidewalk

**Notes:** Concrete pad required prior to installation; signs to be relocated.

Located in Sam Hughes Residential Historic District





Page 1 of 1



Tucson Bike Share Date: 03/29/2016 Version: 001 Designed: AW Drawn: EM Reviewed: AW 39 B Himmel Park



**Location:** North side of E 6th Street, east of N Tucson Boulevard

**Coordinates:** -110.935130 °, 32.228009 °

**Type:** Sidewalk

**Size:** 17 docks, 1 kiosk

**Station:** Standard station with 90 degree docks

Owner: City of Tucson

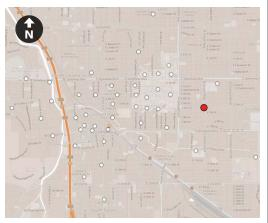
**Power:** Solar

**Orientation:** Bikes pull towards both sides of station, kiosk faces sidewalk

**Notes:** Parking sign and planter to be relocated;

located in Sam Hughes Residential Historic District

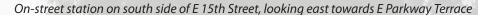




Page 1 of 1



Tucson Bike Share Date: 03/29/2016 Version: 001 Designed: AW Drawn: EM Reviewed: AW 40 Tucson & 6th St





**Location:** South side of E 15th Street, west of E Parkway Terrace

**Coordinates:** -110.93815 °, 32.21613 °

**Type:** On-street

**Size:** 15 docks, 1 kiosk

**Station:** Standard station with 90 degree docks

Owner: City of Tucson

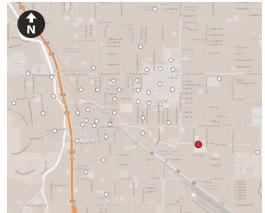
**Power:** Solar

**Orientation:** Bikes pull towards street, kiosk faces sidewalk

Parking: Unrestricted

**Notes:** Near Arroyo Chico Greenway





Page 1 of 1



Tucson Bike Share Date: 06/16/2016 Version: 002 Designed: AW Drawn: EM Reviewed: AW

41 Rincon Vista Sports Complex



**Location:** South side of E Camino Campestre, west of Randolph Way

**Coordinates:** -110.91851 °, 32.21423 °

**Type:** On-street

Size: 26 docks, 1 kiosk

**Station:** Standard station with 90 degree docks

Owner: City of Tucson

**Power:** Solar

**Orientation:** Bikes pull towards street, kiosk faces street

Parking: Unrestricted

**Notes:** 






Page 1 of 1



Tucson Bike Share Date: 06/16/2016 Version: 002

Designed: AW Drawn: EM Reviewed: AW 42 Reid Park



**Location:** East side of W Paseo Redondo, north of W Alameda Street

**Coordinates:** - 110.978033 °, 32.223054 °

**Type:** On street

Size: 14 docks, 1 kiosk

**Station:** Standard station with 90 degree docks

Owner: City of Tucson

**Power:** Solar

**Orientation:** Bikes pull towards street, kiosk faces sidewalk

**Parking:** 2 hour metered parking 8am - 5 pm Mon - Fri

**Notes:** Replaces 2 metered parking spaces





Page 1 of 1



Tucson Bike Share Date: 11/02/2016 Version: 001

Designed: EM Drawn: EM Reviewed: AW 43 A El Rio Downtown



**Location:** West side of W Paseo Redondo, north of W Alameda Street

**Coordinates:** -110.978339°, 32.223342°

**Type:** On street

Size: 15 docks, 1 kiosk

**Station:** Standard station with 90 degree docks

Owner: City of Tucson

**Power:** Solar

**Orientation:** Bikes pull towards street, kiosk faces street

Notes:





Page 1 of 1



Tucson Bike Share Date: 11/02/2016 Version: 001 Designed: EM Drawn: EM Reviewed: AW 43 B El Rio Downtown



**Location:** West side of N Granada Avenue, north of W Alameda Street

**Coordinates:** -110.976773 °, 32.222695 °

**Type:** On-street

Size: 15 docks, 1 kiosk

**Station:** Standard station with 90 degree docks

Owner: City of Tucson

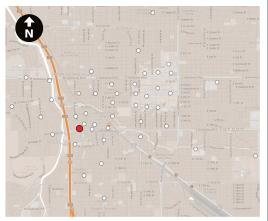
**Power:** Solar

**Orientation:** Bikes pull towards street, kiosk faces sidewalk

**Notes:** See TDOT plan to add parking back to curbside lanes on N Granada

Avenue - see next page.





Page 1 of 2



Tucson Bike Share Date: 11/02/2016 Version: 002 Designed: AW Drawn: EM Reviewed: AW

44 Granada Av & Alameda St



## Granada Parking at Alameda

Not for Construction 07-14-15

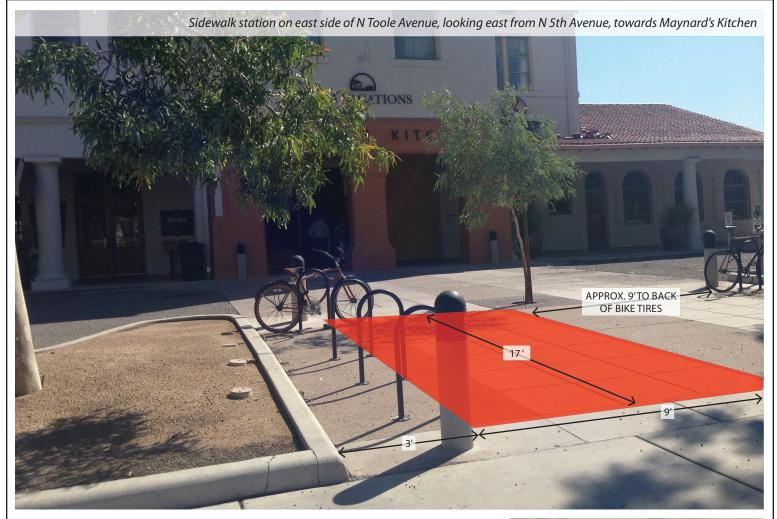
Page 2 of 2



Tucson Bike Share

Date: 11/02/2016 Version: 003 Designed: AW Drawn: EM Reviewed: AW

44 Granada Av & Alameda St



**Location:** East side of N Toole Avenue, south of N 5th Avenue

**Coordinates:** - 110.966742°, 32.222879°

**Type:** Sidewalk

Size: 8 docks, 1 kiosk

**Station:** Dual sided station with 90 degree docks

Owner: City of Tucson

**Power:** Solar

**Orientation:** Bikes pull towards both sides of the station, kiosk faces walkway

(southeast)

**Notes:** Bike racks to be relocated.



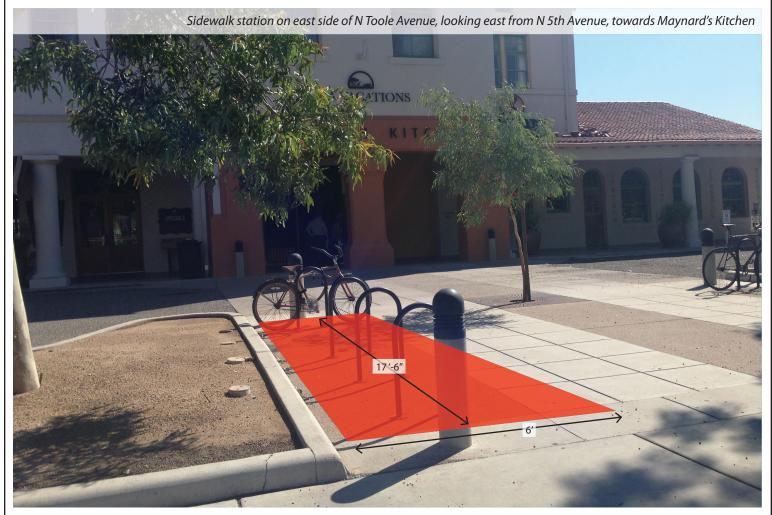


Page 1 of 1



Tucson Bike Share Date: 11/02/2016 Version: 001

/2016 Designed: EM Drawn: EM Reviewed: AW 45 A Maynard's



**Location:** East side of N Toole Avenue, south of N 5th Avenue

**Coordinates:** - 110.966742 °, 32.222879 °

**Type:** Sidewalk

**Size:** 6 docks, 1 kiosk

**Station:** Standard station with 90 degree docks

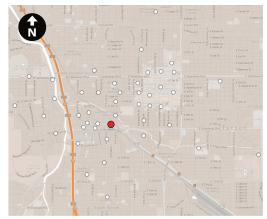
Owner: City of Tucson

**Power:** Solar

**Orientation:** Bikes pull towards walkway, kiosk faces walkway

**Notes:** Bike racks to be relocated.





Page 1 of 1



Tucson Bike Share Date: 11/02/2016 Version: 001

Designed: EM
Drawn: EM
Reviewed: AW

45 B Maynard's



**Location:** West side of N 6th Avenue, south of E 7th Street

**Coordinates:** - 110.968792°, 32.226268°

**Type:** Off street

Size: 17 docks, 1 kiosk

**Station:** Dual sided station with 90 degree docks

Owner: City of Tucson

**Power:** Solar

**Orientation:** Bikes pull towards both sides of the station, kiosk faces sidewalk (will

face planter after construction is complete).

**Parking:** 2 off-street parking spaces (estimated - parking lot to be redisigned)

**Notes:** Position is approximate, area to be reconstructed and parking lot

redesigned.

See next page for view of station in construction plan.





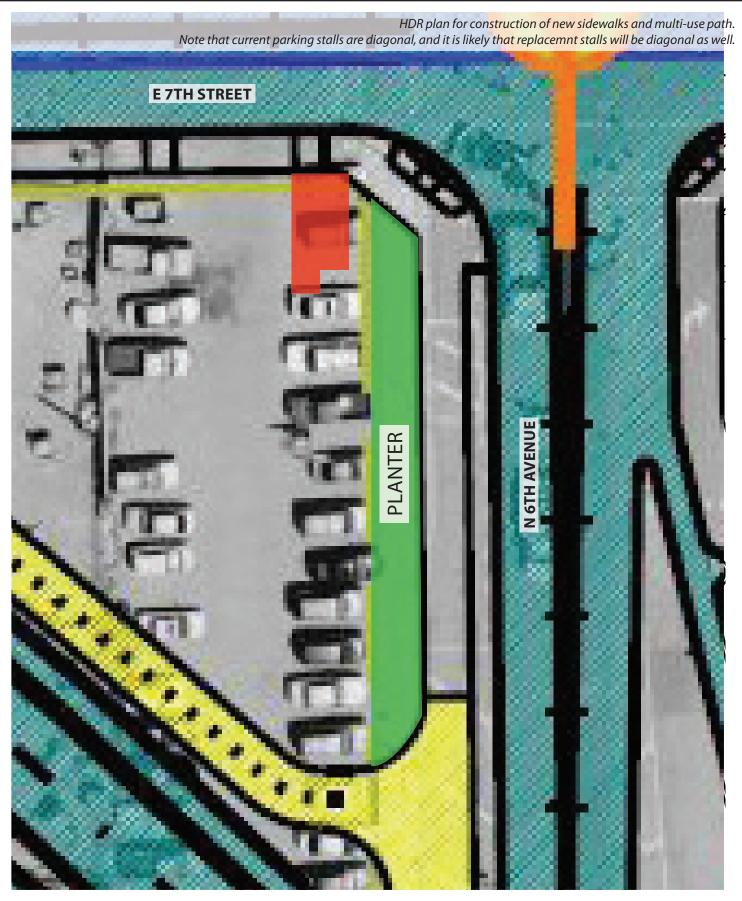
Page 1 of 2



Tucson Bike Share Date: 11/02/2016 Version: 001

2016 Designed: AW Drawn: EM Reviewed: AW

46 6th Ave & 7th St



Page 2 of 2

1 inch = 20'






Tucson **Bike Share**  Date: 11/02/2016 Version: 001

Designed: AW Drawn: EM Reviewed: AW

46 6th Av & 7th St

Off-street station on the north side of E Congress Street, looking northeast from west of S Toole Avenue



**Location:** North side of E Congress Street, west of S Toole Avenue

**Coordinates:** - 110.965266 °, 32.221612 °

**Type:** Off street

**Size:** 5 docks, 1 kiosk

**Station:** Standard station with 90 degree docks

Owner: City of Tucson

**Power:** Solar

Orientation: Bikes pull towards curb, kiosk faces curb

**Notes:** Bike racks to be relocated.

Station and/or bike batteries may require more frequent replacement

due to low solar exposure at this location





Page 1 of 1



Tucson Bike Share Date: 11/14/2016 Version: 001

Designed: EM Drawn: EM Reviewed: AW 47 Plaza Centro