Tucson Bike Share Site Plan: Station Locations in Historic Areas

Prepared for the Plans Review Subcommittee of the Tucson Pima County Historical Commission

February 25, 2016





Potential Tucson Sidewalk Station – University of Arizona

Wide sidewalk, medium pedestrian volumes, next to Streetcar station



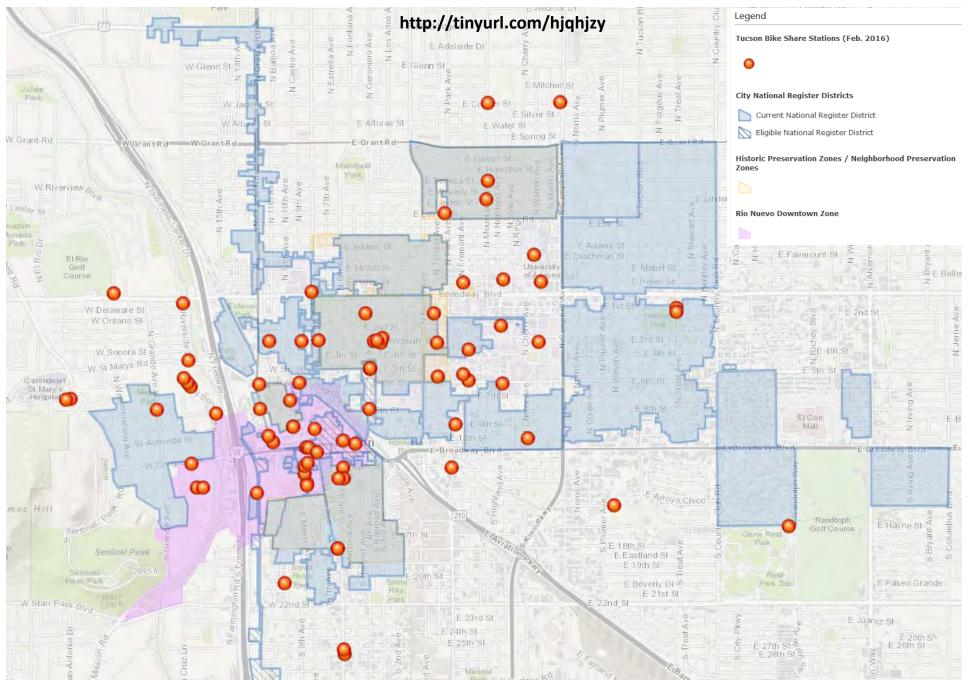


Potential Tucson Sidewalk Station – Mercado

Wide sidewalk, medium pedestrian volumes, next to Streetcar station



page intentionally blank



Bike Share Site Plan – Site Locations Map

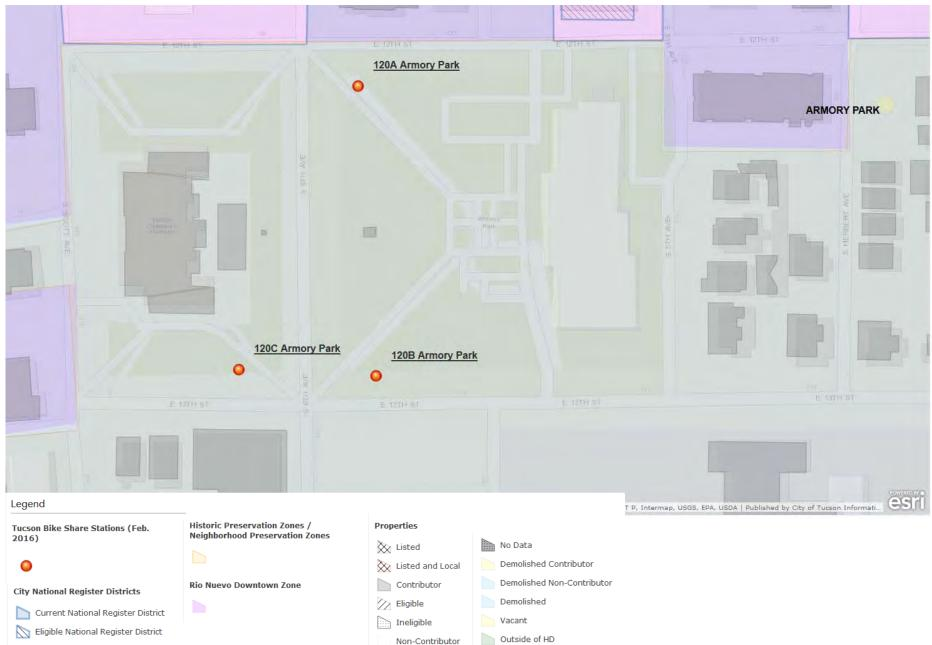
					ON	ON	CONCRET		S.
HISTORIC DISTRICT	STATION	ZONE	NEIGHBORHOOD	Phase	STREET	SIDEWAL	E PAD	UA	TUCSON
ARMORY PARK HISTORIC RESIDENTIAL	120A Armory Park	Armory Park HPZ	Armory Park	1		Х			
DISTRICT									
	120B Armory Park	Armory Park HPZ	Armory Park	1	Х				
	120C Armory Park	Armory Park HPZ	Armory Park	1		Х			
BARRIO EL MEMBRILLO HISTORIC DISTRICT	211 Granada Ave & Cushing St	Rio Nuevo Downtown	Barrio Viejo	1A		Х			
BARRIO LIBRE HISTORIC DISTRICT	129A Five Points		Barrio Viejo	1		x	x		
	129B Five Points		Barrio Viejo	1	Х				
DOWNTOWN TUCSON HISTORIC DISTRICT (ELIGIBLE)	119 5th & Congress	Rio Nuevo Downtown	Pie Allen	1		Х			
<u>(</u> ,	121B Church & Congress	Rio Nuevo Downtown		1		Х			
	122 Stone & Pennington	Rio Nuevo Downtown		1		х			
	217 Stone & Broadway	Rio Nuevo Downtown		1A		Х			
EL PRESIDIO HISTORIC DISTRICT	123A Presidio Park	El Presidio HPZ	El Presidio	1		х			
	123B Presidio Park	El Presidio HPZ	El Presidio	1		Х			
	209 Franklin & Court	Rio Nuevo Downtown	El Presidio	1A	х				
Outside of Jefferson Park Historic District	108A Lester & Park		Jefferson Park	1	Х				
JEFFERSON PARK HISTORIC DISTRICT	108B Mountain & Linden		Jefferson Park	1		Х			
	108C Seneca & Mountain		Jefferson Park	1	х				
JOHN SPRING NEIGHBORHOOD HISTORIC DISTRICT	113A University & 9th		Dunbar Spring	1	Х				
	215 University & 11th		Dunbar Spring	1A	Х				
MENLO PARK HISTORIC DISTRICT	126 Menlo Park		Menlo Park	1		Х	Х		
N 4TH AVENUE (ELIGIBLE)	114A 4th Avenue & 5th Street		West University	1	Х				
	114B 4th Avenue & 5th Street		West University	1	Х				
	115 4th Avenue & 8th Street		Pie Allen	1	Х				
RINCON HEIGHTS HISTORIC DISTRICT	207 Cherry & 10th		Rincon Heights	1A	Х				
SAM HUGHES RESIDENTIAL HISTORIC DISTRICT	110A Himmel Park		Sam Hughes	1	Х				
	110B Himmel Park		Sam Hughes	1		Х	Х		
TUCSON COMMUNITY CENTER HISTORIC LANDSCAPE	121A Church & Congress	Rio Nuevo Downtown		1		Х			
	222A Convention Center	Rio Nuevo Downtown		1A		х			
	222B Convention Center	Rio Nuevo Downtown		1A		х			
	222C Convention Center	Rio Nuevo Downtown		1A		х			
UNIVERSITY OF ARIZONA CAMPUS HISTORIC DISTRICT				1A		X	Х	х	
WEST UNIVERSITY HISTORIC DISTRICT	105 Main Gate Village	West University HPZ Main Gate UOD	West University	1		Х		Х	
	112 Catalina Park	West University HPZ	West University	1		Х	Х		


BIKE SHARE SITE PLAN - STATION LOCATIONS, HISTORIC AREAS

					ON	ON	CONCRET		S.
HISTORIC DISTRICT	STATION	ZONE	NEIGHBORHOOD	Phase	STREET	SIDEWAL	E PAD	UA	TUCSON
	113B University & 9th		West University	1	Х				
	204 1st Street & Tyndall Avenue	West University HPZ	West University	1A		Х	Х	Х	
		Main Gate UOD							
	208A University Boulevard & 3rd Avenue	West University HPZ	West University	1A	Х				
	208B University Boulevard & 3rd Avenue	West University HPZ	West University	1A	Х				
	208C University Boulevard & 3rd Avenue	West University HPZ	West University	1A	Х				
	208D University Boulevard & 3rd Avenue	West University HPZ	West University	1A	Х				
MAIN GATE UOD	205 5th Street & Tyndall Avenue	Main Gate UOD	West University	1A		Х	Х	Х	
NO HISTORIC DISTRICT, BUT IN RIO NUEVO	121B Church & Congress	Rio Nuevo Downtown		1		Х			
DOWNTOWN DISTRICT									
	125 Mercado	Rio Nuevo Downtown	Menlo Park	1		Х			
	210A Granada & Alameda	Rio Nuevo Downtown		1A	Х				
	210B Granada & Alameda	Rio Nuevo Downtown	El Presidio	1A	Х				
	219A Cushing Station	Rio Nuevo Downtown	Menlo Park	1A		Х			
	219B Cushing Station	Rio Nuevo Downtown	Menlo Park	1A		Х			
	223 Ronstadt Transit Center	Rio Nuevo Downtown		1A		Х	Х		
	224A Church & Ochoa	Rio Nuevo Downtown		1A		Х			
	224B Church & Ochoa	Rio Nuevo Downtown		1A		Х			

Page 2 of 2

Bike Share Site Plan – Site Locations Map Armory Park Historic District





Location: south side of E 12th Street, east of S 6th Avenue

Coordinates: -110.9674, 32.2194

Type: off-street

Size: 19 docks, 1 kiosk

Station: dual-sided station with 90-degree docks

Owner: City of Tucson – DPR

Power: solar


Orientation: bikes pull both sides of station, kiosk faces left of photo

Notes:



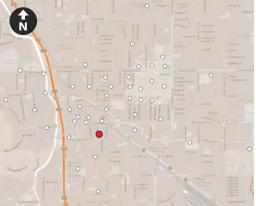


120A Armory Park



Location:	North side of E 13th Street, east of S 6th Street
Coordinates:	-110.96836 °, 32.21858 °
Туре:	On-street
Size:	23 docks, 1 kiosk
Station:	Dual-sided station with 90 degree docks
Owner:	City of Tucson
Power:	Solar
Orientation:	Bikes pull towards street and sidewalk, kiosk faces sidewalk
Parking:	In place of four (4) metered diagonal parking spaces
Notes:	Located in Armory Park Residential Historic District







Designed: AW Drawn: EM Reviewed: AW

120 B Armory Park Off-street station on N side of E 13th Street, looking west from S 6th Avenue



Location:	North side of E 13th Street, west of S 6th Avenue
Coordinates:	-110.968900 °, 32.218691 °
Туре:	Sidewalk
Size:	19 docks, 1 kiosk
Station:	Standard station with 90 degree docks
Owner:	City of Tucson
Power:	Solar
Orientation:	Bikes pull towards sidewalk, kiosk faces sidewalk
Notes:	Located in Armory Park Residential Historic District





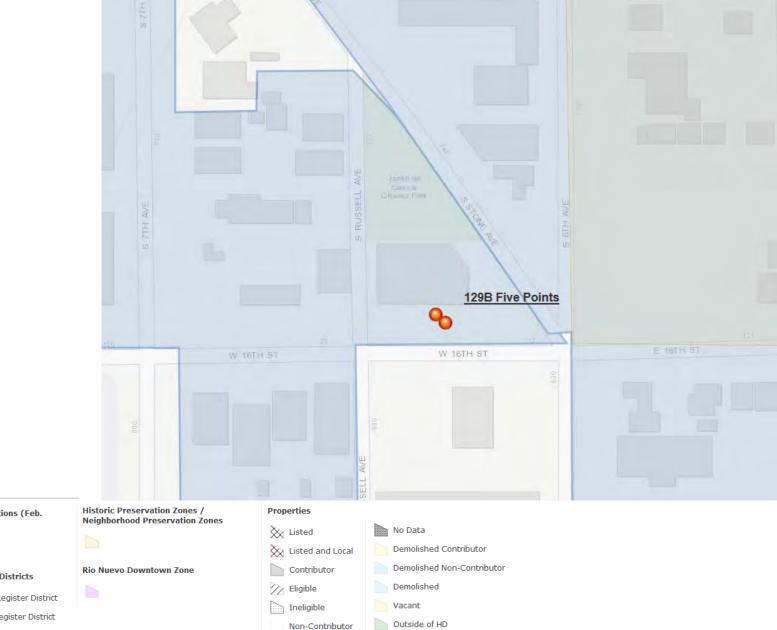
Page 1 of 1



Designed: AW Drawn: EM Reviewed: AW

120 C Armory Park

Bike Share Site Plan – Site Locations Map Barrio Libre Historic District



Legend

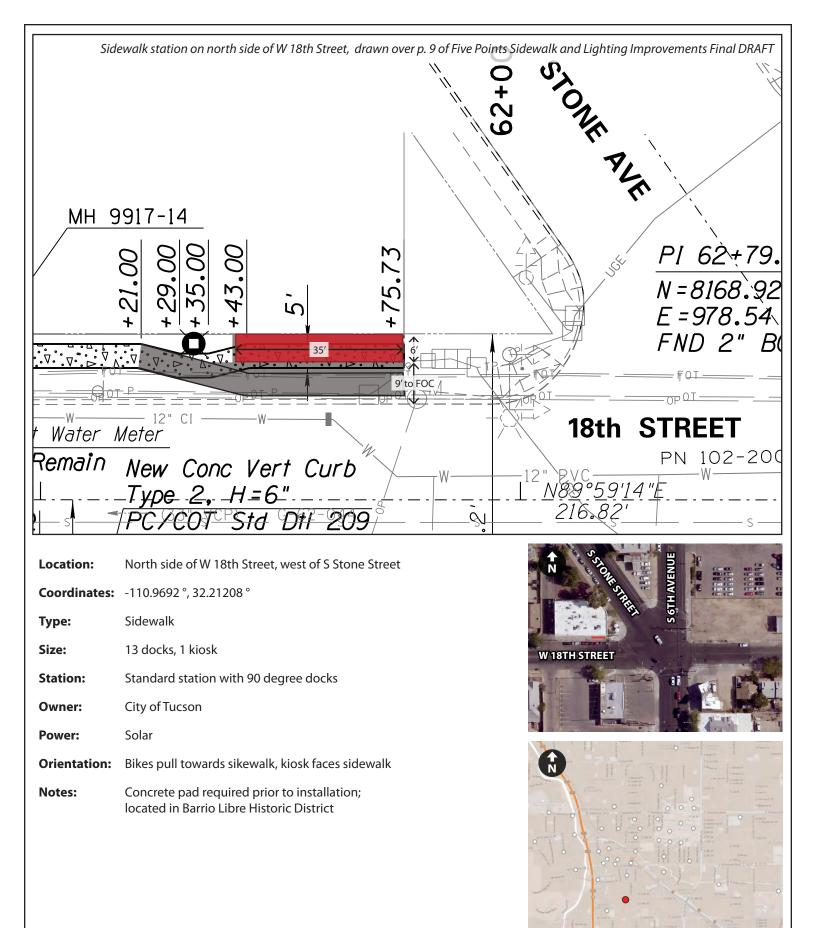
Tucson Bike Share Stations (Feb. 2016)

0

City National Register Districts

Current National Register District

Eligible National Register District





Designed: AW Drawn: EM Reviewed: AW 129 Five Points



Location: north side of W 18th Street, west of S Stone Avenue

Coordinates: -110.0004, 32.2269

Type: on-street

Size: 19 docks, 1 kiosk

Station: standard station with 90-degree docks

Owner: City of Tucson

Power: solar

Orientation: bikes pull towards street, kiosk faces sidewalk

Parking: no restrictions

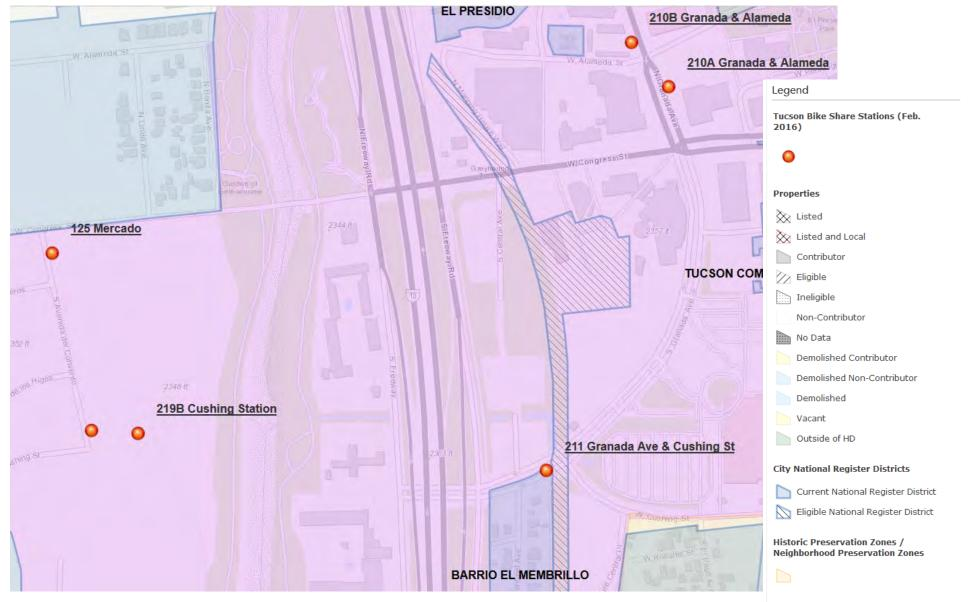
Notes:






Designed: AW Drawn: AW Reviewed: AW 129B Five Points

Bike Share Site Plan – Site Locations Map Barrio El Membrillo HD & No Historic District / Rio Nuevo Downtown District



Rio Nuevo Downtown Zone



Location:	East side of S Avenida del Convento, south of W Congress Street
Coordinates:	-110.98527 °, 32.22018 °
Туре:	Sidewalk
Size:	15 docks, 1 kiosk
Station:	Standard station with 90 degree docks
Owner:	City of Tucson
Power:	Solar
Orientation:	Bikes pull towards sidewalk, kiosk faces sidewalk
Notes:	

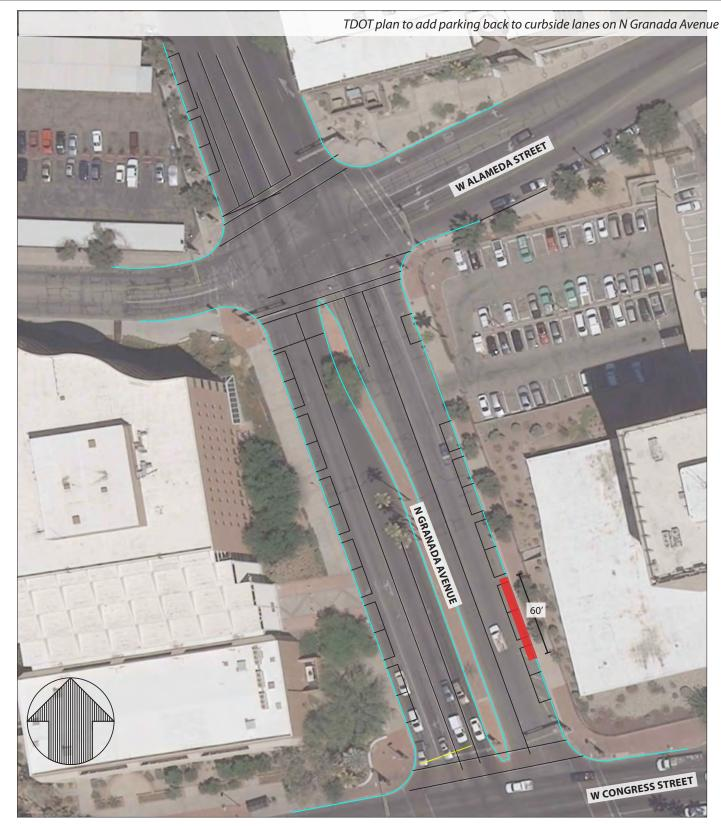






Designed: AW Drawn: EM Reviewed: AW

125 Mercado




Granada Parking at Alameda

Not for Construction 07-14-15

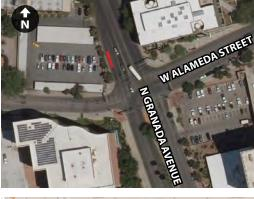
Page 2 of 2



Designed: AW Drawn: EM Reviewed: AW 210 A Granada Av & Congress St



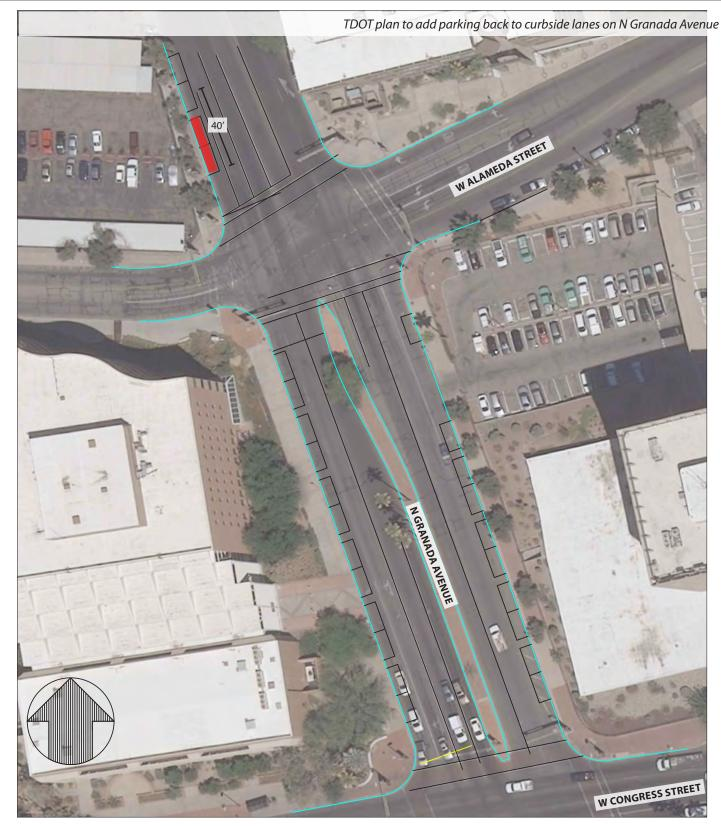
Location:	West side of N Granada Avenue, north of W Alameda Street
Coordinates:	-110.976773 °, 32.222695 °
Туре:	On-street
Size:	15 docks, 1 kiosk
Station:	Standard station with 90 degree docks
Owner:	City of Tucson
Power:	Solar
Orientation:	Bikes pull towards street, kiosk faces sidewalk
Notes:	See TDOT plan to add parking back to curbside lanes on N Granada Avenue - see next page.







Designed: AW Drawn: EM Reviewed: AW 210 B Granada Av & Alameda St



Granada Parking at Alameda

Not for Construction 07-14-15

Page 2 of 2

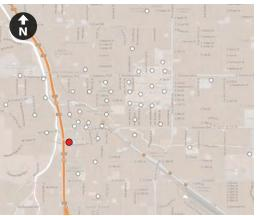


Designed: AW Drawn: EM Reviewed: AW 210 B Granada Av & Alameda St



Location:	W Granada Avenue median, southwest of W Cushing Street
Coordinates:	-110.97791 °, 32.21741 °
Туре:	Off-street
Size:	19 docks, 1 kiosk
Station:	Standard station with 90 degree docks
Owner:	City of Tucson
Power:	Solar
Orientation:	Bikes pull south, kiosk faces south
Notes:	Located in Barrio El Membrillo Historic District







Designed: AW Drawn: EM Reviewed: AW 211 Granada Av & Cushing St



Location: east side of S Avienda del Convento, north of W Cushing Street

Coordinates: -110.9846, 32.2187

Type: sidewalk

Size: 19 docks, 1 kiosk

Station: standard station with 90-degree docks

Owner: City of Tucson

Power: solar

Orientation: bikes pull towards sidewalk, kiosk faces into sidewalk

Notes:





Designed: AW Drawn: AW Reviewed: AW 219A Cushing Street Station



Location: north side of W Cushing Street, west of S Linda Avenue

Coordinates: -110.9837, 32.2175

Type: sidewalk

Size: 15 docks, 1 kiosk

Station: standard station with 90-degree docks

Owner: City of Tucson

Power: solar

Orientation: bikes pull towards sidewalk, kiosk faces into sidewalk

Notes:

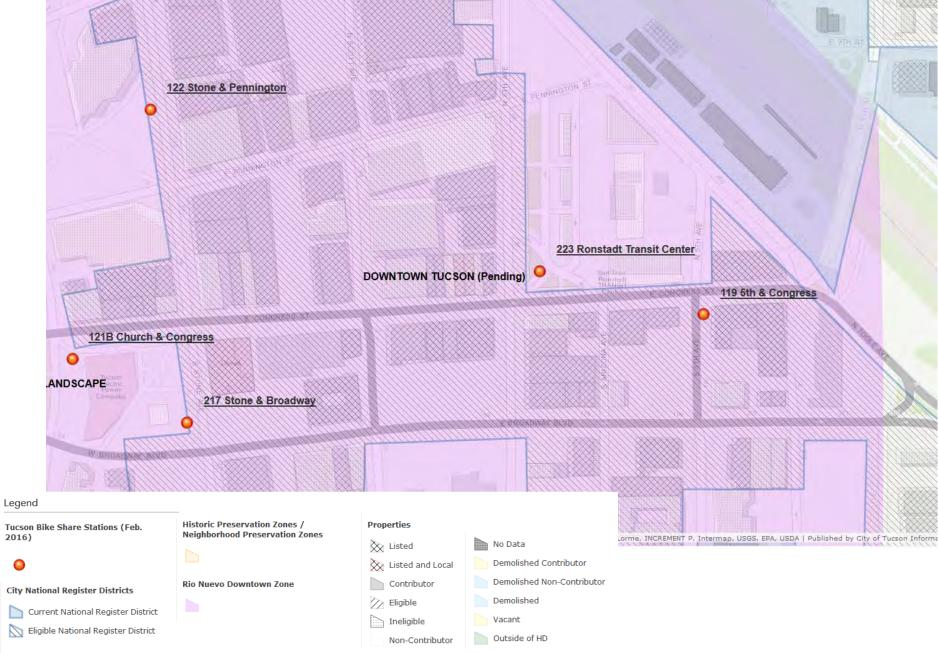


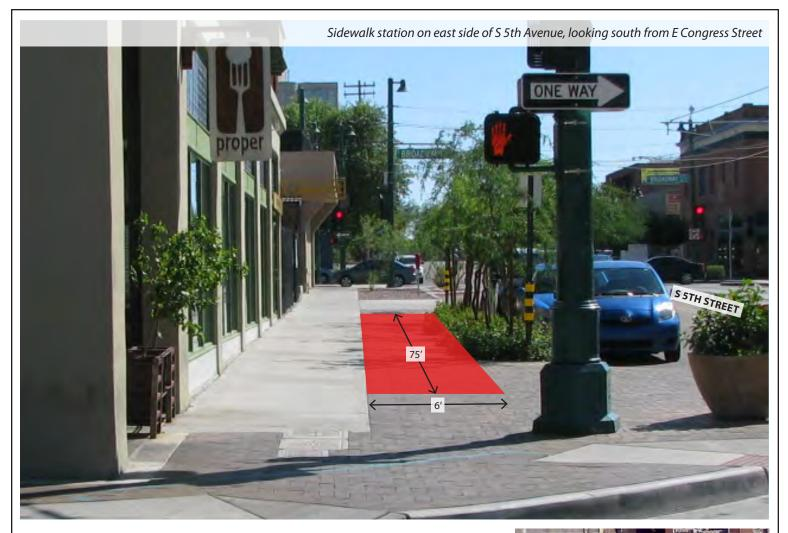


Designed: AW Drawn: AW Reviewed: AW

219B Cushing Street Station

Bike Share Site Plan – Site Locations Map Downtown Tucson Historic District (Pending) & No HD / Rio Nuevo Downtown District





East side of S 5th Avenue, south of E Congress Street
-110.96701 °, 32.22198 °
Sidewalk
30 docks, 1 kiosk
Standard station with 90 degree docks
City of Tucson
Solar
Bikes pull towards sidewalk, kiosk faces sidewalk
Located in Downtown Tucson Historic District (pending)

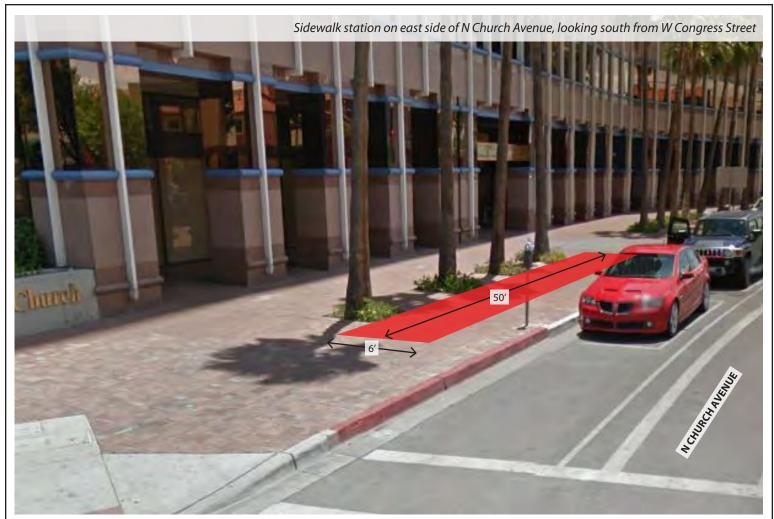






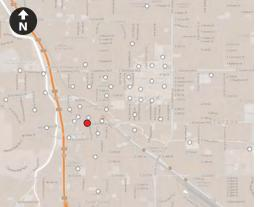
Designed: AW Drawn: EM Reviewed: AW

119 5th Av & Congress St



Location:	East side of N Church Avenue, south of W Congress Street
Coordinates:	-110.97229 °, 32.22166 °
Туре:	Sidewalk
Size:	19 docks, 1 kiosk
Station:	Standard station with 90 degree docks
Owner:	City of Tucson
Power:	Solar
Orientation:	Bikes pull towards street, kiosk faces street
Notes:	







Designed: AW Drawn: EM Reviewed: AW 121 B Church Av & Congress St



Location:	West side of N Stone Avenue, north of W PenningtOn-street
Coordinates:	-110.971588°, 32.223382°
Туре:	Sidewalk
Size:	27 docks, 1 kiosk
Station:	Standard station with 90 degree docks
Owner:	City of Tucson
Power:	Solar
Orientation:	Bikes pull towards plaza, kiosk faces plaza
Notes:	Bike racks to be relocated; located in Downtown Tucson Historic District (pending)







Designed: AW Drawn: EM Reviewed: AW 122 Pima County Main Library




Location:	West side of S Stone Avenue, north of W Broadway
Coordinates:	-110.971275 °, 32.221212 °
Туре:	Sidewalk
Size:	21 docks, 1 kiosk
Station:	Standard station with 90 degree docks
Owner:	City of Tucson
Power:	Solar
Orientation:	Bikes pull towards sidewalk, kiosk faces sidewalk
Notes:	







Designed: AW Drawn: EM Reviewed: AW 217 Stone Av & Broadway



Location: east side of N 6^{th} Avenue, north of E Congress Street

Coordinates: -110.9661, 32.2222

Type: off-street

Size: 16 docks, 1 kiosk

Station: standard station with 90-degree docks

Owner: City of Tucson

Power: solar

Orientation: bikes pull towards walkway, kiosk faces into walkway

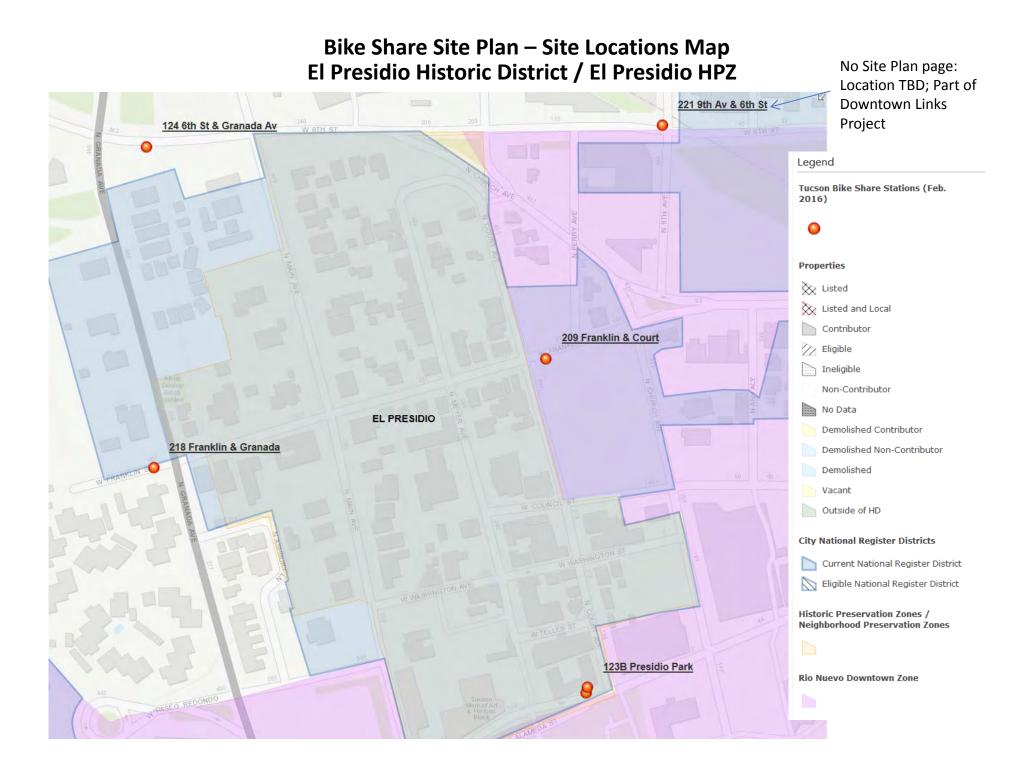
Notes: requires concrete pad prior to installation





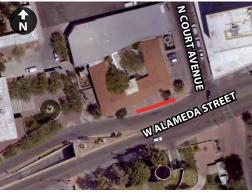
Designed: AW Drawn: AW Reviewed: AW

223 Ronstadt Transit Center





Location:	North side of W Alameda Street, west of N Court Avenue
Coordinates:	-110.974020 °, 32.223541°
Туре:	Sidewalk
Size:	13 docks, 1 kiosk
Station:	Standard station with 90 degree docks
Owner:	City of Tucson
Power:	Solar
Orientation:	Bikes pull towards sidewalk, kiosk faces sidewalk
Notes:	







Designed: AW Drawn: EM Reviewed: AW

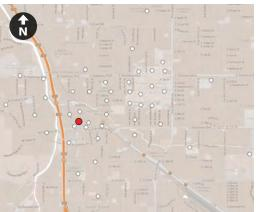
123 A Presidio Park Sidewalk station on north side of W Alameda Street against art museum, looking north from W Alameda Street



Location:	North side of W Alameda Street against art museum, west of N Court
	Avenue

Coordinates:	-110.973971 °, 32.223612°
Туре:	Sidewalk
Size:	11 docks, 1 kiosk
Station:	Standard station with 90 degree docks
Owner:	City of Tucson
Power:	Solar
Orientation:	Bikes pull towards sidewalk, kiosk faces sidewalk
Notes:	Bike racks to be relocated





Page 1 of 1



Designed: AW Drawn: EM Reviewed: AW

123 B Presidio Park



Location:	South side of W 6th Street, east of N Granada Avenue
Coordinates:	-110.977895°, 32.227487 °
Туре:	On-street
Size:	20 docks, 1 kiosk
Station:	Standard station with 90 degree docks
Owner:	City of Tucson
Power:	Solar
Orientation:	Bikes pull towards sidewalk, kiosk faces sidewalk
Notes:	








Designed: AW Drawn: EM Reviewed: AW

124 6th St & Granada Av




Location:	South side of W Franklin Street, east of N Court Avenue
Coordinates:	-110.97428 °, 32.226 °
Туре:	On-street
Size:	17 docks, 1 kiosk
Station:	Standard station with 90 degree docks
Owner:	City of Tucson
Power:	Solar
Orientation:	Bikes pull towards street, kiosk faces sidewalk
Parking:	Station replaces 2 metered parking spaces
Notes:	Located in El Presidio Historic District







Designed: AW Drawn: EM Reviewed: AW 209 Franklin St & Court Av



Location:	South side of W Franklin Street, west of N Granada Avenue
Coordinates:	-110.9776 °, 32.22522 °
Туре:	On-street
Size:	15 docks, 1 kiosk
Station:	Standard station with 90 degree docks
Owner:	City of Tucson
Power:	Solar
Orientation:	Bikes pull towards street, kiosk faces sidewalk
Parking:	2 hr parking 8am - 5pm Mon - Fri
Notes:	







Designed: AW Drawn: EM Reviewed: AW 218 Franklin St & Granada Av

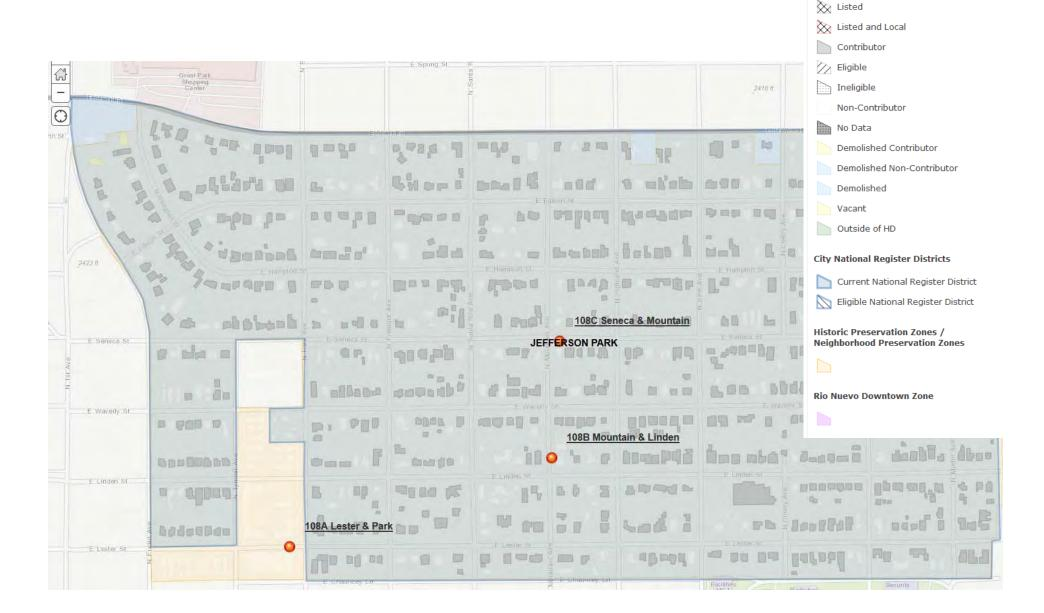
Bike Share Site Plan – Site Locations Map Jefferson Park Historic District

Legend

2016)

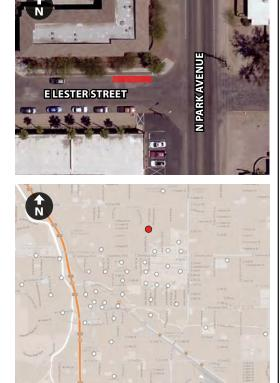
Properties

Tucson Bike Share Stations (Feb.






Location:	North side of E Lester Street, west of N Park Avenue
Coordinates:	- 110.95707 °, 32.24354 °
Туре:	On-street
Size:	15 docks, 1 kiosk
Station:	Standard station with 90 degree docks
Owner:	City of Tucson
Power:	Solar
Orientation:	Bikes pull towards street, kiosk faces sidewalk
Parking:	Unrestricted
Notes:	





Designed: AW Drawn: EM Reviewed: AW

108 A Lester St & Park Av



Location: east side of N Mountain Avenue, north of E Linden Street

Coordinates: -110.9521, 32.2448

Type: sidewalk

Size: 13 docks, 1 kiosk

Station: standard station with 90-degree docks

Owner: City of Tucson

Power: solar

Orientation: bikes pull towards sidewalk, kiosk faces sidewalk

Notes: Unused bus shelter to be removed prior to installation





Designed: AW Drawn: AW Reviewed: AW 108B Mountain Ave & Linden St



Location: south side of E Seneca Street, east of N Mountain Avenue

Coordinates: -110.9521, 32.2448

Type: on-street

Size: 15 docks, 1 kiosk

Station: standard station with 90-degree docks

Owner: City of Tucson

Power: solar

Orientation: bikes pull towards street, kiosk faces street

Parking: unrestricted

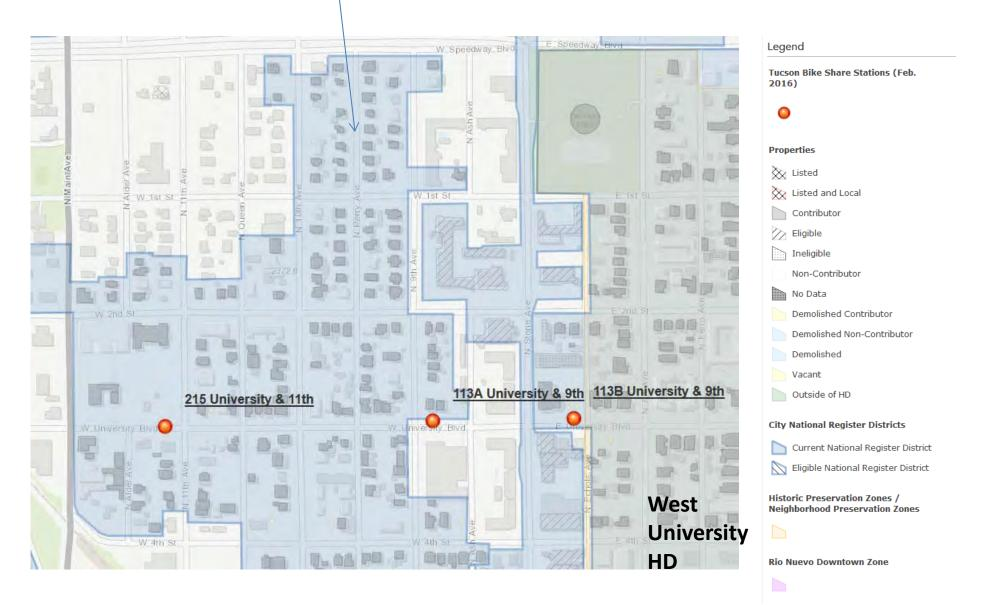
Notes:






Designed: AW Drawn: AW Reviewed: AW 108C Seneca St & Mountain Ave

Bike Share Site Plan – Site Locations Map John Spring Neighborhood Historic District & West University Historic District






Location:	N side of E University Boulevard, east of N 9th Avenue
Coordinates:	-110.973045 °, 32.231683 °
Туре:	On-street
Size:	16 docks, 1 kiosk
Station:	Standard station with 90 degree docks
Owner:	City of Tucson
Power:	Solar
Orientation:	Bikes pull towards street, kiosk faces street
Notes:	







Designed: AW Drawn: EM Reviewed: AW 113 A University Bl & 9thAv



Location:	N side of E University Boulevard, east of N Stone Avenue
Coordinates:	-110.97116°, 32.23157°
Туре:	On-street
Size:	15 docks, 1 kiosk
Station:	Standard station with 90 degree docks
Owner:	City of Tucson
Power:	Solar
Orientation:	Bikes pull towards street, kiosk faces sidewalk
Notes:	Located in West University Historic District







Designed: AW Drawn: EM Reviewed: AW 113 B University Bl & Stone Av



Location:	South side of W University Boulevard, west of N 11th Avenue
Coordinates:	-110.97619 °, 32.23161 °
Туре:	On-street
Size:	17 docks, 1 kiosk
Station:	Standard station with 90 degree docks
Owner:	City of Tucson
Power:	Solar
Orientation:	Bikes pull towards street, kiosk faces street
Parking:	Unrestricted
Notes:	Located in John Spring Neighborhood Historic District

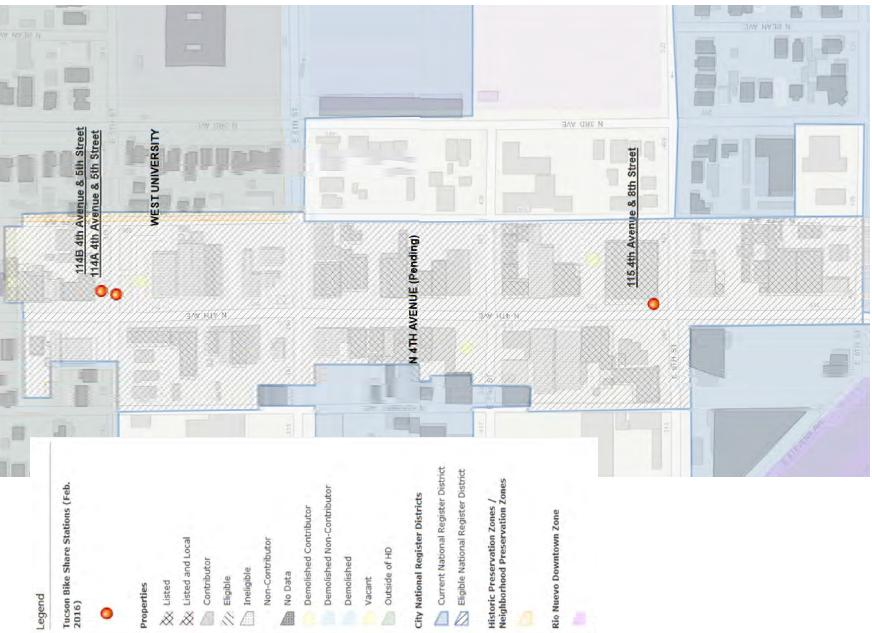






Designed: AW Drawn: EM Reviewed: AW 215 University Bv & 11th Av

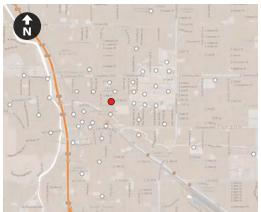
Bike Share Site Plan – Site Locations Map N. 4th Avenue Historic District (Pending)






Location:	South side of E 5th Street, east of N 4th Avenue
Coordinates:	-110.96545 °, 32.22902 °
Туре:	On-street
Size:	25 docks, 1 kiosk
Station:	Dual sided station with 90 degree docks
Owner:	City of Tucson
Power:	Solar
Orientation:	Bikes pull towards both sides of the station, kiosk faces sidewalk
Parking:	Metered back-in angled parking. 2 hour parking 9am -6pm Mon - Fri. One metered disabled parking space.
Notes:	Station to replace 3 metered parking spaces. Disabled parking space to be relocated to east side of property driveway. Located in N 4th Avenue (pending historic district)







Designed: AW Drawn: EM Reviewed: AW 114 A 5th St & 4th Av



Location: north side of E 5th Street, east of N 4th Avenue

Coordinates: -110.9657, 32.2286

Type: on-street

Size: 25 docks, 1 kiosk

Station: standard station with 90-degree docks

Owner: City of Tucson

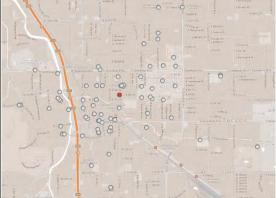
Power: solar

Orientation: bikes pull towards street, kiosk faces sidewalk

Parking: 30-minute freight loading zone

Notes:







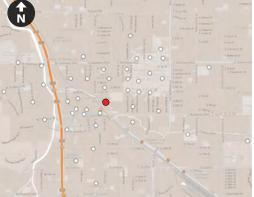
Date: 02/10/16 De Version: 001 Dr Re

Designed: AW Drawn: AW Reviewed: AW 114B 5th Street & 4th Avenue



Location:	East side of N 4th Avenue, north of E 8th Street
Coordinates:	-110.96555 °, 32.22522 °
Туре:	On-street
Size:	12 docks, 1 kiosk
Station:	Standard station with 90 degree docks
Owner:	City of Tucson
Power:	Solar
Orientation:	Bikes pull towards street, kiosk faces sidewalk
Parking:	N/A
Notes:	Located in N 4th Avenue (pending historic district)



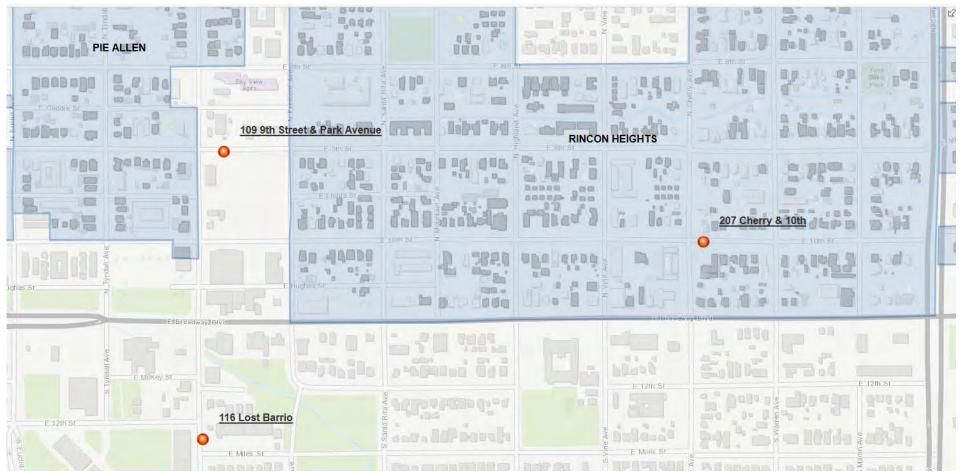




Designed: AW Drawn: EM Reviewed: AW

115 4th Av & 8th St

Bike Share Site Plan – Site Locations Map Rincon Heights Historic District



Legend

Tucson Bike Share Stations (Feb. 2016)

0

City National Register Districts

Current National Register District

Eligible National Register District

Historic Preservation Zones / Neighborhood Preservation Zones

Rio Nuevo Downtown Zone

n 7ono

Contributor

Eligible

Properties

Listed
Listed and Local

Ineligible

Non-Contributor

No Data
 Demolished Contributor
 Demolished Non-Contributor
 Demolished
 Vacant
 Outside of HD



Location:	South side of E 10th Street, east of N Cherry Avenue
Coordinates:	-110.9479 °, 32.22247 °
Туре:	On-street
Size:	19 docks, 1 kiosk
Station:	Standard station with 90 degree docks
Owner:	City of Tucson
Power:	Solar
Orientation:	Bikes pull towards street, kiosk faces street
Parking:	Unrestricted
Notes:	Located in Rincon Heights Historic District

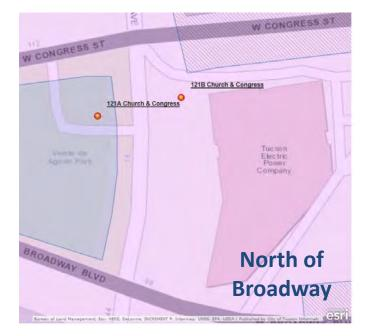






Designed: AW Drawn: EM Reviewed: AW 207 Cherry Av & 10th St

Bike Share Site Plan – Site Locations Map Tucson Community Center Historic Landscape & No HD / Rio Nuevo Downtown Zone



Legend

 Tucson Bike Share Stations (Feb.
 Properties

 2016)
 Listed

 Listed an
 Listed an

 City National Register Districts
 Contribut

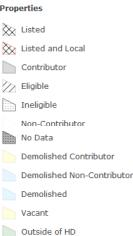
 Current National Register District
 Eligible

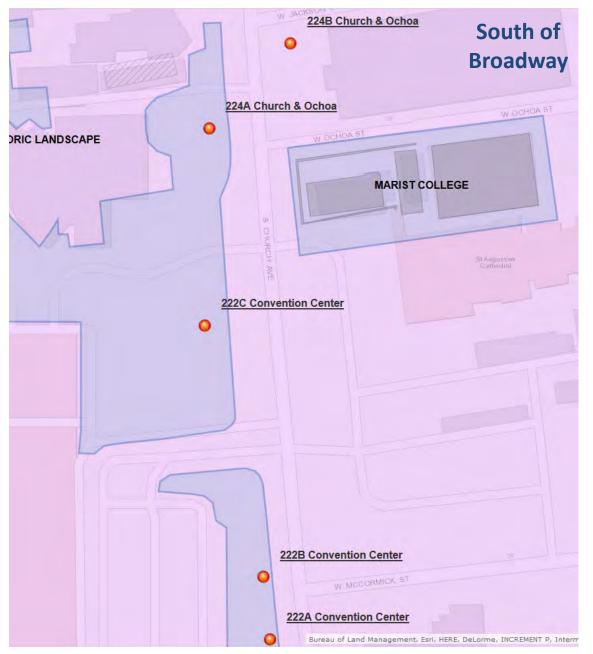
 Eligible National Register District
 Ineligible

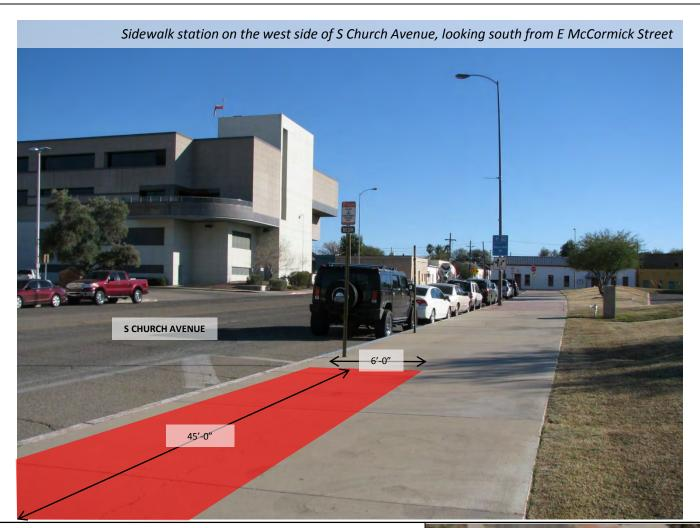
 Non-Cont
 Non-Cont

 Historic Preservation Zones / Neighborhood Preservation Zones
 Demolishe

 Rio Nuevo Downtown Zone
 Vacant







Location: west side of S Church Avenue, south of E McCormick Street

Coordinates: -110.9724, 32.2186

Type: sidewalk

Size: 17 docks, 1 kiosk

Station: standard station with 90-degree docks

Owner: City of Tucson

Power: solar


Orientation: bikes pull towards sidewalk, kiosk faces into sidewalk

Notes:





Date: 02/10/16 Designed: AW Version: 001 Drawn: AW Reviewed: AW 222A Convention Center



Location: west side of S Church Avenue, opposite E McCormick Street

Coordinates: -110.9729, 32.2188

Type: sidewalk

Size: 15 docks, 1 kiosk

Station: standard station with 90-degree docks

Owner: City of Tucson

Power: solar


Orientation: bikes pull towards sidewalk, kiosk faces into sidewalk

Notes:





Designed: AW Drawn: AW Reviewed: AW 222B Convention Center



Location: west side of S Church Avenue, north of Convention Center Drive

Coordinates: -110.9729, 32.2188

Type: sidewalk

Size: 19 docks, 1 kiosk

Station: standard station with 90-degree docks

Owner: City of Tucson

Power: solar


Orientation: bikes pull towards sidewalk, kiosk faces into sidewalk

Notes:





Date: 02/10/16 Designed: AW Version: 001 Drawn: AW Reviewed: AW 222C Convention Center



Location: west side of S Church Avenue, opposite W Ochoa Street

Coordinates: -110.9724, 32.2199

Type: sidewalk

Size: 19 docks, 1 kiosk

Station: dual-sided station with 90-degree docks

Owner: City of Tucson

Power: solar

Orientation: bikes pull both sides of station, kiosk faces right in photo

Notes:





Date: 02/10/16 Designed: AW Version: 001 Drawn: AW Reviewed: AW 224A Church Ave & Ochoa St



Location: east side of S Church Avenue, north of W Ochoa Street

Coordinates: -110.9724, 32.2199

Type: sidewalk

Size: 15 docks, 1 kiosk

Station: standard station with 90-degree docks

Owner: City of Tucson

Power: solar

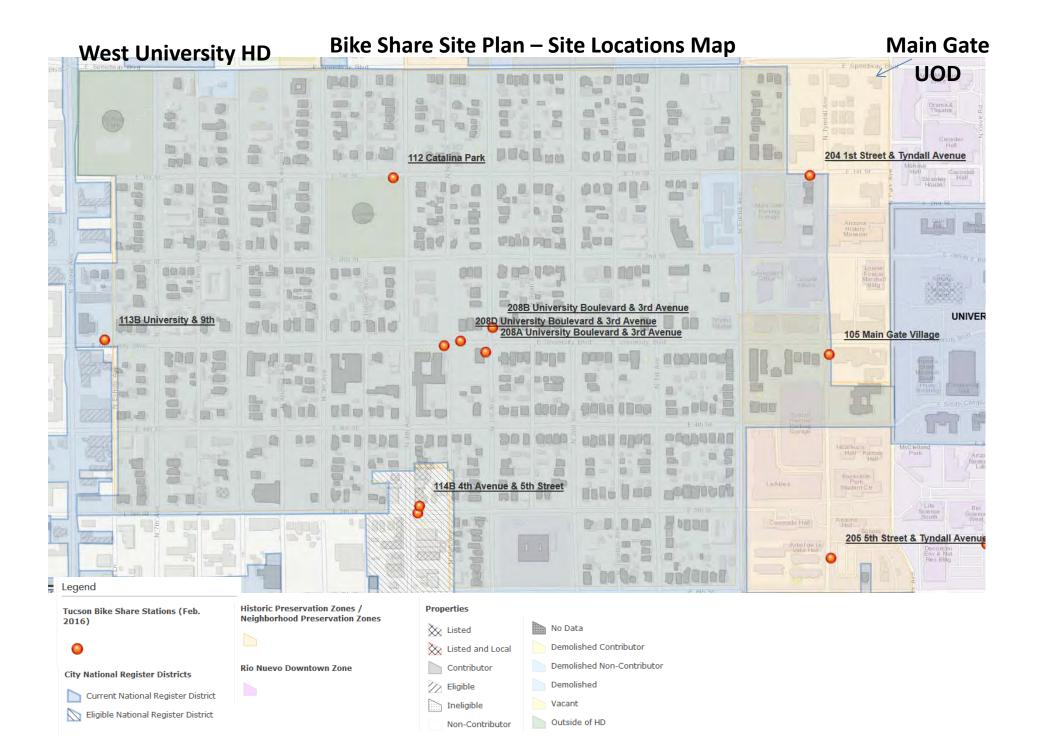
Orientation: bikes pull into sidewalk, kiosk faces into sidewalk


Notes:





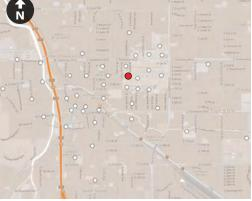
Date: 02/10/16 Designed: AW Version: 001 Drawn: AW Reviewed: AW 224B Church Ave & Ochoa St





Location:	East side of N Tyndall Avenue, south of E University Boulevard
Coordinates:	-110.95784°, 32.2315°
Туре:	Sidewalk
Size:	25 docks, 1 kiosk
Station:	Standard station with 90 degree docks
Owner:	University of Arizona
Power:	Solar
Orientation:	Bikes pull towards sidewalk, kiosk faces sidewalk
Notes:	Bike racks, benches, and planters will need to be relocated; located in West University Historic District







Designed: AW Drawn: EM Reviewed: AW

105 Main Gate Village



Location:	South side of E 1st Street, west of N 4th Avenue
Coordinates:	-110.96588 °, 32.2342 °
Туре:	Sidewalk
Size:	19 docks, 1 kiosk
Station:	Standard station with 90 degree docks
Owner:	City of Tucson
Power:	Solar
Orientation:	Bikes pull towards sidewalk, kiosk faces sidewalk
Notes:	Concrete pad required prior to installation; located in West University Historic District







Designed: AW Drawn: EM Reviewed: AW 112 Catalina Park




Location:	South side of E 1st Street, west of N Tyndall Avenue
Coordinates:	-110.95838 °, 32.23427 °
Туре:	Sidewalk
Size:	21 docks, 1 kiosk
Station:	Standard station with 90 degree docks
Owner:	City of Tucson
Power:	Solar
Orientation:	Bikes pull towards sidewalk, kiosk faces sidewalk
Notes:	Concrete pad required prior to installation; located in West University Historic District







Designed: AW Drawn: EM Reviewed: AW 204 1st St & Tyndall Av



Location:	East side of N Tyndall Avenue, north of E 6th Street
Coordinates:	-110.95784 °, 32.22831 °
Туре:	Sidewalk
Size:	17 docks, 1 kiosk
Station:	Standard station with 90 degree docks
Owner:	University of Arizona
Power:	Solar
Orientation:	Bikes pull towards sidewalk, kiosk faces sidewalk
Notes:	Concrete pad required prior to installation Bike racks to be relocated








Designed: AW Drawn: EM Reviewed: AW

205 Tyndall Av & 6th St



Location:	West side of N 3rd Avenue, south of E University Boulevard
Coordinates:	-110.9641 °, 32.23158 °
Туре:	On-street
Size:	19 docks, 1 kiosk
Station:	Standard station with 90 degree docks
Owner:	City of Tucson
Power:	Solar
Orientation:	Bikes pull towards street, kiosk faces sidewalk
Parking:	2 hr parking 8am - 5pm Mon - Fri
Notes:	Wheel stops to be removed. Station to replace 5 parking spaces








Designed: AW Drawn: EM Reviewed: AW

208 A 3rd Av & University Bl



Location: east side of N 3^{rd} Avenue, north of University Boulevard

Coordinates: -110.9644, 32.2315

Type: on-street

Size: 14 docks, 1 kiosk

Station: standard station with 90-degree docks

Owner: City of Tucson

Power: solar

Orientation: bikes pull towards street, kiosk faces sidewalk

Parking: unrestricted

Notes:





Date: 02/10/16 Designed: AW Version: 001 Drawn: AW Reviewed: AW

208B N 3rd Ave & E University Blvd



Location: south side of E University Boulevard, west of N 3^{rd} Avenue

Coordinates: -110.9644, 32.2315

Type: on-street

Size: 23 docks, 1 kiosk

Station: standard station with 90-degree docks

Owner: City of Tucson

Power: solar

Orientation: bikes pull towards street, kiosk faces sidewalk

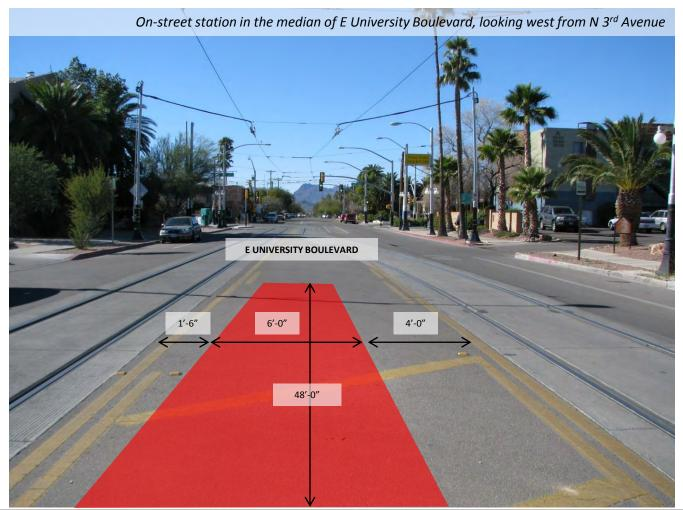
Parking: 2-hour, metered parking

Notes:





Designed: AW Drawn: AW Reviewed: AW 208C E University Blvd & N 3rd Ave



Location: median of E University Boulevard, west of N 3rd Avenue

Coordinates: -110.9644, 32.2315

Type: on-street

Size: 18 docks, 1 kiosk

Station: standard station with 90-degree docks

Owner: City of Tucson

Power: solar

Orientation: bikes pull towards right of picture, kiosk faces to right of picture

Notes: station is in the "shadow" of the streetcar stop; station would be installed with delineators



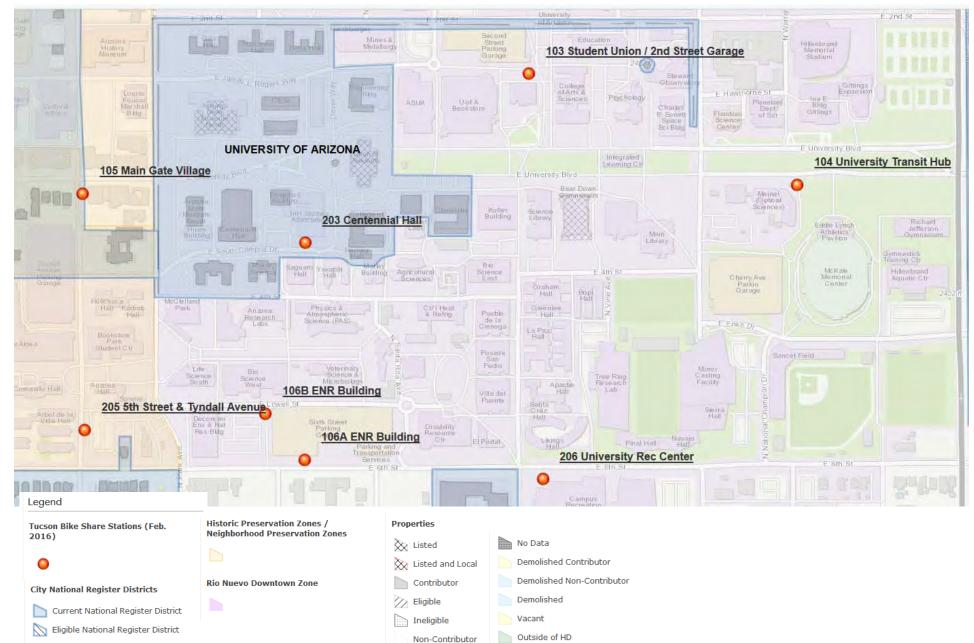



Date: 02/10/16 Designed: AW Drawn: AW Reviewed: AW

Version: 001

208D E University Blvd & N 3rd Ave

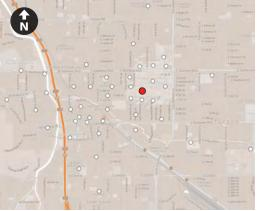
Bike Share Site Plan – Site Locations Map University of Arizona Historic Campus District





Location:	North side of E South Campus Drive, east of N Park Avenue
Coordinates:	-110.95426 °, 32.23076 °
Туре:	Sidewalk
Size:	17 docks, 1 kiosk
Station:	Standard station with 90 degree docks
Owner:	University of Arizona
Power:	Solar
Orientation:	Bikes pull towards sidewalk, kiosk faces sidewalk
Notes:	Concrete pad required prior to installation; bike racks to be relocated; located in University of Arizona Campus Historic District







Designed: AW Drawn: EM Reviewed: AW 203 Centennial Hall

BIKE SHARE SITE PLAN - STATION LOCATIONS, NON-HISTORIC AREAS								Page 1 of :
STATION	ZONE			ON STREET	ON SIDEWAL	CONCRET E PAD	UA	S. TUCSON
102 Park Avenue Garage		North University	1		Х		Х	
103 Student Union / 2nd Street Garage			1		Х		Х	
104 University Transit Hub			1		Х	Х	Х	
106A ENR Building			1		Х	Х	Х	
106B ENR Building			1		Х	Х	Х	
107A Mountain & Copper		Samos	1	Х				
109 9th Street & Park Avenue		Rincon Heights	1	Х				
111A Pima Community College			1		Х	Х		
113A University & 9th		Dunbar Spring	1	Х				
116 Lost Barrio		Barrio San Antonio	1	Х				
117 Rincon Vista Sports Complex		Arroyo Chico	1	Х				
118 Reid Park			1	Х				
124 6th St & Granada Av		El Presidio	1		Х			
127A Bonita & Commerce Park		Menlo Park	1	Х				
127B Bonita & Commerce Park		Menlo Park	1	Х				
127C Bonita & Commerce Park		Menlo Park	1	Х				
127D Bonita & Commerce Park		Menlo Park	1	Х				
128A St. Mary's Hospital			1		Х	Х		
128B St. Mary's Hospital		Menlo Park	1	Х				
130A South Tucson			1		Х			Х
130B South Tucson			1	Х				Х
201 Banner Medical Center		North University	1A		Х		Х	
202 Highland Garage		North University	1A		Х	Х	Х	
206 University Rec Center		Rincon Heights	1A		Х		Х	
212 The Loop at Speedway Blvd		Barrio Hollywood	1A		х	Х		
213 El Rio		El Rio Acres	1A		x	х		
214 Santa Rosa		Barrio Santa Rosa	1A	Х				
216 Campbell & Copper		Samos	1A	Х				
218 Franklin & Granada		El Presidio	1A	Х				
220 The Loop at St. Mary's Rd		Barrio Hollywood	1A	Х				
221 9th Av & 6th St		Dunbar Spring	1A					