QUIHUIS ARCHITECTURE COMPANY

Villegas Commercial Storage Development





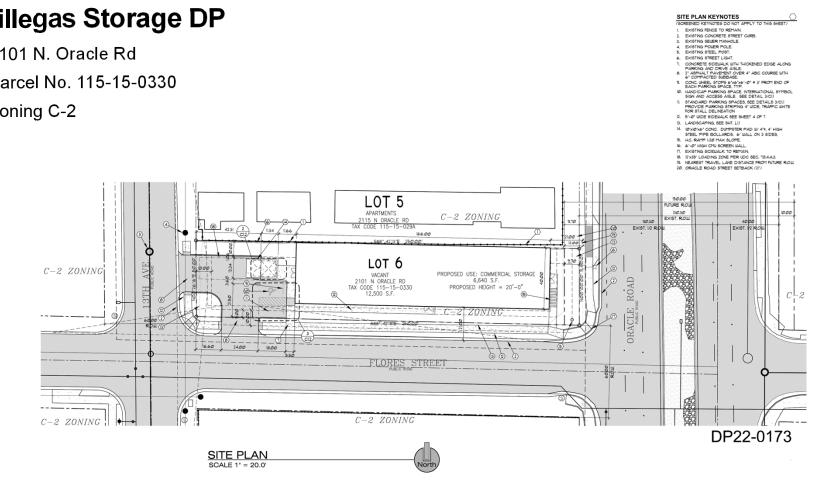
November 2023

Villegas Storage DP

2101 N. Oracle Rd

Parcel No. 115-15-0330

Zoning C-2





LANDSCAPE PLAN

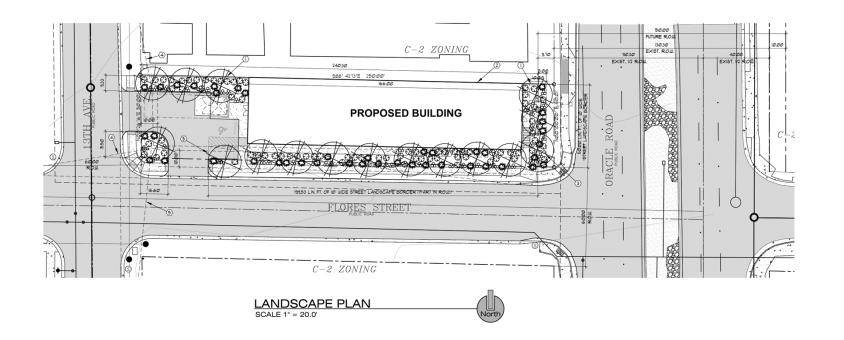


- D. INTERIOR BORDER (SEE CALC. A & B FOR ADDITIONAL COVERAGE)

 I. CANOPY TREES:

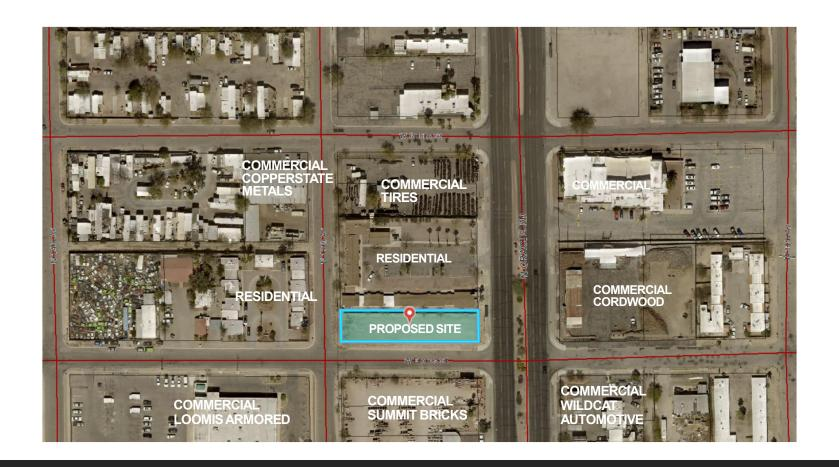
 REQUIRED: 240 LF/33 = 1.0 TREES

 PROVIDED: 40 TREES
 - 2. 50% GROUNDCOVER: REQUIRED: 240 LF x 10' x 50% = 12000 SF
 - 3. SHRUB / GROUND COVER CALCULATION:
 NAME COVERAGE EST. RAD. GTY. SUBTOTAL
 B.O. PARADISE 18:69 5F 25' 8 B10:4 FF
 GREEN CLOUD SAGE 18:69 5F 25' 22 431.86 SF
 LANTANA 10:1 5F 15' 8 56:36 SF
 10*TAL COVERAGE: 64:546 SF 645 SF



NEIGHBORHOOD CONTEXT





SITE PHOTOS

Oracle Road





Flores Street







13TH Avenue



