Attachment F



March 28, 2023

Dear Neighbor:

On behalf of the Arizona State Land Department (ASLD), The Planning Center invites you to attend a neighborhood meeting regarding a proposed amendment to the Rincon/Southeast Subregional Plan.

ASLD is in the initial stage of seeking entitlements for approximately 8,300-acres, shown in blue on the map, between Interstate 10 and Wilmot Road. This process begins with amending the Rincon/Southeast Subregional Plan (RSSP).

The RSSP, based on the 1992 Pima County Comprehensive Plan and adopted by the City of Tucson Mayor and Council in 1995, provides policy



guidance for future development in southeast Metropolitan Tucson. When it was written, the RSSP recognized the future employment potential between Interstate 10 and Interstate 19 due to the presence of two interstate highways, an airport, and rail infrastructure to spur international and domestic trade. The proposed RSSP amendment will update policies related to State Trust Land based on current natural and built conditions and allow ASLD to seek zoning that takes a comprehensive approach to drainage, wildlife connectivity, and land use planning, recognizing the RSSP's acknowledgement of the area's development potential. With approval of the proposed amendment, ASLD plans to submit a rezoning application for the subject land.

We are excited to present this plan amendment proposal to you. Meeting details are on the back of this letter. Representatives from ASLD's team will discuss the proposed RSSP changes, highlight the amendment and upcoming zoning entitlement processes, and answer any questions you may have.

See Reverse Side

- a 2 e. congress ste 600 tucson az 85701
- 0 520.623.6146
- f 520.622.1950
- w azplanningcenter.com

Please join us on:

Date: April 11, 2023 Time: 5:45 PM

Location: Online via Zoom Meeting (link below) https://us06web.zoom.us/j/9844761151

Meeting ID: 984 476 1151

You may also join the meeting by telephone. Please call: +1 (253) 205-0468

If you are interested in attending, please send an email to Adam Call (<u>acall@azplanningcenter.com</u>), and a live link will be emailed to you if you do not want to type the link above into your web browser.

Comments on this proposal may be submitted to the City of Tucson Planning and Development Services Department, P.O. Box 27210, Tucson, AZ 85726, Phone (520)791-5550. Additionally, comments may be made verbally or in writing at an upcoming Zoning Examiner public hearing to be announced.

If you cannot attend the meeting but still have questions, please contact me at (520)209-2628 or bunderwood@azplanningcenter.com.

Sincerely,

Brian Underwood

rian Underwood

Director of Planning, The Planning Center



DATE: 3/28/2023

City of Tucson
Planning & Development Services
Rezoning Section
201 North Stone Avenue
PO Box 27210
Tucson, AZ 85726-7210

SUBJECT: Neighborhood Mailing Certification

ACTIVITY NUMBER: TP-PRE-0323-00138

PROJECT LOCATION: Rita Road and I-10

This serves to place on record the fact that on $\frac{3/28/2023}{(date)}$, Adam Call (name)

mailed notice of the 4/11/2023 neighborhood meeting such that the notice was (date of meeting)

received at least ten (10) days prior to the date of the meeting.

ALTAMIRANO NICOLAS V & DEBORAH A CP/RS 9310 S WRENS ROOST CT TUCSON AZ 85756	AMIDO ARTEMSON ARGUELLES & JEAN BERNARDINO CP/RS 2339 POPPY HILLS DR CHULA VISTA CA 91915	ANCIC SARA J & ANDRE N CP/RS 9133 S CROWS NEST CT TUCSON AZ 85756	
ANDERSON DE ANN MARIE & NEIL MICHAEL CP/RS 7720 E BIG MEADOW DR TUCSON AZ 85756	ANDRIOPOULOS JOHN & MARIE CP/RS 7751 E BIG MEADOW DR TUCSON AZ 85756	ANZURES JUDE R & CRISTINA G JT/RS 7870 E BIG MEADOW DR TUCSON AZ 85756	
ARIZONA BOARD OF REGENTS 220 W 6TH STREET PO BOX 210300 TUCSON AZ 85721	AUDRAN ISABELLE M 7691 E BIG MEADOW DR TUCSON AZ 85756	BADOWSKI JESSICA & MICHAEL S CP/RS 7730 E BIG MEADOW DR TUCSON AZ 85756	
BAILEY RICHARD LEWIS & KIMBERLY T CP/RS 7430 E SYCAMORE PARK BLVD TUCSON AZ 85756	BAKER LAWRENCE BELDON JR & RADNICH- BAKER 9120 S CROWS NEST CT TUCSON AZ 85756	BANDS JAMES G & LARA J JT/RS 19805 W MULBERRY DR BUCKEYE AZ 85396	
BATTS FRED AND TRACEY D CP/RS 730 MARTY ROAD SCHULENBURG TX 78956	BESSETTE CHAD & LISA CP/RS 7456 E SYCAMORE PARK BLVD TUCSON AZ 85756	BOARDMAN TIMOTHY & ANNA CP/RS 7840 E JACK OAK RD TUCSON AZ 85756	
BOWDEN ERIN MONROE 7566 E AUTUMN LEAF DR TUCSON AZ 85756	BOWEN NATHAN A & JENNICER C CP/RS 7831 E JACK OAK RD TUCSON AZ 85756	BOWERS KEVIN N & MAY L CP/RS 7488 E SYCAMORE PARK BLVD TUCSON AZ 85756	
BRAY LESLIE A FAMILY TR 9231 S TREE HOUSE LN TUCSON AZ 85756 BROWN RICARDO & RHONDA 7612 E AUTUMN LEAF D TUCSON AZ 85756 TUCSON AZ 85756		BULINSKI MARK & ROXANNE 7869 E BIG MEADOW DR TUCSON AZ 85756	
CAMACHO LIZETTE A & JOAQUIN CP/RS 7741 E BIG MEADOW DR TUCSON AZ 85756	CARLOS EVA & ROJAS CP/RS 7580 E AUTUMN LEAF DR TUCSON AZ 85756	CARTER JOHN L & STACEY L CP/RS 9084 S OLD OAK CT TUCSON AZ 85756	
CEBALLOS FRANCISCO & ALMA CP/RS 9326 S WRENS ROOST CT TUCSON AZ 85756 CHAPMAN MARTHA H 7740 E BIG MEADOW DR TUCSON AZ 85756		CITY OF TUCSON PO BOX 27210 TUCSON AZ 85726	
COFFER MATTHEW	CORDISCO FLOYD R & DEBRA L CP/RS	CORRECTIONS CORPORATION OF AMERICA	

7602 S SUGARBERRY DR

TUCSON AZ 85747

1233 WEST LOOP S, SUITE 1500

HOUSTON, TX 77027

7560 E AUTUMN LEAF DR

TUCSON AZ 85756

COSENTINO COSIMO G & KARI A CP/RS		
9209 S TREE HOUSE LN		
TUCSON AZ 85756		

CRISWELL JAIME DAWN 7412 E SYCAMORE PARK BLVD TUCSON AZ 85756 CUNNINGHAM CHRISTOPHER K & ASHLEY
M CP/RS
1298 PATRIOT WAY
BEAVERCREEK OH 45434

DAVIS WENDY & GREGORY H CP/RS 7874 E BIG MEADOW DR TUCSON AZ 85756 DEBAKE MARK & DANIELLE CP/RS 7760 E BIG MEADOW DR TUCSON AZ 85756 DELGADILLO EDER & SILVA MELISSA M CP/RS 7780 E BIG MEADOW DR TUCSON AZ 85756

DENTON AMANDA 8980 S BEECHNUT LN TUCSON AZ 85756 DETTMER-DIAZ ANEVAY L & DIAZ JAVIER I

CP/RS

7390 E SYCAMORE PARK BLVD

TUCSON AZ 85756

CP/RS
9088 S OLD OAK CT
TUCSON AZ 85756

DIETZ ANGELA L & RUSSELL W CP/RS 7160 E BLOOMTREE LN TUCSON AZ 85756 DONOHUE ELEANOR 9132 S CROWS NEST CT TUCSON AZ 85756 DOYLE JULIE A & THOMAS J CP/RS 8930 S BEECHNUT LN TUCSON AZ 85756

DUVERGE LUIS R PEREZ & SANCHEZ
ELIZABETH
9301 S WRENS ROOST CT
TUCSON AZ 85756

EL PASO NATURAL GAS CO PO BOX 4372 HOUSTON TX 77210 ENRIQUEZ RAFAEL & NICOLE GUADALUPE

CP/RS

7721 E BIG MEADOW DR

TUCSON AZ 85756

FIMBRES PAUL J & LACEY ROBERTA M

CP/RS

9247 S TREE HOUSE LN

TUCSON AZ 85756

FRABIZIO SULLIVAN R & THERESA S CP/RS 7701 E BIG MEADOW DR TUCSON AZ 85756 FRIEDLANDER GLENN R & TERESA A CP/RS 7810 E BIG MEADOW DR TUCSON AZ 85756

GARIBAY GABRIEL 7464 E SYCAMORE PARK BLVD TUCSON AZ 85756 GARVIN SETH W & ANNA M CP/RS 9223 S TREE HOUSE LN TUCSON AZ 85756 GONZALEZ DELVIN 7436 E SYCAMORE PARK BLVD TUCSON AZ 85756

GONZALEZ KARLA E 9008 S BEECHNUT LN TUCSON AZ 85756 GRABE JAMES J & CHRISTINA B REVOC LIVING TR 8952 S BEECHNUT LN TUCSON AZ 85756

GROMER MARK A JR & KIRSTEN & SPEAR 9091 S OLD OAK CT TUCSON AZ 85756

HACKETT EDWARD LEE & MEEKER RACHEL
ELIZABETH
9318 S WRENS ROOST CT
TUCSON AZ 85756

HALLOWELL/JAMES LIVING TR 7850 E BIG MEADOW DR TUCSON AZ 85756 HAMON NICHOLAS E 7860 E TREETOP RD TUCSON AZ 85756

HARRIS GREGORY KEITH & KRISTI A CP/RS 9302 S WRENS ROOST CT TUCSON AZ 85756 HERZBERG RICHARD 7851 E NEW LEAF PL TUCSON AZ 85756 HURTADO JOSE J & LIZETTE L CP/RS 9108S S CROWS NEST CT TUCSON AZ 85756

JOHNSON BRIAN WILLIAM & SWEENEY EVELYN JOAN JT/RS 7847 E JACK OAK RD TUCSON AZ 85756	JONES JERRY S II & DOLORES A CP/RS 7864 E BIG MEADOW DR TUCSON AZ 85756	KERN MARK A & VALERIE Y CP/RS 9070 S OLD OAK CT TUCSON AZ 85756	
KETCHUM STEVEN A 7882 E NEW LEAF PL TUCSON AZ 85756	KNICKERBOCKER SPENCER 7400 E SYCAMORE PARK BLVD TUCSON AZ 85756	KNIGHT FAMILY TR 7163 E ALDERBERRY ST TUCSON AZ 85756	
LAN PEILIN 7480 E SYCAMORE PARK BLVD TUCSON AZ 85756	LASOTA JOSHUA M & KATHLEEN K CP/RS 4218 BERWICK DR WICHITA FALLS TX 76309	LAVRISA VICTOR S 7540 E AUTUMN LEAF DR TUCSON AZ 85756	
LEE JOYCE SIMLAI LIVING TR 9092 S OLD OAK CT TUCSON AZ 85756	LEWIS DANIEL S & JAN JT/RS 7883 E NEW LEAF PL TUCSON AZ 85756	LOPEZ-ORTEGA FRANCISCO 8944 S BEECHNUT LN TUCSON AZ 85756	
LORIMOR RONALD B & STEFFI CP/RS 7865 E TREETOP RD TUCSON AZ 85756	LUCAS RANDALL 7858 E NEW LEAF PL TUCSON 85756	MACIAS PHILIP ANTHONY & MELISSA 7770 E BIG MEADOW DR TUCSON AZ 85756	
MALINOWSKI MICHAEL DANIEL & KATHERINE GRACE CP/RS 7860 E BIG MEADOW DR TUCSON AZ 85756	MANDT CHARLES E 7838 E TREETOP RD TUCSON AZ 85756	MANRIQUEZ NICOLAS & MADRIGAL DE MANRIQUEZ 7731 E BIG MEADOW DR TUCSON AZ 85756	
MARINOS NATALIE M & BAUER MATTHEW J JT\RS 7620 E AUTUMN LEAF DR TUCSON AZ 85756	MARKUSSEN MICHAEL & HELEN CP/RS 7846 E TREETOP RD TUCSON AZ 85756	MC CARLEY KYLE & ALLISON 9255 S SUMMER BREEZE LN TUCSON AZ 85756	
MC CAULEY CARL B JR 7856 E JACK OAK RD TUCSON AZ 85756	MC INTOSH MICHAEL J & PETRI LADY F JT/RS 9239 S TREE HOUSE LN TUCSON AZ 85756	MC LOUGHRY BRENTON LEE 9305 S WRENS ROOST CT TUCSON AZ 85756	

MELLINGER CANDICE L & JEREMY M CP/RS 7392 E SYCAMORE PARK BLVD TUCSON AZ 85756 MENARD MICHAEL 9263 S SUMMER BREEZE LN TUCSON AZ 85756

MILLER FAMILY REVOC TR 9255 S TREE HOUSE LN TUCSON AZ 85756 MHC VOYAGER EXPANSION LLC 8701 S KOLB RD TUCSON AZ 85756

MIKALS JUSTINE HELENE 7849 E TREETOP RD TUCSON AZ 85756 MILLER JOHN & GAYLE CP/RS 7857 E TREETOP RD TUCSON AZ 85756

MITCHELL DEBORAH S CP/RS
7148 E BLOOMTREE LN
TUCSON AZ 85756

MOLIERI RACHEL M 7159 E CHERRYWOOD ST TUCSON AZ 85756 MONTOYA CHRIS W 7750 E BIG MEADOW DR TUCSON AZ 85756

MORGANELLI PETER & BECKY CP/RS 7442 E SYCAMORE PARK BLVD TUCSON AZ 85756 MORSE JEFFREY ALAN & PATRICIA J CP/RS
9270 S SWEET SPRING RD
TUCSON AZ 85756

NICHOLS JIMMIE D & LINDA M CP/RS 7867 E NEW LEAF PL TUCSON AZ 85756

NICOLAY DEREK & ALISA 8972 S BEECHNUT LN TUCSON AZ 85756 NORIEGA BRYAN J & NORIEGA CHRISTIE

ANN &

7843 E NEW LEAF PL

TUCSON AZ 85756

NORRIS NATHAN & BETHANY CP/RS 9309 S WRENS ROOST CT TUCSON AZ 85756

NOWACKI GLENN M 7596 E AUTUMN LEAF DR TUCSON AZ 85756 O NEAL ANTHONY LINO 7154 E BLOOMTREE LN TUCSON AZ 85756 OLSEN RICHARD MALVIN & DOROTHY
LOUISE CP/RS
7472 E SYCAMORE PARK BLVD
TUCSON AZ 85756

OMONIYI OLADIMEJI 7448 E SYCAMORE PARK BLVD TUCSON AZ 85756 ONGE JOSHUA A ST & COURTNEY W ST

CP/RS

9125 S CROWS NEST CT

TUCSON AZ 85756

OPENDOOR PROPERTY TR I 410 N SCOTTSDALE RD STE 1600 TEMPE AZ 85286

OSBORN JASON & CATHERINE CP\RS 7866 E NEW LEAF PL TUCSON AZ 85756

OSWALT IONA L 12330 E CALLE RIOBAMBA VAIL AZ 85641 PANZERO DENA 8986 S BEECHNUT LN TUCSON AZ 85756

PARKER GARY LEE JR 7833 E TREETOP RD TUCSON AZ 85756 PATTERSON ROSS & JOSEPHINE CP/RS 7710 E BIG MEADOW DR TUCSON AZ 85756 PECK FAMILY TR 9260 S SWEET SPRING RD TUCSON AZ 85756

PERRY REVOC FAMILY TR 8994 S BEECHNUT LN TUCSON AZ 85756 PERRY RUSSELL J & CINDY A MCNOWN

CP/RS

7532 E AUTUMN LEAF DR

TUCSON AZ 85756

PIMA COUNTY 130 W CONGRESS ST TUCSON AZ 85701

PROGRESS RESIDENTIAL BORROWER 2 LLC
PO BOX 4090
SCOTTSDALE AZ 85261

RACKAUSKAS SAUL TR 7604 E AUTUMN LEAF DR TUCSON AZ 85756 REED STEPHANIE & CHRISTOPHER CP/RS 7151 E ALDERBERRY ST TUCSON AZ 85756

RENCH JARED & BETHANN CP/RS 7574 E AUTUMN LEAF DR TUCSON AZ 85756 RIVERA JOSEPH A & VICTORIA M CP/RS 7863 E BIG MEADOW DR TUCSON AZ 85756 RJ AMERICAN HOMES 4 RENT ONE LLC 23975 PARK SORRENTO STE 300 CALABASAS CA 91302 ROBERSON KATHY I 7157 E ALDERBERRY ST TUCSON AZ 85756 ROBINSON DAVID L 7882 E NEW LEAF PL TUCSON AZ 85756 RODRIGUEZ FRANK J & BARRON EUNICE V

CP/RS

7588 E AUTUMN LEAF DR

TUCSON AZ 85756

ROJO OSCAR FULVIO HERNANDEZ &
HERNANDEZ
9080 S OLD OAK CT
TUCSON AZ 85756

ROMERO-ALDRETE MICHELLE & ALDRETE
7711 E BIG MEADOW DR
TUCSON AZ 85756

ROSE JOHN D III 9215 S TREE HOUSE LN TUCSON AZ 85756

RUANO GABRIEL 7424 E SYCAMORE PARK BLVD TUCSON AZ 85756 RUBIN JASON M & STEPHANIE L CP/RS 7848 E JACK OAK RD TUCSON AZ 85756 RUIZ DIEGO 7157 E BLOOMTREE LN TUCSON AZ 85756

RUIZ JULIO TR 9244 S BIG TREE LN TUCSON AZ 85756 SCHMIDT SCOTT ALLAN & LISA MARIA

CP/RS

7859 E NEW LEAF PL

TUCSON AZ 85756

SCHORZMAN ROBERT & TRICIA CP/RS 7494 E SYCAMORE PARK BLVD TUCSON AZ 85756

SFR INVESTMENTS V BORROWER 1 LLC PO BOX 4090 SCOTTSDALE AZ 85261 SIELA BRIAN THOMAS & MICHELLE RENEE CP/RS 9322 S WRENS ROOST CT TUCSON AZ 85756 SMITH MICHAEL RAY & COLEMAN DIANNA
D JT/RS
9306 S WRENS ROOST CT
TUCSON AZ 85756

SOLLIDAY ALIVIA J & TIRINO FLORENTINE CP/RS 7820 E BIG MEADOW DR TUCSON AZ 85756

SOUTH WILMOT LAND INVESTORS LLC 2200 E RIVER RD STE 115 TUCSON AZ 85718 STEPHENSON CHARLES M PSC 103 BOX 3076 APO AE 09603

SYCAMORE PARK COMMUNITY ASSN 9000 E PIMA CENTER PKWY STE 300 SCOTTSDALE AZ 85258 SYMON ALISTAIR 9014 S BEECHNUT LN TUCSON AZ 85756 TAMAYO MARIA 7875 E NEW LEAF PL TUCSON AZ 85756

TORRES JOVAN A & KIMBERLY A CP/RS 9280 S SWEET SPRING RD TUCSON AZ 85756 TRUE STEVEN GAYLORD & CANALES
VIRGINIA GUERRA
8946 S BEECHNUT LN
TUCSON AZ 85756

UNISOURCE ENERGY CORP PO BOX 711 MAIL STOP HQW802 TUCSON AZ 85702

UNITED STATES OF AMERICA 320 1ST ST NW RM 754 WASHINGTON DC 20534 VAIL DYLAN & RAYME CP/RS 7864 E JACK OAK RD TUCSON AZ 85756 VOYAGER RV RESORT LLC PO BOX 617847 CHICAGO IL 60661

VOYAGER RV RESORT LP 8701 S KOLB RD TUCSON AZ 85756 WEADOCK MATHEW & KRESTA CP/RS 7900 S DANFORTH AVE TUCSON AZ 85747 WEI ZHIPING & XIAOYAN CP/RS 7340 E KNOLLWOOD DR TUCSON AZ 85750 WHITE GERALD & YVONNE CP/RS 9064 S OLD OAK CT TUCSON AZ 85756 WHITE STEVEN E & DERREL A CP/RS 7840 E BIG MEADOW DR TUCSON AZ 85756 WILLIAMS KEVIN & LEANNE CP/RS 7854 E TREETOP RD TUCSON AZ 85756

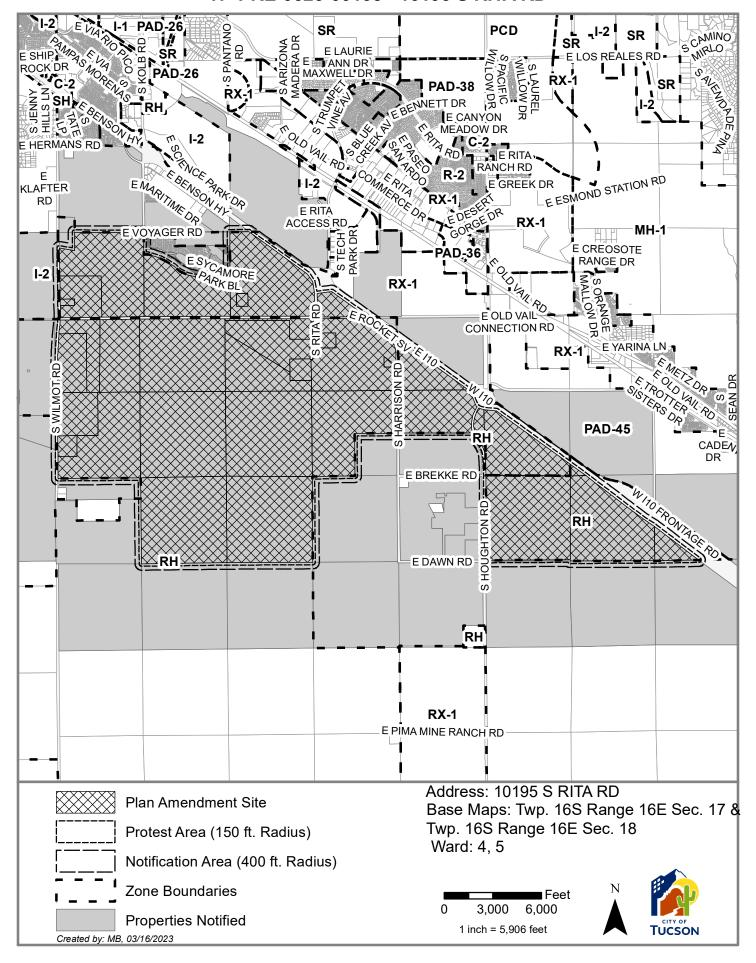
WILLIAMS WILLIE & SHIRLEY J JT/RS 7830 E BIG MEADOW DR TUCSON AZ 85756 WOOD AUDREY L & RONALD M CP/RS 9002 S BEECHNUT LN TUCSON AZ 85756 XAYVONGSACK DOUANGPANNHA JOHN 9314 S WRENS ROOST CT TUCSON AZ 85756

YSLAS ISAIAH & REBECCA CP/RS 7406 E SYCAMORE PARK BLVD TUCSON AZ 85756 ZAMORA JUAN J JR & MARY ANN CP/RS 8958 S BEECHNUT LN TUCSON AZ 85756 ZWICKL RANDALL & KELLIE CP/RS 7874 E NEW LEAF PL TUCSON AZ 85756

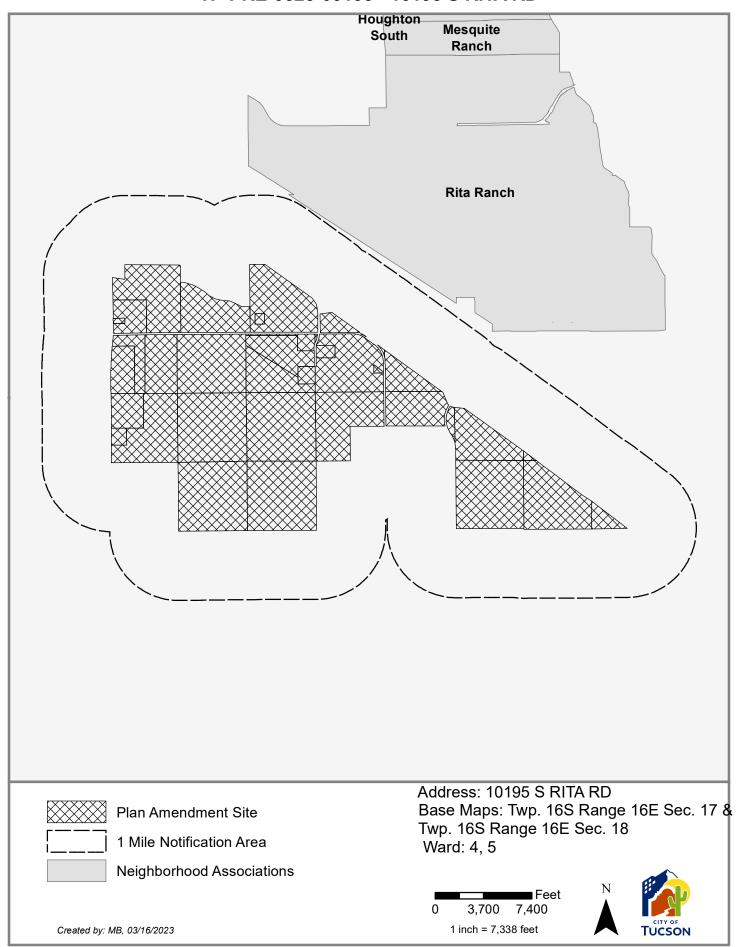
Regina Romero – Mayor 255 W. Alameda St Tucson, AZ 85701 Nikki Lee - Ward 4 8123 E. Poinciana Tucson, AZ 85730 Richard Fimbres - Ward 5 4300 S. Park Ave Tucson, AZ 85714

The Planning Center RE: SLD-03 2 E. Congress Street, Suite 600 Tucson, AZ 85701 Al Wiruth
President, Rita Ranch Neighborhood
Association
9982 E. Paseo San Bernardo
Tucson, AZ 85747

TP-PRE-0323-00138 - 10195 S RITA RD



TP-PRE-0323-00138 - 10195 S RITA RD





MEMORANDUM

Date:	4/13/2023	Job No:	SLD-03
То:	John Beall, City of Tucson Planning	g and Develo	opment Services Department
From:	Adam Call, The Planning Center		
Project:	RITA 10 Rincon/Southeast Subregi	onal Plan Ar	mendment Neighborhood Meeting

This memorandum summarizes the virtual neighborhood meeting held on Tuesday, April 11th, for the proposed Rincon/Southeast Subregional Plan (RSSP) amendment. The meeting was noticed properly using mailing labels provided by the City of Tucson Planning and Development Services Department, with notice letters sent to property owners within 400 feet of the RITA 10 boundary. No registered City of Tucson neighborhood associations are located within one mile of the RITA 10 boundary; therefore, no neighborhood association labels were provided. However, the Rita Ranch neighborhood association president was notified since the community is just over a mile away. Mayor Romero's office and the offices of Councilmembers Lee and Fimbres were also notified.

The meeting was hosted virtually via Zoom beginning at 5:45 PM. Brian Underwood, Linda Morales, Adam Call of The Planning Center, Karen Dada of the Arizona State Land Department, Keri Silvyn of Lazarus & Silvyn, and Regina Beem of Psomas represented the proposed project. Approximately 25 surrounding property owners and residents attended the meeting.

Brian Underwood introduced the project, presented the proposed land use changes to the RSSP, and summarized the development process for State Trust Land. He explained that the plan amendment was the first step in the entitlement process and that a future neighborhood meeting would be held to discuss rezoning the property. He also provided an overview of the plan amendment approval process. Karen Dada detailed the role of the Arizona State Land Department in preparing State Trust Land for future development to support the Trust's beneficiaries.

After the presentation, the meeting was opened to the audience for questions. The discussion focused on potential future uses on the property and compatibility with existing development. Neighbors also asked about the future Sonoran Corridor and the potential for a rail extension through the project. Brian explained that although the corridor runs through State Trust Land, ASLD does not control the design or layout of the transportation project and directed neighbors to the Arizona Department of Transportation for questions concerning the Sonoran Corridor.

^{0 520.623.6146}

f 520.622.1950

w azplanningcenter.com

SLD-03

Once the question and answer segment concluded, Brian invited those wishing to stay informed about the RITA 10 project to provide their email in the Zoom chat. Twenty emails were collected, and the meeting ended a little after 7:00 PM.



RITA 10

Rincon/Southeast Subregional Plan Amendment

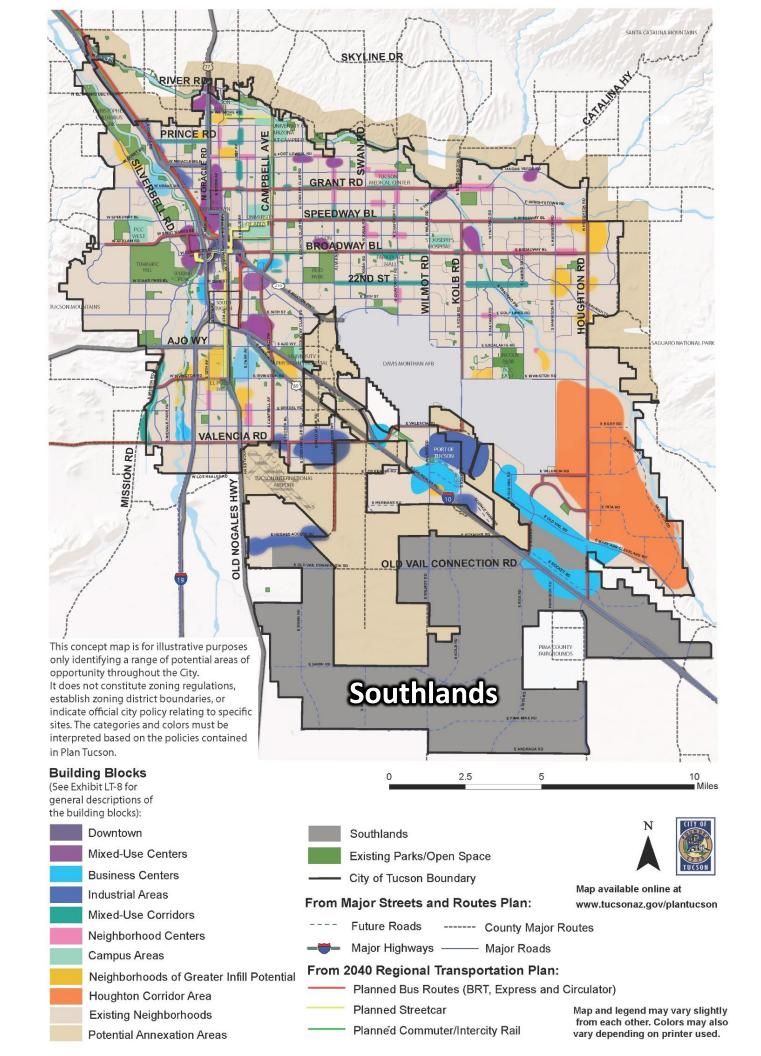
Neighborhood Meeting April 11, 2023





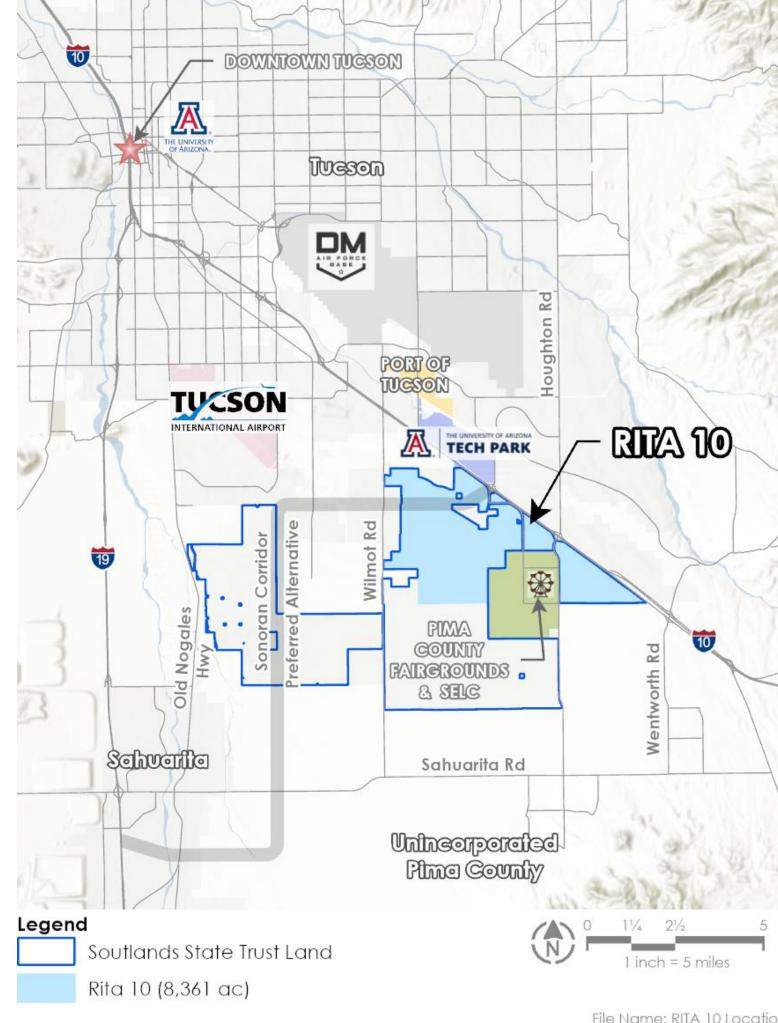






Plan Tucson Future Growth Scenario Map

"Southlands is a long-term growth area, formed predominantly by large tracts of undeveloped land located at the southeastern and southern perimeters of the city. A large portion of this area is administered by the State Land Department. Prior to releasing these lands for development, the State will initiate planning efforts to promote orderly phased development that reflects sustainable and innovative community design."



File Name: RITA 10 Location Source: Pima County GIS, 2022

RITA 10 Property

- Approx. 8,300 acres of State Trust Land between I-10 and Wilmot Road
- The Arizona State Land Department (ASLD) manages State Trust Land for the benefit of 13 Trust Beneficiaries, including:
 - K-12 public schools
 - Public universities U of A, NAU, & ASU
 - Arizona School for the Deaf and Blind
 - Arizona State Hospital
- ASLD supports these beneficiaries through the planning, sale, and lease of State Trust Land
- Planning begins with amending the Rincon/Southeast Subregional Plan

Goals for the Southlands

1. Economic Development –

- Create contiguous tracts of marketable land
- Capitalize on development interest for major employment
- Provide opportunities for housing and commercial services to support sustainable growth and development

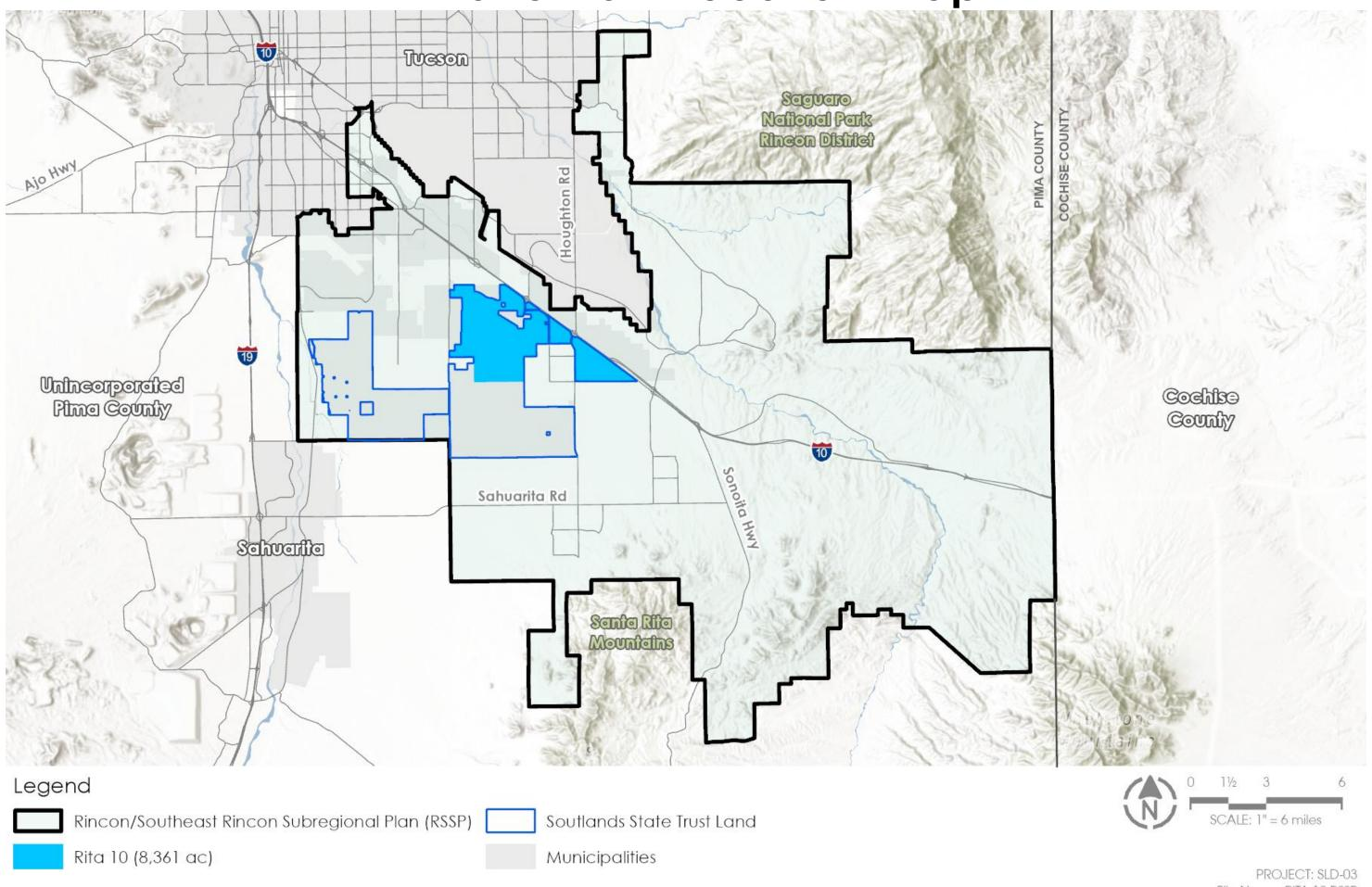
2. Flood Control –

- Consolidate broad, shallow floodplains into manageable corridors
- Reduce future infrastructure costs and flooding

3. Habitat & Wildlife -

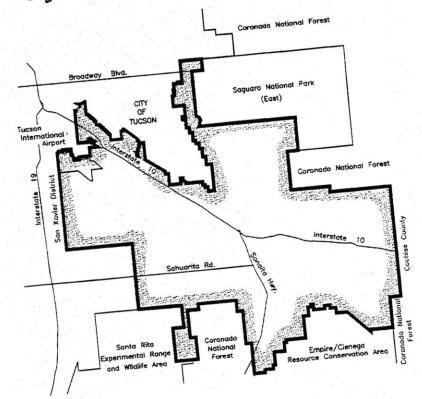
- Utilize enhanced flow corridors to create a healthy network of native vegetation
- Promote wildlife movement through RITA 10 and the rest of the Southlands to surrounding major washes and mountain ranges

Amendment Location Map



PROJECT: SLD-03 File Name: RITA 10 RSSP DATE: 4/11/2023

RINCON/SOUTHEAST SUBREGIONAL PLAN



Mayor and Council December 11, 1995 Resolution No. 17110

Planned Area Developments were originally adopted as "Specific Plans" pursuant to the Tucson Zoning Code and, subsequently, the Tucson Land Use Code. The terms "Specific Plan (SP)" and "Specific Planned (SP) Districts" were subsequently, the Tucson Lana Use Coae. The terms "Specific Plan (Sr)" and "Specific Planned (Sr) Districts" were changed to "Planned Area Development (PAD)" and "Planned Area Development (PAD) Districts" by Ordinance changed to "France Area Development (FAD)" and "France Area Development (FAD) Districts" by Ordinance 9374 which was adopted by Mayor and Council on April 10, 2000. This change in title does not affect the substantive provisions for the districts as adopted.

Revision: June 7, 2005 - Maps and text were revised as a result of the adoption of the Houghton Area Master Plan, which superceded areas of this plan. Resolution #20101



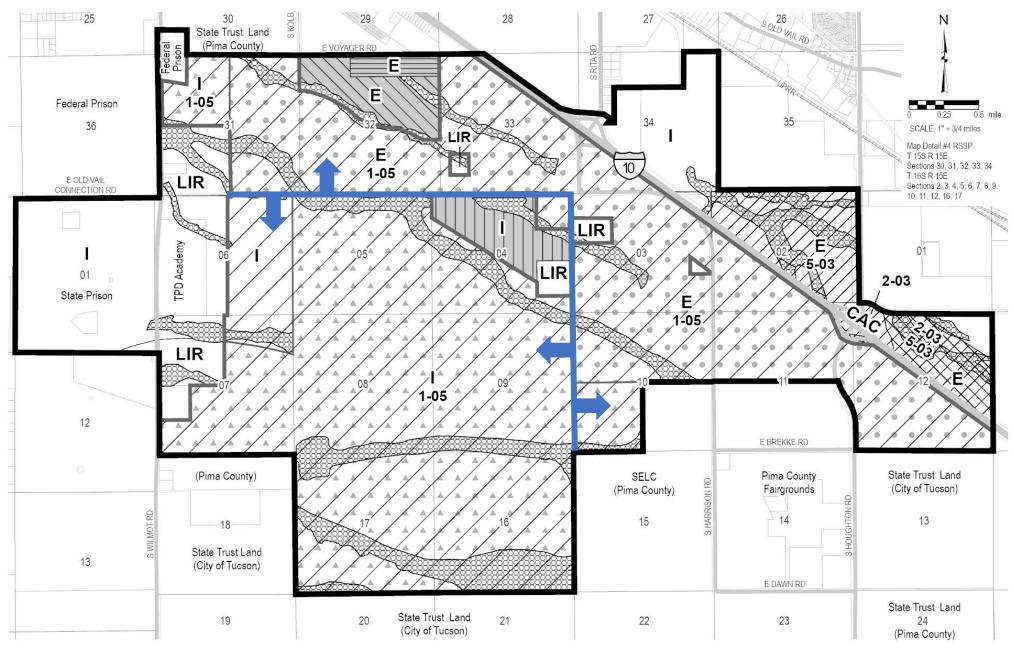
Rincon/Southeast Subregional Plan

- Created as part of Pima County's Comprehensive Plan
- Adopted by the City of Tucson Mayor and Council in 1995 as part of the City's General Plan
- Establishes future land use and development direction for areas annexed into the City
- Consists of four elements
 - 1. Land Use Maps
 - Intensity Legend
 - **Subregional Policies**
 - 4. Special Area Policies
- Last amended in 2005

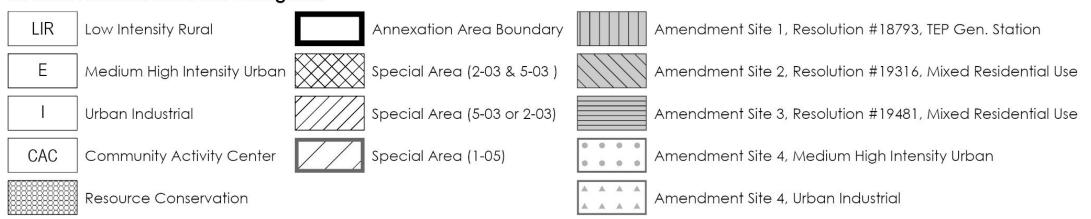
Proposed Amendments to the Rincon/Southeast Subregional Plan

- Change land use designations for State Trust Land in two map details (#4 & #8)
- Apply a new Special Area to all State Trust Land in RITA 10 to:
 - Modify land use and zoning districts allowed in Medium/High Intensity Urban (E) and Urban Industrial (I)
 designations
 - Allow consolidation of broad, undefined, and shallow floodplain areas through the Planned Area Development (PAD) or Planned Community Development (PCD) rezoning process

Amended Map Detail #4 - RSSP Harrison/I-10



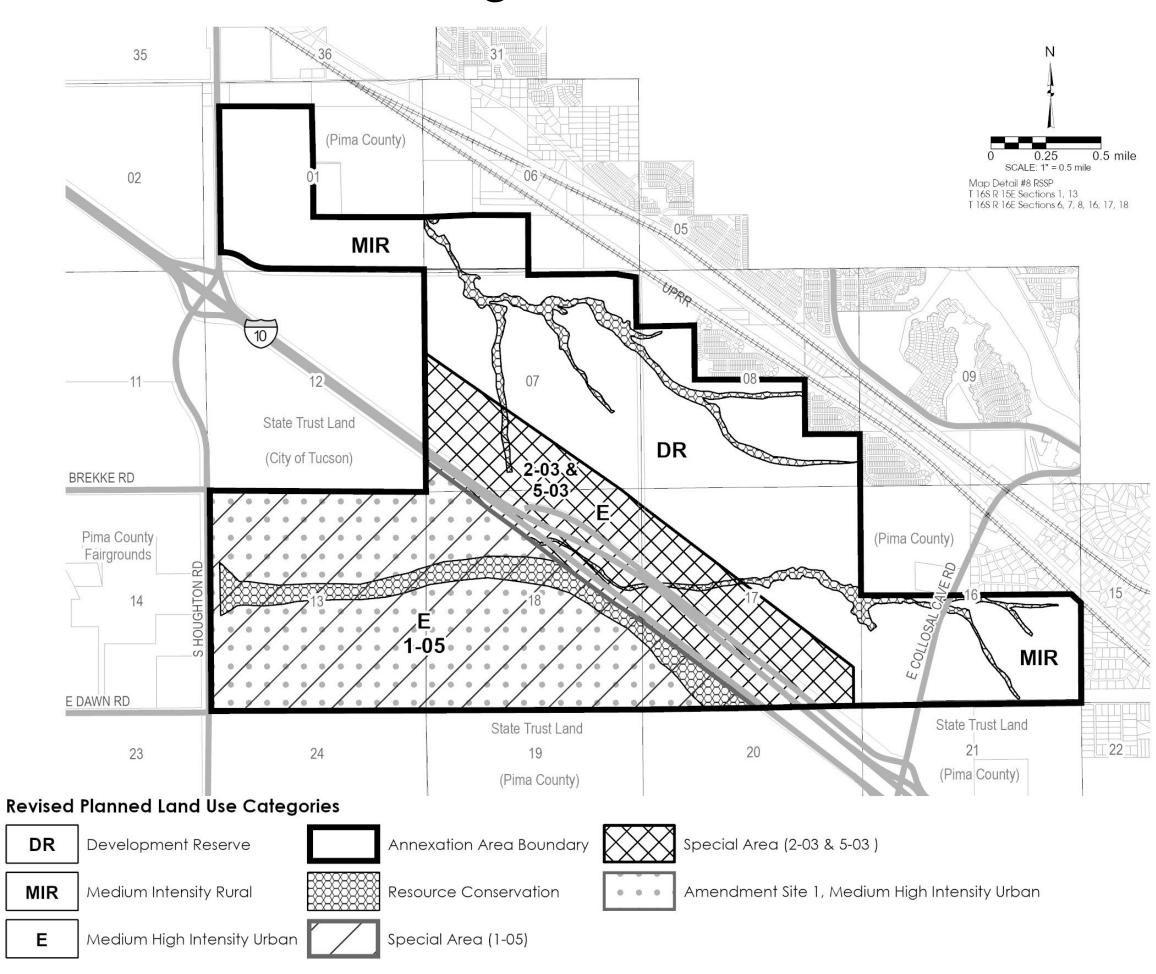
Revised Planned Land Use Categories



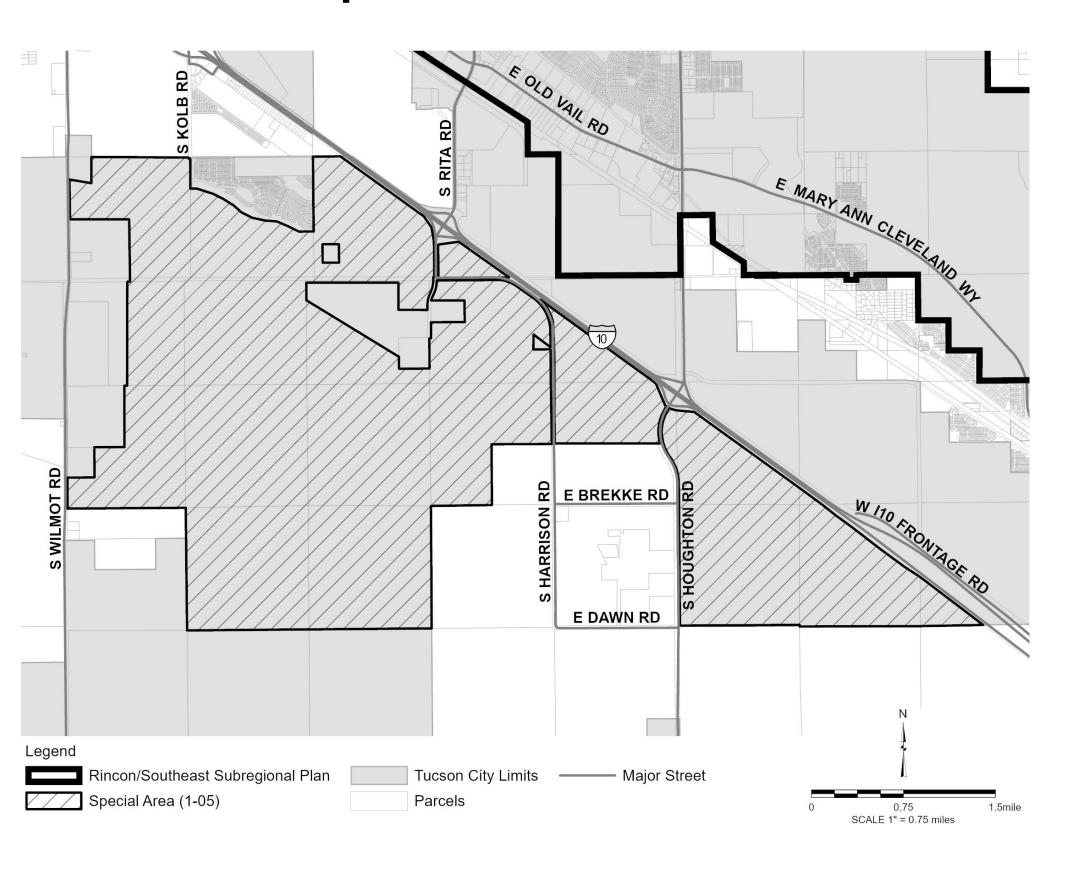
- Designates State Trust
 Land north and east of the
 Rita Road and Old Vail
 Connection Road
 alignments (blue line) as
 Medium/High Intensity
 Urban (E)
- Designates State Trust
 Land south and west of the
 Rita Road and Old Vail
 Connection Road
 alignments (blue line) as
 Urban Industrial (I)
- Realigns Resource
 Conservation areas to
 follow areas with greatest
 flow

Amended Map Detail #8 - RSSP Houghton Road/Dawn Drive

- Designates State Trust
 Land west of Interstate
 10 as Medium/High
 Intensity Urban (E)
- Realigns Resource
 Conservation areas to
 follow areas with
 greatest flow



Special Area 1-05 RITA 10 - State Trust Land



- Applies Special Area Policies to all State Trust Land within the RITA 10 boundary
- Adds the C-3, I-1, and I-2 zoning districts as allowable zones in the Medium/High Intensity Urban (E) Land Use category
- Specifies that all zoning districts allowed within Medium/High Intensity Urban (E) are also allowed in the Urban Industrial (I) category
- Allows modifications to floodplain limits and Resource Conservation areas via PAD or PCD rezoning

RITA 10 Development Process

Plan Amendment

- High-level goals and policies guiding land use
- Creates the framework to change the property's zoning

PAD Rezoning

- Specifies land-use regulations applicable to future development
- Preliminary planning for roadways, drainage, and other infrastructure
- Identifies additional planning efforts necessary for development
- Entitlements allow ASLD to market land to potential users

Land Sale

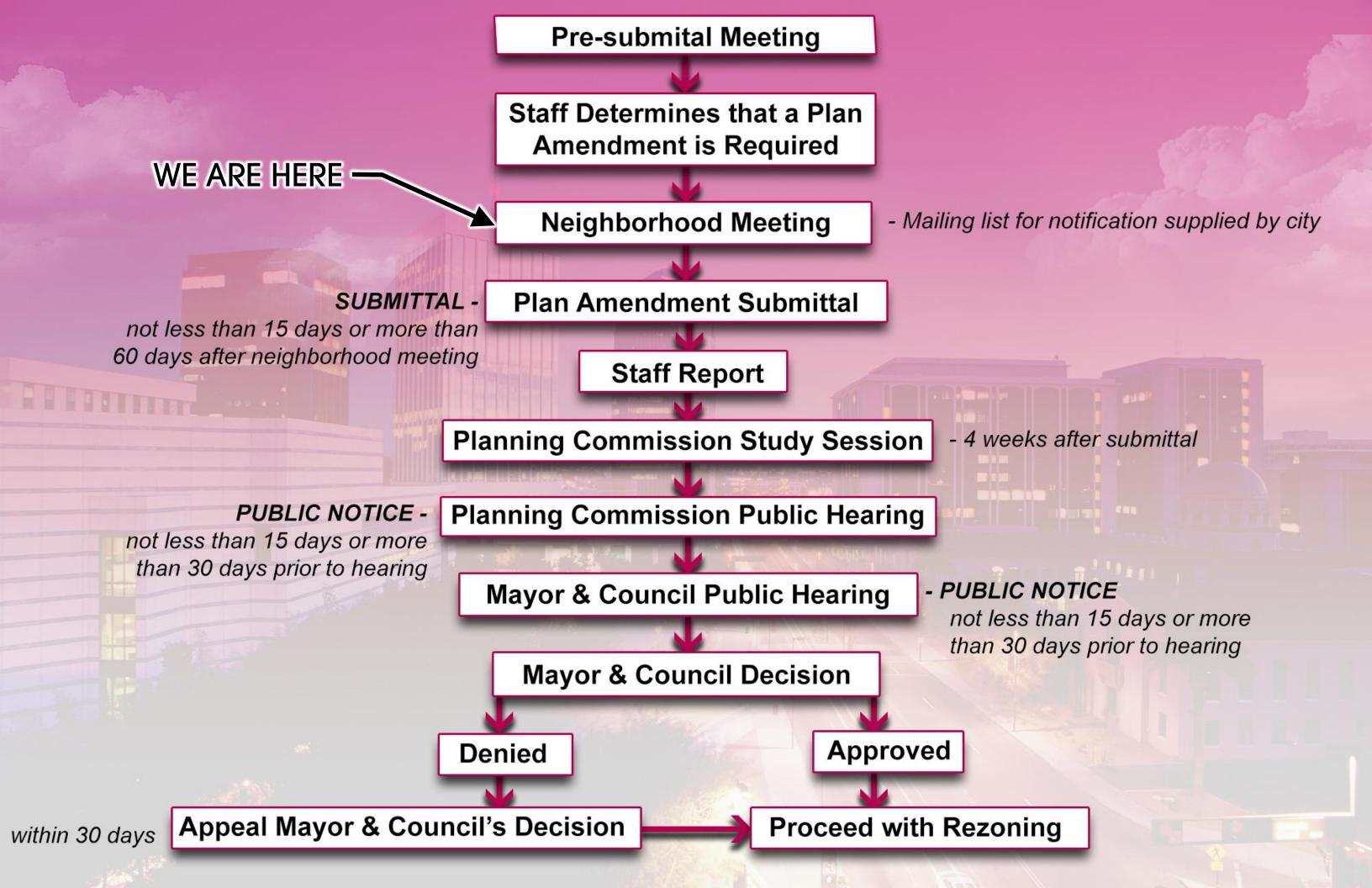
 State Trust Land is packaged as development units and sold at auction to employers seeking to develop the properties

Secondary Planning

 Purchasers conduct secondary planning efforts identified in the PAD to prepare their properties for permitting and construction

Development

- Purchasers obtain necessary permits and begin construction
- ASLD maintains a supervisory role until all development in RITA 10 is complete



QUESTIONS???

Neighborhood Meeting April 11, 2023












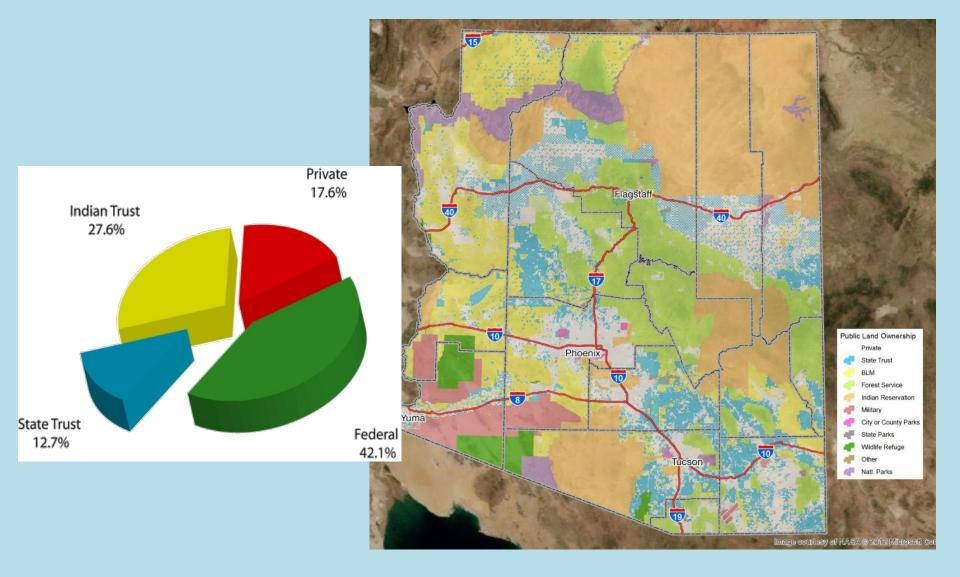
What is State Trust Land?

State Trust land is:

10.8 million acres of land that was granted to Arizona by the federal government to be placed into trust as an asset to fund critical public service beneficiaries in Arizona, the largest of which is K-12 public education



Arizona's State Trust Land



State Trust land is <u>not</u> public land or permanently designated open space!

Because these lands are held in trust, they differ greatly from public lands such as state parks, US Forest Service land and are more akin to private land.



Significant Trust Land Rules:

- All Arizona State Land is held in trust
- Trust lands can't be sold for less than fair market value as determined by appraisal
- Land sales or leases in excess of ten years require a public auction
- Every dollar earned goes to the Trust



What about the money?

- Every dollar earned goes into the Trust
 - ASLD is a General Fund agency
- ASLD partners with local governments for land planning and entitlements.



Every Acre has a Beneficiary

State Trust land is held in trust and managed by the Arizona State Land Department for the sole purpose of generating revenues for Arizona's K-12 public schools...



Image Source: Raising Arizona Kids.com



Image Source: azed.gov

...and 12 other institutional beneficiaries.




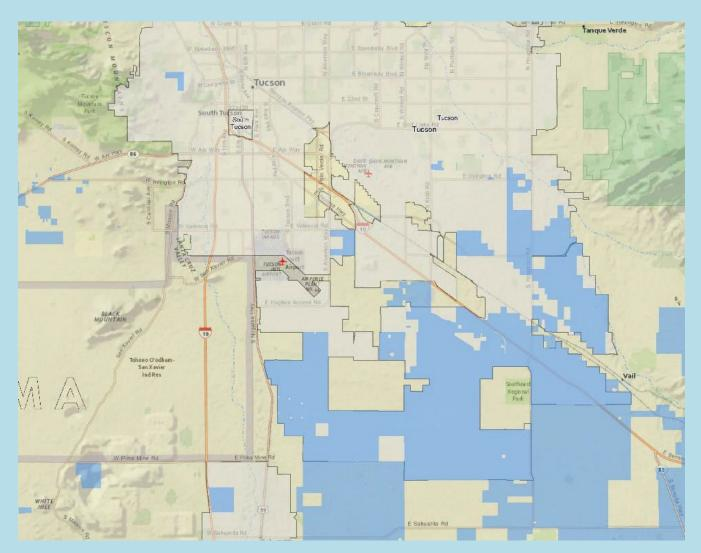












State Trust Land around Greater Tucson

Conclusions:

- State Trust land is not public land and should be thought of in the same way as private land
 - Every dollar ASLD earns goes to our beneficiaries
 - ASLD partners with local government for land use and infrastructure planning
 - ASLD sales and leasing activity in Rio Vista Village:
 - ✓ Sale to the City of Phoenix in 1998
 - √ Two currently-active mineral materials leases
 - √ No current purchase applications
- Completion of the City of Phoenix's Anthem West water and wastewater infrastructure extension in 2021-22 may stimulate development interest on State Trust land in the Rio Vista Village

